IN THE UNITED STATES BANKRUPTCY COURT FOR THE EASTERN DISTRICT OF MISSOURI EASTERN DIVISION

In re:

Case No. 12-51502 (Jointly Administered) Chapter 11

PATRIOT COAL CORPORATION, et al.,

Debtors.

STRATA MINE SERVICES, LLC'S NOTICE OF PERFECTION OF MECHANICS' AND MATERIALMENS' LIENS

NOTICE IS HEREBY GIVEN that before the date of filing of the Petitions in these jointly-administered cases, Strata Mine Services, LLC, a subsidiary of Strata Worldwide, LLC ("<u>Claimant</u>"), furnished work and materials to Patriot Coal Corporation, Kanawha Eagle Coal, LLC, Panther, LLC and/or other affiliates or subsidiaries of Patriot Coal Corporation (the "<u>Debtors</u>") for use in, *inter alia*, the erection, construction and/or improvement of real property and related facilities known as "Panther LLC Speed Mine, Mine No. 2/Panther Preparation Plant, Dry Branch, Cabin Creek Magisterial District, Kanawha County and Sherman Magisterial District, Boone County, West Virginia" and more particularly described in Exhibit 1, attached hereto (the "<u>Property</u>"), for which Claimant has not been paid totaling \$51,279.67, exclusive of finance and other charges (the "<u>Debt</u>").

NOTICE IS FURTHER GIVEN that, to secure payment of the Debt, Claimant asserts mechanics' and materialmens' liens (the "<u>Liens</u>") against the Debtors' interest in the Property, including lots and tracts of land and upon the buildings, structure, and improvements thereon and proceeds, products, offspring, rents, and profits of such Property, pursuant to W. Va. Code § 38-2-1, *et seq.* (the "<u>West Virginia Mechanics' Lien Law</u>").

Case 12-51502 Doc 2097 Filed 02/07/13 Entered 02/07/13 10:48:56 Main Document Pg22off67

NOTICE IS FURTHER GIVEN that Claimant recorded a Notice of Mechanics' Lien in the county or counties in which the work was performed within one hundred days of the service dates pursuant to the West Virginia Mechanics' Lien Law.

NOTICE IS FURTHER GIVEN of the perfection of the Liens in the Property, including lots and tracts of land and upon the buildings, structure, and improvements thereon and proceeds, products, offspring, rents, and profits of such Property. A true and correct copy of the Claimant's recorded Notice(s) of Mechanics Lien and claim are attached hereto as Exhibit "1."

NOTICE IS FURTHER GIVEN that Claimant has a right to assert the Liens and intends to assert and enforce the Liens. This Notice is being filed and served pursuant to 11 U.S.C. § 546(b)(2) in lieu of commencement of a suit in chancery pursuant to the West Virginia Mechanics' Lien Law.

Date: February 27, 2013

Respectfully submitted,

POLSINELLI SHUGHART PC

/<u>s/ Sherry K. Dreisewerd</u> Sherry K. Dreisewerd (MO47908) <u>sdreisewerd@polsinelli.com</u> Matthew S. Layfield (MO57540) <u>mlayfield@polsinelli.com</u> 100 South Fourth Street, Suite 1000 St. Louis, Missouri 63102 (314) 889-8000 Fax No. (314) 231-1776

Attorneys for Strata Mine Services, LLC, a subsidiary of Strata Worldwide, LLC

CERTIFICATE OF SERVICE

The undersigned hereby certifies that a true and correct copy of the Strata Mine Services, LLC's Notice of Perfection of Mechanics' and Materialmens' Liens was served electronically through the Court's ECF system on all registered users on February 27, 2013:

Office of the U.S. Trustee 111 South 10th Street, Suite 6353 St. Louis, Missouri 63102

Patriot Coal Corporation 12312 Olive Blvd., Suite 400 St. Louis, MO 63141 ATTN: Marguerite O'Connell Reclamation Claims

Curtis, Mallet-Prevost, Colt & Mosle LLP 101 Park Avenue New York, NY 10178 ATTN: S. Reisman M. Cohen Conflicts Counsel for Debtors

Patriot Coal Corporation c/o GCG, Inc. 190 S. LaSalle Street, Suite 1520 Chicago, IL 60603 ATTN: Elizabeth Vrato *Claims and Noticing Agent for Debtors*

Davis Polk & Wardwell LLP 450 Lexington Avenue New York, NY 10017 ATTN: Brian M. Resnick Marshall S. Huebner Davis Polk Counsel for Debtor

Marcia Goldstein Joseph Smolinsky Weil Gotshal & Manges LLP 767 Fifth Avenue New York, NY 10153 *Counsel for Administrative Agents for Proposed Postpetition Lenders*

Margot B. Schonholtz

Ana Alfonso Jeffrey Goldfarb Willkie Farr & Gallagher LLP 787 Seventh Avenue New York, NY 10019 *Counsel for Administrative Agents for Proposed Postpetition Lenders*

Thomas Moers Mayer Adam C. Rogoff Gregory G. Plotko Bradley O'Neill Kramer Levin Naftalis & Frankel LLP 1177 Avenue of the Americas New York, NY 10036 *Counsel for Official Committee of Unsecured Creditors*

/s/ Rebecca M. O'Brien

CaSeste212150202 Dol20202997 FiledF08d002/27/1BnteEerde08d002/27/03184361:598airE20bibutment P&d 5f0657

EXHIBIT 1

ЪЗ

Notice of Mechanic's Lien

CaSeste2152150502 Dol20302997 Filed F08 (D02/27/1Bnte Eede08 (D02/27/03184361:59) air Elevicium ent Pg g 6 fo6 367

To: Shonk Land Company, LLC John J. Shonk Building 194 Summers Street Charleston, WV 25301

> Payne-Gallatin Company 300 Capitol Street, Suite 1503 Charleston, WV 25301

> Kanawha Eagle Coal, LLC 500 Lee Street, East, Suite 202 Charleston, WV 25301

Panther LLC 500 Lec Street, East, Suite 202 Charleston, WV 25301

Patriot Coal Corporation 12312 Ofive Blvd., Suite 400 St. Louis, MO 63141 MECHLN 61 270 Recorded In Above Book and Page 09/11/2012 03:01:04 PM Vera J. McCormick County Clerk Kanawha County, NV Deed Tax 0.00 Recording Fee 40.00 TOTAL 40.00

You will please take notice that the undersigned, Strata Mine Services, LLC, a subsidiary of Strata Worldwide, LLC, 67925 Bay Berry Drive, Saint Clairsville, Ohio 43950, a Georgia corporation, has furnished work and materials to you, by and through your agent, Panther LLC, which is a subsidiary of Patriot Coal Corporation, for use in *inter alia*, the erection, construction and improvement of your real property and related facilities, known as the following; Panther LLC Speed Mine, Mine No. 2/Panther Preparation Plant, Dry Branch, Cabin Creek Magisterial District, Kanawha County and Sherman Magisterial District, Boone County, West Virginia, and more particularly described in Exhibit A, attached hereto, and the said work and materials were of the nature and were furnished on the dates and in the quantities and at the price as shown in the following invoices, attached hereto as Exhibit B.

You are further notified that the undersigned has not been paid the sum of \$51,279.67, exclusive of finance charges, and that it claims a lien upon your

CaSaste2152150502 Dol20302997 Filed F08 dD02/27/1Bnte Eade08 dD02/27/03184361:50 air Elaboratiment Pg & 766567

interest in the said lots or tracts of land and upon the buildings, structures and improvements thereon, to secure the payment of said sum.

STRATA MINE SERVICES, LLC

By:

herry (Sutton

Gerry Sutton, Accounting Asst., Finance Department, Strata Mine Services, LLC

State of Ohio,

County of <u>BELMONT</u>;

Ms. Gerry Sutton, being first duly sworn, upon her oath says that the statements in the foregoing Notice of Mechanic's Lien contained herein are true, as she verily believes.

erry Surre

Accounting Assistant, Finance Department, Strata Mine Services, LLC

Taken, subscribed and sworn to before me this $/b^{\mathcal{Y}^{h}}$ day of September, 2012.

My commission expires: 11/an 13, 201 CY BLAINE EVERLY **Notary Public** laine and for the State of Ohio My Commission Expires 'w May 13, 2017

Exhibit A

Please see Permit Details, attached hereto, setting forth the permit information issued to Panther LLC, and more particularly describing Mine No. 2 and the Panther Preparation Plant, which are 1.20 miles south of Dry Branch, in the Cabin Creek Magisterial District of Kanawha County, West Virginia, and the Sherman Magisterial District in Boone County, West Virginia, as well as attachment 1, MR-17 Application for Permit Renewal Article 3 Permit No. U0-39100.

P**6**5506367

Page 1 of 4

Permit Details

(1) Permit								
PERMITTEE			PA	PANTHER LLC				
DEP OFFICE			ON	OMR				
PERMIT	ID		UO	39100	· · ·			
ISSUE D	ATE		03/	01/79				
EXPIRAT	TION DATE		04/	07/13				
FACILIT	Y NAME		Mir	ne No. 2/Panther Pr	eparation P	lant		
ORIGINA	AL ACRES		9	· .				
DISTUR	BED ACRES	5	76.	0700				
RECLAIN	MED ACRES	\$			-			
CURREN	NT ACRES		11:	5.61				
		-	(1)	Permit Status	5			
OPEN/C	LOSED			0				
STATUS				AM-Active, Moving	Coal			
		(5	2)	Permit Activit	ies			
OFFICE	ACRES ADDED	ACRES DELETE		MILESTONE	DATE	COMMENT		
OMR	0	0		Renewal Letter	09/02/97	PRINTED RENEWAL LETTER		
OMR	0	0		Revision	01/16/98	Permit Revised-6		
OMR	4.4	0		Incidental Boundary Revision	06/03/98	Incidental Boundary Revision-6		
OMR	0	0		Revision	08/31/98	Permit Revised-7		
OMR	0	0		Renewal	08/31/98	Permit Renewed-1		
OMR	0	0		Revision	01/04/99	Permit Revised-8		
OMR	3.6	0		Incidental Boundary Revision	01/04/99	Incidental Boundary Revision-8		
OMR	0	0		Inactive Status	11/03/99	Inactive-1		
OMR	0	0		Operator Assignment	05/03/00	Op Asgn - Appalachian Eagle, Inc.		
OMR	1.57	0.74		Incidental Boundary Revision	07/12/00	Incidental Boundary Revision-9		
OMR	1.84	0		Incidental Boundary Revision	09/22/00	Incidental Boundary Revision-10		
OMR	0	0		Revision	04/11/01	Permit Revised-12		
				Incidental				

2

Hgg610f 6/367

Page 2 of 4

1		T	r	1	
OMR	4.9	0	Boundary Revision	04/24/01	Incidental Boundary Revision-11
OMR	8.1	0	Incidental Boundary Revision	04/24/01	Incidental Boundary Revision-12
OMR	0	0	Revision	06/14/01	Permit Revised-13
OMR	0	0	Revision	07/19/01	Permit Revised-15
OMR	0	0	Revision	07/23/01	Permit Revised-9
OMR	0	0	Operator Assignment	07/26/01	Op Asgn - Speed Mining, Inc.
OMR	5.48	0	Incidental Boundary Revision	09/10/01	Incidental Boundary Revision-13
OMR	0	0	Revision	11/19/01	Permit Revised-14
OMR	0	0	Revision	01/09/02	Permit Revised-10
OMR	15.58	0	Incidental Boundary Revision	05/29/02	Incidental Boundary Revision-14
OMR	0	0	Renewal Letter	10/10/02	PRINTED RENEWAL LETTER
OMR	0.55	0	Incidental Boundary Revision	01/21/03	Incidental Boundary Revision-15
OMR	0	0	Revision	02/03/03	Permit Revised-17
OMR	4.54	0	Incidental Boundary Revision	02/11/03	Incidental Boundary Revision-16
OMR	12.64	0	Incidental Boundary Revision	04/10/03	Incidental Boundary Revision-17
OMR	0	0	Revision	05/15/03	Permit Revised-18
OMR	0	0	Revision	05/15/03	Permit Revised-19
OMR	0	0	Renewal	08/13/03	Permit Renewed-2
OMR	3	0	Incidental Boundary Revision	01/28/04	Incidental Boundary Revision-18
OMR	17.84	0	Incidental Boundary Revision	02/24/04	Incidental Boundary Revision-19
OMR	0.4	0.4	Incidental Boundary Revision	05/10/04	Incidental Boundary Revision-20
OMR	0	0	Revision	12/10/04	Permit Revised-20
OMR	0	0	Permit Transfer	01/12/05	Transfer - Panther Llc
OMR	0	0	Revision	02/17/05	Permit Revised-21
			Incidental		Incidental Boundary

Page 3 of 4

OMR	13.45	13.45	Boundary Revision	05/10/05	Revision-21	
OMR	6.72	6.72	Incidental Boundary Revision	06/06/06	Incidental Boundary Revision	
OMR	0	0	Activated Inactive Permit	08/01/06	Inactive Status Expired - 05/12/2002	
OMR	0	0	Revision	02/01/07	Permit Revised	
OMR	0	0	Renewal Letter	02/01/08	PRINTED RENEWAL LETTER	
OMR	0	0	Renewal Letter	02/01/08	PRINTED RENEWAL LETTER	
OMR	0	0	Renewal	07/30/08	Permit Renewed	
OMR	2.1	2.1	Incidental Boundary Revision	07/30/08	Incidental Boundary Revision	
OMR	8.5	8.5	Incidental Boundary Revision	02/02/09	Incidental Boundary Revision	
OMR	0	0	Revision	02/03/09	Permit Revised	
OMR	0	Ó	Operator Assignment	06/16/09	Op Asgn - Speed Mining Llc	
OMR	0	0	Operator Assignment	06/16/09	Op Asgn - Coal Clean Llc	
OMR	0	0	Revision	10/07/09	Permit Revised	
OMR	0.7	0.7	Incidental Boundary Revision	11/04/09	Incidental Boundary Revision	
OMR	0	0	Revision	05/17/10	Permit Revised	
OMR	0.97	ο	Incidental Boundary Revision	05/12/11	Incidental Boundary Revision	
			(1) Variances			
Permit	Variance		Within 100 feet of a	stream		
			(1) County / Qu	ad		
County	: Kanawha		Quad: CEDAR	GROVE		
		(2	1) inspectable l	Jnits		
INSPE	CTABLE U		·····	TYPE		
ENTIR	E			Surface Coa	al Mine	
010			Water Outfall			
012			Water Outfall			
014				Water Outfall		
013				Water Outfall		
016				Water Outfa	all	

Hgg812f 6367

Page 4 of 4

015	Water Outfail			
017	Water Outfail			
018		Water Outfall		
002		Water Outfall		
019		Water Outfall		
022		Water Outfall	•	
001		Water Outfall		
004		Water Outfall		
003		Water Outfall		
005		Water Outfall		
007		Water Outfail		
006	,	Water Outfall		
008		Water Outfall		
01		Water Outfall		
009		Water Outfall		
(1) Perm	nit Geogr	aphy		
INSPECTABLE UNIT CODE:	ENTIRE		Show Map	
MAGISTERIAL DIST:	CABIN CRE	EK	· · · ·	
NEAREST POST OFFICE: DRY BI		DRY BRANCH		
LATITUDE:	38° 9'51.000)0"	· ·	
LONGITUDE: 81° 28'5.0)0"		
COUNTY: Kanaw				
USWRC WATERSHED: Uppe		Upper Kanawha River		
SCS WATERSHED:	Cabin Creel	<		

<u>Click here to see Inspection Details</u>

Click here to see Violation Details

PPgg91&f 6/367

Page 1 of 2

Permit Details

	(1) Permit							
PERMIT	PERMITTEE					PANTHER LLC		
DEP OF	ICE			0	OMR			
PERMIT	ID			0)01 [,]	1283		
ISSUE D	ATE			0	8/1	1/83		
EXPIRAT	TION DATE			0	8/1 [.]	1/13		
FACILIT	Y NAME							
ORIGINA	L ACRES			1	4.9	B		
DISTUR	BED ACRES			1	6.6	B00		
RECLAIN	AED ACRES	-						
CURREN	IT ACRES			1	6.68	8		
		(1)	Perm	iit Statu	us			
OPEN/C	LOSED		0					
STATUS			AM-Ac	tive, Movi	ng (Coal		
		(1) Perm	it Act	ivities .	All	lowed		
	ACT	VITY		BEC	GIN	DATE	END DATE	
Preparati	ion Plant - Ol	her	08/11/1993					
		(16)	Perm	it Activ	itie	es		
OFFICE	ACRES ADDED	ACRES DELETED	MIL	ESTONE		DATE	COMMENT	
OMR	0	0	Revok	e Permit		10/08/91	Converted from forfeited bonds	
OMR	0	0	Reins	tated		09/04/92	Conv from forfeiture lifted	
OMR	0	0	Reins	tated		09/04/92	Forfeiture Lifted	
OMR	0	0	Renev	wal Letter		01/05/98	PRINTED RENEWAL LETTER	
OMR	0	0	Renev	wal		09/02/98	Permit Renewed-1	
OMR	0	0	Inactiv	ve Status		11/03/99	Inactive-1	
OMR	0	0	Renewal Lette			02/10/03	PRINTED RENEWAL LETTER	
OMR	0	0	Revision			07/14/03	Permit Revised-2	
OMR	0	0	Renewal			08/21/03	Permit Renewed-2	
OMR	0	0	Permit Transf			01/12/05	Transfer - Panther Lic	
OMR	0	0	Activated Ina Permit		ve	0 8/ 01 / 06	Inactive Status Expired - 05/12/2002	
OMR	0	0	Revis	ion		04/02/07	Permit Revised	
	l						PRINTED RENEWAL	

Pgd0466667

Page 2 of 2

OMR	0	0	Renewal Let	ter	02/01/08	LETTER		
OMR	0	0	Renewal Let	ter	02/01/08	PRINTED RENEWAL LETTER		
OMR	0	0	Renewal		07/21/08	Permit Renewed		
OMR	0	0	Operator Assignment		06/16/09	Op Asgn - Coal Clean Llc		
			(1) County /	Qua	d			
County	. Kanawha		Quad: CE	DAR G	BROVE			
		• (10) Inspectabl	le Ur	nits	1		
INSPE	CTABLE U	NIT CODE		т	YPE			
001				D	am			
ENTIR	-			s	urface Coa	al Mine		
003				- V	Water Outfall			
007				V	Water Outfall			
005				V	Water Outfall			
800				V	Water Outfall			
006				v	Water Outfall			
002				V	Water Outfall			
001				V	Water Outfali			
004				٧	Water Outfall			
			1) Permit Geo	grap	ohy			
INSPE	CTABLE L	INIT CODE:	ENTIRE		Show Map			
MAGISTERIAL DIST: CABIN				CABIN CREEK				
NEAREST POST OFFICE: DRY BRAN					NCH .			
LATITUDE: 38° 10'24.0					24.0000°			
LONGITUDE: 81° 27'53.					i3.0000"			
COUNTY: Kanav					Kanawha			
USWR	C WATER	SHED:	Upper K	Kanawha River				
SCS V	ATERSH	ED:	Cabin C	reek				

Click here to see Inspection Details

Click here to see Violation Details

P& 156667

Page 1 of 3

Permit Details

(1) Permit							
PERMIT	PERMITTEE				PANTHER LLC		
DEP OF	DEP OFFICE				OMR		
PERMIT	ID				0000	0282	
ISSUE D	ATE				01/0	6/82	
EXPIRA	TION DATE				01/2	7/14	
FACILIT	Y NAME						
ORIGINA	AL ACRES				30.1	3	
DISTUR	BED ACRES				121.	0600	· · · ·
RECLAI	MED ACRES	}					
CURREN	NT ACRES				147.4	49	
		(1))Pern	nit Sta	tus		
OPEN/C	LOSED	,	0				
STATUS			AM-A	ctive, Mo	wing (Coal	
		(1) Perm	it Ac	tivitie	s Al	lowed	·
	ACTI	VITY		BE	GIN	DATE	END DATE
Refuse D	Disposal - Ott	ner	01/27/1993				
		(25)	Perm	it Act	iviti	es	
OFFICE	ACRES ADDED	ACRES DELETED	MI	LESTON	IE	DATE	COMMENT
OMR	0	0	Revol	e Permi	t	10/08/91	Converted from forfeited bonds
OMR	0	0	Reins	tated		09/04/92	Conv from forfeiture lifted
OMR	0	0	Reins	tated		09/04/92	Forfeiture Lifted
OMR	6.73	0	Incide Bound Revis	dary '		07/17/97	Incidental Boundary Revision-5
OMR	3.9	0	Incidental Boundary Revision			05/19/98	Incidental Boundary Revision-7
OMR	0	0	Renewal Lette		eľ	06/01/98	PRINTED RENEWAL LETTER
ÓMR	0	0	Rene	wal		09/02/98	Permit Renewed-1
OMR	4	0	Incidental Boundary Revision			05/06/99	Incidental Boundary Revision-8
OMR	0	0	Inactiv	ve Statu	s	11/03/99	Inactive-1
OMR	1.3	1.3	Incidental Boundary			02/25/00	Incidental Boundary Revision-9

.

Page 2 of 3

·	1	1	Baulatan	1	1	
			Revision	_		
OMR	0.45	0	Incidental Boundary Revision	11/08/00	Incidental Boundary Revision-10	
OMR	67.05	0	Incidental Boundary Revision	11/15/01	Incidental Boundary Revision-11	
OMR	0	0	Renewal Letter	07/09/03	PRINTED RENEWAL LETTER	
OMR	4.73	0	Incidental Boundary Revision	01/28/04	incidental Boundary Revision-12	
OMR	0	0	Renewal	04/01/04	Permit Renewed-2	
OMR	2.83	o	Incidental Boundary Revision	05/06/04	Incidental Boundary Revision-13	
OMR	0	0	Revision	06/11/04	Permit Revised-5	
OMR	0	0	DAM Certificate Issued	07/16/04	DAM Inspectable Unit Added-2	
OMR	0	0	Revision	09/21/04	Permit Revised-6	
OMR	0	0	Permit Transfer	01/12/05	Transfer - Panther Lic	
omr.	0	0	Activated Inactive Permit	08/01/06	Inactive Status Expired - 05/12/2002	
OMR	0	0	Revision	04/21/08	Permit Revised	
OMR	0	0	Renewal	07/08/08	Permit Renewed	
OMR	0	0	Operator Assignment	06/16/09	Op Asgn - Coal Clean Lic	
OMR	23.6	0	Incidental Boundary Revision	06/22/10	Incidental Boundary Revision	
			(1) Variances			
Permit '	Variance		Within 100 feet of a	stream	·	
			(1) County / Qua	ad		
County	: Kanawha		Quad: CEDAR	GROVE		
		(9) Inspectable U	nits		
INSPE	CTABLE U	NIT CODE	Į	TYPE		
001				Dam	•	
ENTIR			-	Surface Coal Mine		
REFUS	E			Valley Fill		
007				Water Outfall		
006				Water Outfall		
001				Water Outfa	1	

Pgg3766667

Page 3 of 3

003	Water Outfall	Water Outfall		
002	Water Outfall	- -		
005	Water Outfall			
(1) F	Permit Geography			
INSPECTABLE UNIT CODE:	ENTIRE	Show Map		
MAGISTERIAL DIST:	CABIN CREEK			
NEAREST POST OFFICE:	DRY BRANCH			
LATITUDE:	38° 9'47.0000″			
LONGITUDE:	81° 28'7.0000"			
COUNTY:	Kanawha			
USWRC WATERSHED:	Upper Kanawha River			
SCS WATERSHED:	Cabin Creek			

Click here to see Inspection Details

Click here to see Violation Details

Alliance Consulting, Inc. Engineers • Constructors • Scientists

MR-17 APPLICATION FOR PERMIT RENEWAL ARTICLE 3 PERMIT NO. UO-391

MINE NO. 2 AND PANTHER PREPARATION PLANT CABIN CREEK, KANAWHA COUNTY, WEST VIRGINIA

Prepared for

P-G & H, INC. BECKLEY, WEST VIRGINIA

ALLIANCE PROJECT NO. B02-442-388 DECEMBER 2002

Beckley, WV

Raleigh County Airport Industrial Park 124 Philpott Lane Beaver, WV 25813–9502 Telephone: (304) 255-0491 Bristol, VA

ORIGINAL

111 Piedmont Avenue P.O. Box 939 Bristol, VA 24201 Telephone: (540) 466-2710

CaSeste2152150502 Dol20302997 Filed F08 dD02/27/1Bnte Ended 8 dD02/27/031 8 43 61:59 air Elevicitiment Pgg 5 9 fo6 6 5 7

MR-17-B

RENEWAL ADVERTISEMENT

3

CORRECTION DATE 3/5/03

JWB

PAGE NO. _____

l	INSTRUCTIONS			
	This advertisement is for a renewal application for a Chapter 22A, Article 3 permit.	Ad will be published once a week for four successive weeks with six full days between publication.		
	Initial Date of Publication 3/15/03	Final Date of Publication <u>4/5/0</u> 3		

ADVERTISEMENT

Notice is hereby given that <u>P-G & H, Inc., 430 Harper Park Drive, Becklev, WV 25801</u> (Permittee Name and Business Street Address) has a permit on file with the Department of Environmental Protection (DEP) for the surface mining of approximately <u>81.16</u> acres and has submitted an application to the DEP, <u>116 Industrial Drive, Oak Hill, WV 25901</u> (Regional DEP Office Address), for renewal of Article 3 Permit Number <u>UO-391</u> to <u>operate a deep mine</u> (Surface/Tipple/Preparation Plant/Haulroad/Shop Area/Face Up Deep Mine) in the <u>No. 2 Gas (Peerless)</u> (Geological Title) seam of coal.

The operation is discharging into <u>Longbottom Creek of Cabin Creek</u> (Receiving Stream) of <u>the</u> <u>Kanawha River</u> (Major Subbasin) and is located <u>1.20</u> (miles), <u>south</u> (Direction) of <u>Drv Branch</u> (Nearest Post Office) in <u>Cabin Creek</u> District of <u>Kanawha</u> County and <u>Sherman</u> District of <u>Boone</u> County, Longitude <u>81</u> ° <u>28</u> ' <u>05</u> " and Latitude <u>38</u> ° <u>09</u> ' <u>51</u> " (Coordinates from USGS Topographic Map).

Surface of the area associated herewith is owned by:

ADDRESS
Box 69, Charleston, WV 25301
280 One Valley Square, Charleston, WV 25301
P. O. Box 189, Comfort, WV 25049

*and the mineral associated herewith is owned by:

NAME	ADDRESS
Shonk Land Co.	Box 69, Charleston, WV 25301
Payne Gallitin Mining Co.	1280 One Valley Square, Charleston, WV 25301
Kanawha Eagle Coal, LLC	P. O. Box 189, Comfort, WV 25049

CaSaste212150202 Dol20202997 Filed F08 (D02/27/1Bnte Earle 08 (D02/27/031 843 61:59 air Exploid utiment Pg d 20 fo6 37

MR-17-B Page 2 PAGE NO. 4 CORRECTION NO. 1 CORRECTION DATE 3/5/03 JAB

Surface of the area within 100 feet of the permit area is owned by:

NAME	ADDRESS
Shonk Land Co.	Box 69, Charleston, WV 25301
Payne Gallitin Mining Co.	1280 One Valley Square, Charleston, WV 25301
Kanawha Eagle Coal, LLC	P. O. Box 189, Comfort, WV 25049

*and the mineral within 100 feet of the permit area is owned by:

NAME	ADDRESS
Shonk Land Co.	Box 69, Charleston, WV 25301
Payne Gallitin Mining Co.	1280 One Valley Square, Charleston, WV 25301
Kanawha Eagle Coal, LLC	P. O. Box 189, Comfort, WV 25049
Nanawna Eagle Coal, DEC	

Written comments and/or requests for an informal conference of the permit renewal application shall identify the applicant and application number and will be received by the Permit Supervisor at the DEP address above until $\frac{5/5/03}{5/03}$, or thirty (30) days from date of final **publication**. A copy of the application will be available for review until $\frac{5/5/03}{5/03}$ or thirty (30) days from date of final publication in the DEP Regional Office located at the address above AND in the Kanawha and Boone Counties Clerk's Office during normal business hours.

DEP Telephone No. 304-465-1911

Permit No. UO-391

*These items are to be completed only for operations involving mineral removal.

Include location map in accordance with 38-2-3.2(b)(2)

Ca**Se**ste2152150502 Dd20302997 File **F06**0002/27/1Bnte Eerde 06 (D02/27/03184361:59) air ED/oicitment P&g 270 fo 6:567

	ń		-		Decinand
	dmus 2				1. S. 1. S. 1. S.
	",1,0 ⁵	-APPLI	CATION F	OR PERMIT RENE	WAUE 20 2003
	C Mar		STATE PARTMENT OF F	OF WEST VIRGINIA	CORRECTION NO. 2
N	Sr 4140		DIVISION OF M	FOR PERMIT RENE OF WEST VIRGINIA INVIRONMENTAL PROTECTION INING AND RECLAMATION	CORRECTION DATE <u>8/5/03</u> CSH
1.	MR-17		<u>,</u>		Revised 02/14/03
	Expiration Dat	e Article 3: 4	4/7/03	Expiration Date Article 11/NI	PDES: 9/25/06
[Applicant Na	me: P-G&H	I, Inc.	Article 3 Perm	it No: UO-391
			be current permittee)		
	MSHA No:	46-05437		Article 11/NPDES No:	WV0048101
	Article 3 Filin	ig Fee:	0.00 Check N	o: <u>0069015942</u> FEIN:	RECEIVED
	Address: 43	0 Harper Parl	k Drive	<u></u>	AUG 0 5 2003
	City: Beckle	y s	State: WV	Zip: 25801 Telephone	: (304))58-1458
	(NOTE: The applica final release of perm		ility for mail delivered to	o the business mailing address and will notify l	DEP of all address changes through
T					
	Location of O	peration:	······································		
		peration: anawha	District:	Cabin Creek Nearest Post	
	County: <u>K</u>	anawha		<u>Cabin Creek</u> Nearest Post eylan Public Service District	
	County: <u>K</u> Nearest Publi Address: <u>F</u>	anawba c Service Distr ?. O. Box Box 8	rict (PSD): <u>Ch</u> 3	eylan Public Service District	Office: Dry Branch Office: PECHIVAD Office of Mining & Realamat AUG 17 7 2000
	County: <u>K</u> Nearest Publi Address: <u>F</u>	anawha c Service Distr	rict (PSD): <u>Ch</u> 3	eylan Public Service District	Mining & Regisment AUG 0 7 2003
	County: <u>K</u> Nearest Publi Address: <u>F</u>	anawba c Service Distr ?. O. Box Box 8	rict (PSD): <u>Ch</u> 3	eylan Public Service District	
	County: <u>K</u> Nearest Publi Address: <u>F</u>	anawha c Service Distr ?. O. Box Box 8 n Creek	rict (PSD): <u>Ch</u> 3	eylan Public Service District	MECHIVAD Mining & Roolamat AUG 0 7 2003
	County: <u>K</u> Nearest Publi Address: <u>F</u> City: <u>Cabin</u>	anawha c Service Distr P. O. Box Box 8 n Creek ation:	rict (PSD): 3 State:W 93.80	v Zip: 25035 Disturbed Acres:	MECHIVAD Mining & Roolamat AUG 0 7 2003
	County: <u>K</u> Nearest Publi Address: <u>F</u> City: <u>Cabin</u> Bond Informa Current Pern Current Bond	anawha c Service Distr 2. O. Box Box 8 n Creek ation: nitted Acres: l Rate/Acre:	rict (PSD): State:W 93.80 52 acs. @ \$25 42 acs. @ \$22	Disturbed Acres: 20	Ombo of Mining & Registrat AUG 0 7 2003 OAK HILL 93.80
	County: <u>K</u> Nearest Publi Address: <u>F</u> City: <u>Cabin</u> Bond Informa Current Perm Current Bond (If more than one bor	anawha c Service Distr P. O. Box Box 8 n Creek ation: nitted Acres: d Rate/Acre: ad complete "List of Bo	rict (PSD): State:W 93.80 52 acs. @ \$25 42 acs. @ \$22	Disturbed Acres: 20	Ompe of Mining & Regiamat AUG 0 7 2003 OAK HILL 93.80
	County: <u>K</u> Nearest Publi Address: <u>F</u> City: <u>Cabin</u> Bond Informa Current Perm Current Perm Current Bond (If more than one bond Attachments:	anawha ic Service Distr 2. O. Box Box 8 a Creek ation: nitted Acres: ation: l Rate/Acre: ad complete "List of Bo	rict (PSD):	Disturbed Acres: 20	Ompe of Mining & Regiamat AUG 0 7 2003 OAK HILL 93.80
	County: <u>K</u> Nearest Publi Address: <u>P</u> City: <u>Cabin</u> Bond Informa Current Perm Current Bond (<i>I more than one bor</i> <u>Attachments:</u> X Current I	anawha c Service Distr P. O. Box Box 8 n Creek ation: nitted Acres: d Rate/Acre: ad complete "List of Bo	rict (PSD): State: 93.80 52 acs. @ \$25 42 acs. @ \$22 ond Attachment''' licate	Description District V Zip: 25035 Disturbed Acres: 20 20 Current Bond Amount:	отее от Міліна & Періята <u>AUG 0 7 2003</u> <u>ОАК НІЦ.</u> 93.80 5225,120.00
	County: <u>K</u> Nearest Publi Address: <u>F</u> City: <u>Cabin</u> Bond Inform Current Pern Current Pern Current Bond (If more than one bond Attachments: X Current In Progress	anawha c Service Distr P. O. Box Box 8 n Creek ation: nitted Acres: d Rate/Acre: ad complete "List of Bo	rict (PSD): State: State: 93.80 52 acs. @ \$22 42 acs. @ \$22 ond Attachment'' Ficate e size and scale as	Disturbed Acres: 20	отее от Міліна & Періята <u>AUG 0 7 2003</u> <u>ОАК НІЦ.</u> 93.80 5225,120.00
	County: <u>K</u> Nearest Publi Address: <u>P</u> City: <u>Cabin</u> Bond Informa Current Pern Current Pern Current Bond (<i>f</i> more than one bond) Attachments: Current I Progresss incidenta Copy of (anawha ic Service Distr P. O. Box Box 8 in Creek ation: mitted Acres: d Rate/Acres: d Complete "List of Bo nsurance Certiff map(s) of same l boundary revis Completed Sam	rict (PSD): State: State: 93.80 52 acs. @ \$25 42 acs. @ \$22 ond Attachment'' ficate e size and scale as sions uple Advertiseme	Public Service District V Zip: 25035 Disturbed Acres: 20 20 Current Bond Amount: s proposal map indicating all per ent form	MECHIVAD Moo of Mining & Realamat AUG 0 7 2003 OAK HILL 93.80 \$225,120.00 mit revisions and
	County: K Nearest Publi Address: F City: Cabin Bond Informs Current Pern Current Bond (If more than one bond Attachments: Attachments: Current I Progress incidenta Copy of C	anawha c Service Distr P. O. Box Box 8 n Creek ation: nitted Acres: d Rate/Acres: d complete "List of Be nsurance Certiff map(s) of same 1 boundary revis Completed Sam ce Control Plan	Fict (PSD):	Disturbed Acres: 20 40 Current Bond Amount: s proposal map indicating all per ent form Development Map, and Abandor	me of Mining & Realama AUG 0 7 2003 OAK HILL 93.80 \$225,120.00 mit revisions and nment Plan (if applicable)
	County: K Nearest Publi Address: F City: Cabin Bond Informs Current Pern Current Bond (If more than one bond Attachments: Attachments: Current I Progress incidenta Copy of C	anawha c Service Distr P. O. Box Box 8 n Creek ation: nitted Acres: d Rate/Acres: d complete "List of Be nsurance Certiff map(s) of same 1 boundary revis Completed Sam ce Control Plan	Fict (PSD):	Public Service District V Zip: 25035 Disturbed Acres: 20 20 Current Bond Amount: s proposal map indicating all per ent form	me of Mining & Realama AUG 0 7 2003 OAK HILL 93.80 \$225,120.00 mit revisions and nment Plan (if applicable)
	County: K Nearest Publi Address: F City: Cabin Bond Informs Current Pern Current Pern Current Bond (If more than one bon Mattachments: Current I Progress incidenta Copy of C Subsiden Article 3 Order)	anawha c Service Distr P. O. Box Box 8 n Creek ation: nitted Acres: d Rate/Acres: d complete "List of Be nsurance Certiff map(s) of same 1 boundary revis Completed Sam ce Control Plan	rict (PSD): State: 93.80 52 acs. @ \$25 42 acs. @ \$22 ond Attachment'' ficate e size and scale as sions uple Advertiseme a, Updated Mine f \$2,000.00 (Fees	Disturbed Acres: 20 40 Current Bond Amount: s proposal map indicating all per ent form Development Map, and Abandor	me of Mining & Realama AUG 0 7 2003 OAK HILL 93.80 : \$225,120.00 mit revisions and nment Plan (if applicable)
	County: K Nearest Publi Address: F City: Cabin Bond Informs Current Pern Current Pern Current Bond (fmore than one bon (fmore than one bon Mattachments: Current I Progress incidenta Copy of C Subsiden Article 3 Order) SHPO an	anawha ic Service Distr P. O. Box Box 8 a Creek ation: nitted Acres: i Rate/Acres: id Rate/Acres: id Rate/Acres: id complete "List of Ba nsurance Certiff map(s) of same l boundary revis Completed Sam ce Control Plan Renewal Fee of id Land Inquirie	sict (PSD):	Disturbed Acres: 20 40 Current Bond Amount: s proposal map indicating all per ent form Development Map, and Abandor	mee of Mining & Realamat AUG 0 7 2003 OAK HILL 93.80 5225,120.00 mit revisions and nment Plan (if applicable) Cashier's Check or Bank Money

CaSaste212150202 Dol20202997 Filed F08 (002/27/1Bnte Earle 08 (002/27/03184361:58) air Exploite timent Pg g & 25 fo6 35 7

PAGE NO. CORRECTION NO CORRECTION DATE CSH

MR-17 page 2

In accordance with 22-3-19 of the West Virginia Code, any valid permit issued pursuant to this article shall carry with it the right of successive renewal upon expiration with respect to areas within the boundaries of the existing permit.

In accordance with current rules and regulations, the following provisions have been complied with in making this request for renewal of the above-referenced surface mining permit:

- A. The terms and conditions of the preplan are being satisfactorily met.
- B. The operation is in compliance with the applicable environmental protection standards of the Act and the Rules and Regulations.
- C. Will not substantially jeopardize your continuing responsibility on existing permit areas.
- D. The performance bond and insurance policy for the operation will continue in effect.
- E. All required additional, revised, or updated information has been provided.

The information contained in this application is true and correct to the best of my knowledge and belief.

<u>8-4-03</u> Date

Chris rincipal Officer Signature


State of Merr Viscova

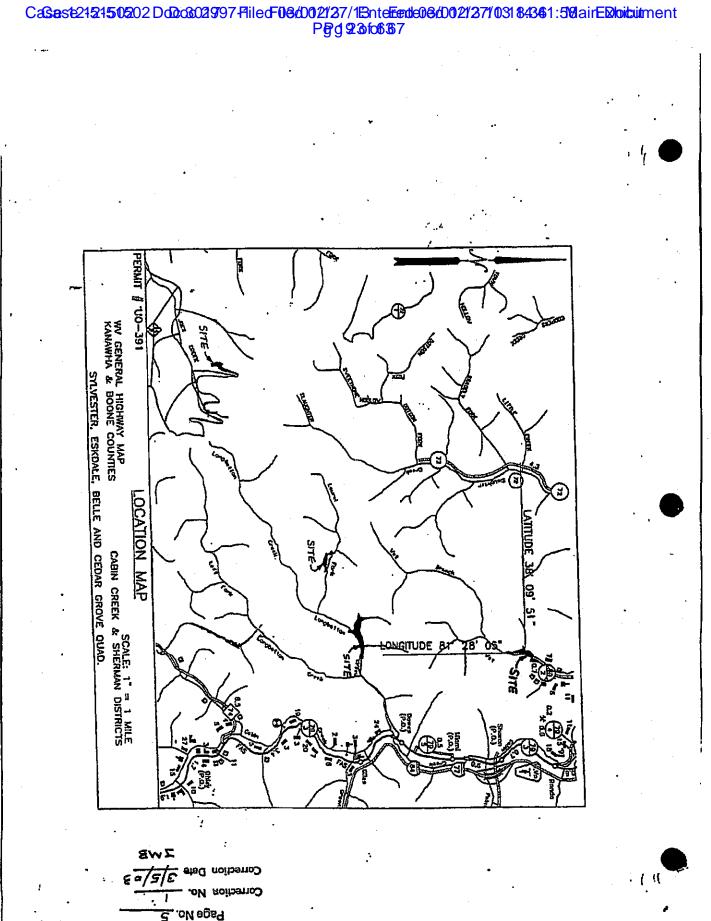
County of RALEI GH

Taken, subscribed and sworn to before me the undersigned authority in my said county and state this $\frac{1}{1000}$ day of $\frac{1}{1000}$

My Commission Expires Core 3m 17, 2011

-ne NOTARY PUBLIC





ŝ

15

CaSaste212150202 Dol20202997 Filed F08 dD02/27/1Bnte Eade08 dD02/27/03184361:58 air Elaboricultment Pg 2(24 fo6 6 6 7

Exhibit B

Said Strata Mine Services, LLC, Purchase Order No. 562170-2210-0015, dated April 13, 2012, and related invoices, and Purchase Order No. 616128-2210, dated May 4, 2012:

• Invoice No. SI13197, dated April 20, 2012;

• Invoice No. SI13258, dated April 27, 2012;

• Invoice No. SI13357, dated April 27, 2012;

• Invoice No. SI13371, dated May 4, 2012;

• Invoice No. SI13436, dated May 11, 2012;

• Invoice No. SI13506, dated May 18, 2012;

• Invoice No. SI13598, dated May 31, 2012;

• Invoice No. SI13615, dated June 1, 2012,

• Invoice No. SI13653, dated June 8, 2012; and,

• Invoice No. SI13860, dated June 8, 2012.

All of which include the contract price, payments thereon and amounts owed, affixed hereto.

CaSeste2152150502 Dobco202997 Filed F08 (cD02/27/1Bnte Eeded 8 (cD02/27/03184361:58) air Elevicitiment P8 2 25 fo6 3 7

		20-032 (205)		ARD RECORNIC	1210h + NUG3
FAX NURBER		JELEP		NAKE	
MOT	CONTACT LISTED BEL	THE PURCHASING	OT SNOLTZEUP	TOTAID DEAD.	14
THUGHA. JATOT 08.387.es	CONDILIONS SEL	CNA CHAST SHT	nt tostaista 2.14024213402 2.14024213402	1110 1111 1111 1111 1111 1111 1111 111	ND HIGOS
I OL I	PAGE				
	2014				
			•		
	·				
			•		
			•		
	•				
•					
					•
		•			
			•		
			·		
,					
•	***	SURCHASE ORDER	KK END OF I	x	
		. NAK 2102/91/!	REQUIRED: 04	*	
	122 4/11/15	A B 2JAINETAN E NT SWITRATS HOTA	L DVMER EFEAN	S	
00*T -	1108 OT 905	t a stardaraw	ESAICE #20460	2 08.087.95	AB I N.
		DESCRIPTION	EKALCE *2076	VIIIMAUP 03930900 2 08.087.95	TINE UNIT
J.00 NIT PRICE		.	EKALCE #20200	1 DENEGRO	1 .0K
NALL PRICE		.	EKALCE #20400	1 DENEGRO	1 .0K
NALL PRICE	199U2 100HT3K 2NA9T	.	E\$ALCE #20760	1 DENEGRO	NO.
NALT PRICK	IY 91H2 199u2 taohtak shast	DESCRIPTION	EKAICE #20400	ек фиоте ру.	TTR: 1.
NNIL BEICE	199U2 100HT3K 2NA9T	DESCRIPTION	EKAICE *20400 21 LED 4/10/15 AV 540	ов 986 диоте ва 9896460 1025 1025 1025 1025 1025 1025 1025 102	TINE JULT
NALT PRICE IA BUT CHARGED TO	1809 19902 100013K 20891	DESCRIPTION	EKAICE *20400 21 LED 4/10/15 AV 540	ек фиоте ру.	TINE JULT
NAYS ID BUT CHARGED TO IA	И 270741 КЕТ ИЯ 30 0 FRT СНАЯСЕЗ: РЯЕРАЈ 1978 1998 1998 1998 1998 1998 1998 1998	DESCRIPTION	EKAICE *20400 21 LED 4/10/15 AV 540	DEBERED drvkIIIA drvkIIIA see droie dv hine seenice	TINE UNIT
NAYS ID BUT CHARGED TO IA	TERNS: NUTURLY REF JAC SJATURLS DAT KET IN 30 B FRT CHRRES: PREPAI FRI CHRRES: PREPAI FOB 1990 1990 1990 1990 1990 1990 1990 199	DESCRIPTION	בצאוכב גסלפנ פ גבס לילומילוג גע בלפ בלי ררכ בלי ררכ	DEBERED DESC DES	VENDOR ADDR STRATA PD BOX RICHLAN ATTH, F FAX: 1. FAX: 1. ATTH, J FAX: 1. ATTH ATTH ATTH ATTH ATTH ATTH ATTH ATT
NALL PRICE ID BUT CHARGED TO MAYS TURED	TERMS: HUTUALLY DEF IHYOICE DATE RET IH 30 D FRT CHARGES: PREPAI FOB FOB FOB FOB FOB FOB FOB FOB FOB FOB	DESCRIFIOR DESCRIFIOR 41 COAL FORK WAREH COAL FORK WAREH	EKAICE *20400 EED 4/10/15 AV 540 E2' FFC S852 VALLAF	окренер dnvkill -519-201-105 -519-201-105 -519-201-105 -519-201 -519-201 -52900 -52900 -52199-5	VENDOS ADDX VENDOS ADDX RICHLAN RICHLA
NALL PRICE JUST CHARGED TO NATS THED JUST CHARGED TO THED	V SEDJE OUSE NUSE TERNS: NUTURLY DEF RET CHARGES: PREPAT POB FOB FOB FOB FOB FOB FOB FOB FOB FOB F	DESCRIPTION DESCRIPTION CREEX WAREN COAL FORY WAREN C304) 388-0394 C304) 388-0394 C304) 388-0394 C41 C41 C41 C41 C41 C41 C41 C41 C41 C4	EKVICE *20466 EEVICE *20466 EED 4/10/15 AV 246 ECVICE ECVICE ECVICE	окренер dnvkill -519-201-105 -519-201-105 -519-201-105 -519-201 -519-201 -52900 -52900 -52199-5	VENDOS ADDX VENDOS ADDX RICHLAN RICHLA
NALL PRICE ID BUT CHARGED TO MAYS TURED	ИЕ 600	DESCRIPTION DESCRIPTION COAL FORY WAREN COAL FORY WAREN COAL FORY WAREN Ming Toldon Ming Toldon Hing Hing	EKVICE *20466 EEVICE *20466 EED 4/10/15 AV 546 EEVICE ECVICE ECVICE	окренер dnvkill -519-201-105 -519-201-105 -519-201-105 -519-201 -519-201 -52900 -52900 -52199-5	E: (314) 27 WENDOR ADDR PTH, F PD BOX RICHLA, RICHLA, F FAX: 1. FAX: 1

PRINT DATE: 04/15/12 15:05

PURCHASE 080ER

51/51/20 :37AG 93080

PRINT DATE: 05/04/12 10:10

PURCHASE ORDER

ORDER DATE: 05/04/12

SHIP TO: INVOICE TO: PANTHER LLC Speed Nine 2007 Rekington Coal Lane Coal Fork Hollow Cabin Creek WV 25036 Attni Coal Fork Warehouse Phone: (304) 380-0394 PANTHER LLC TABLER LLU A SUBSIDIARY OF PATRIOT COAL CORPORATION P.O. BOX 65823 ST. LOUIS NO PURCHASE ORDER NUNBER PO: 616128-2210 DUS DIVER MET ANTLE OL AL DIVERSE, DELVIS MITHER STAR OF LISER, ALTER SLITZATION DE CHARTENDER 63166-6823 PHONE; (314) 275-3600 TERHS: NUTUALLY DEFINED Invoice date VENDOR ADDRESS: STRATA MINE SERVICES LLC 67925 BAYBERRY DRIVE HET IN 30 DAYS FRT CHARGES: PREPAID BUT CHARGED TO FOB1 ST CLAIRSVILLE DH 43950SKIP VIA......... FAX: 1-276-991-1025 TRANS HETHOD: QUANTITY ORDERED LINE UNIT DESCRIPTION UNIT PRICE NO. 1 SERVICE #97398 SERVICE 0NSITE ROOF BOLTING LABOR TO INSTALL SUPPLEMENTAL SUPPORT AT LONGWALL PULLOUT FOREMAN 63.09 HR 504.00 A SHIFT BOLTER 34.38 HR 275.04 A SHIFT COMPRESSOR200.09 A DAY DRILL RENTALSOO.00 A DAY DRILL RENTALSOO.00 A DAY NDTEL PER DIEM 105.00 X 2 LN 1 EA 30.000.00 TOTAL PER DAY 1489.04 TOTAL PER WEEK 7445.20 TOTAL PER NONTH 29780.80 PER QUOTE REQUIRED: NEXT SCHEDULED DELIVERY *** END OF PURCHASE ORDER PAGE 1 OF 1 SEND ORIGINAL INVOICE SHOWING OUR PURCHASE ORDER NUMBER WITH ORIGINAL BILL OF LADING OR SHIPPING RECEIPT AND COPY OF PREPAID FREIGHT BILL. THIS PURCHASE ORDER IS SUBJECT TO THE TERMS AND CONDITIONS SET FORTH ON http://www.patriotcodl.com/purchasing.dsp, WHICH MAY CHANGE WITHOUT NOTICE TO SELLER AND WILL BE NODIFIED FROM TIME TO TIME. TOTAL_AHOUNT z 30,000.00 ¥ PLEASE DIRECT QUESTIONS TO THE PURCHASING CONTACT LISTED BELOW NAKE FAX NUNDER TELEPHONE FRON: DUSTIN SPRY (304) 380-0283 (304) 380-0280

E1234 (1923)

CaSaste212150202 Dol20202997 Filed F08 (D02/27/1Bnte Earle 08 (D02/27/031 843 61:59 air Exploid internet Pg 2/27 506 657



Strata Mine Services, LLC. a subsidiary of Strata Worldwide, LLC 8995 Roswell Road Sandy Springs, GA 30350

740.695.6880

BIII

To: Panther LLC (Speed Mine) Gary Creech Patriot Coal Corp - Speed Mine PO Box 66823 St Louls, MO 63166-6823

INVOICE

Involce Number: SI13197

Involce Date: 04/20/12

Page: 1

Ship To: Panther LLC (Speed Mine) Speed Mine Cabin Creek Road Dawes Hollow Dawes, WV 25054

Del. Ticket#			PATRIOT COAL-SPEED
Ship Via		P.O. Number	562170-2210-0015
Ship Date	04/23/12	P.O. Date	04/23/12
Due Date	05/20/12	Our Order No.	SO3546
Tems	Net 30 Days	SalesPerson	Wendell Blas
1 641113		Job #	J3410

tem/Description	Quantity	Unit Price	Total Price
BR-UG SUPER FOREMAN	25.5	63,00	1,606.50
LBR-UG-HOUR Underground Hours	24	34.38	825.12
EMS-COMPRSR-DAY Compressor - Day	3	200.00	500.00
DJR-SUP DRILLS, HOSES, CONSUMABLES	3	300.00	900.00
BR-MOTEL MOTEL/PER DIEM	8	105.00	B40.00

emit Strata Mine Services, LLC. Vires/ACH: U.S. Bank	Amount Subje Amount Exempt f	to Sales Tax: rom Sales Tax:	0.00 4,771.62
P.O. Box 809010 Chicago, IL 60580-9010 Wire Info: SWIFT#.BRBTUS33XXX Routing # 091000022 A	24 14	Subiotal: Total in USD:	4,771,62 0,00 4,771,62
tecks: Mail to: 8995 Roswell Rd, Sandy Springs, GA 30350			1 1-

CaSaste212150202 Dol20202997 Filed F08 dD02/27/1Bnte Eade08 dD02/27/03184361:58 air Elaboricultment Pg g 42 & fo6 66 7



Strata Mine Services, LLC. a subsidiary of Strata Worldwide, LLC 8995 Roswell Road Sandy Springs, GA 30350

740.695.6880

Bill

To: Penther LLC (Speed Mine) Gary Creech Patriot Coal Corp - Speed Mine PO Box 66823 St Louis, MO 63166-6823 INVOICE

Invoice Number: SI13258

Invoice Date: 04/27/12

Page: 1

Ship To: Panther LLC (Speed Mine) Speed Mine Cabin Creek Road Dawes Hollow Dawes, WV 25054

Del. Ticket # Ship Via Ship Date Due Date Terms	04/23/12 05/27/12 Net 30 Days	Customer ID P.O. Number P.O. Date Our Order No. SalesPerson Job #	PATRIOT COAL-SPEED 562170-2210-0015 04/23/12 SO3546 Wendell Blas J3410
,	. •	# doL	J3410

tem/Description	Quantity	Unit Price	Total Price
.BR-UG SUPER FOREMAN	37	63.00	2,331.00
BR-UG-HOUR Underground Hours	35,5	34.38	1,220.49
SMS-COMPRSR-DAY Compressor - Day	4	200.00	800.00
DJR-SUP DRILLS, HOSES, CONSUMABLES	4	300.00	1,200.00
BR-MOTEL MOTEL/PER DIEM	14	105.09	1,470.00

Remit Singla Mine Services, LLC. Amount Subject to Sales Tax: Wires/ACH: U.S. Bank Amount Exemptifiem Sales Tax: P.Q. Box 809010. Subtotal:	0.00 7,021.49 7,021.49
Tax: Chicago, IL 69580-9010 Wire into: SWIFT#, BRBTUS33XXX Routing # 091000022 Acc# 104790508576 Total in USD:	0.00 7,021.49
Checks: Mail to 8995 Roswell Rd, Sandy Springs, GA 30350	· · ·

CaSeste212150202 Dobo302 997 FiledF06d002/27/1BnteEerde06d002/27/031 84361:59 air Exhibitiment P622966667



Strata Mine Services, LLC. a subsidiary of Strata Worldwide, LLC WORLDWIDE 8995 Roswell Road Sandy Springs, GA 30350

740.695.6880

811

To: Panther LLC (Speed Mine) Gary Creech Patriot Coal Corp - Speed Mine PO Box 66823 St Louis, MO 63166-6823

INVOICE

Invoice Number: SI13357

Invoice Date: 04/27/12

Page: 1

DATRICT COAL-SOCED

Ship To: Panther LLC (Speed Mine) Speed Mine Cabin Creek Road Dawes Hollow Dawes, WV 25054

Del. Ticket # Ship Via Ship Date Due Date Terms	04/23/12 05/27/12 Net 30 Days	Customer ID PATRIOT COAL-SPEED P.O. Number 552170-2210-0015 P.O. Date 04/23/12 Our Order No. SO3546 SalesPerson Wendell Bias Job # J3410
tem/Description	<u>אר</u>	Quantity Unit Price Total Price
FREIGHT		3 800.00 2,400.0

REIGHT FREIGHT

Remit Strata Mine Services, LLC. Wires/ACH: U.S. Bank P.O. Box 809010		
Wires/ACH: U.S. Bank P.O. Box 809010		
	Strala Mine Services, LLC. U.S. Bank	2,400.00

CaSeste2152150502 Dobc302 997 Filed F06 (00 21/27/18 nt elevelo 6 (00 21/27) 031 84361:59 air Elovicutment P@260f06367



Strata Mine Services, LLC. a subsidiary of Strata Worldwide, LLC 8995 Roswell Road Sandy Springs, GA 30350

740.695.6880

INVOICE

Invoice Number: Si13371

Invoice Date: 05/04/12

Page: 1

Ship To: Paniher LLC (Speed Mine) Speed Mine Cabin Creek Road Dawes Hollow Dawes, WV 25054

To: Panther LLC (Speed Mine) Gary Creech Patriot Coal Corp - Speed Mine PO Box 66823 St Louis, MO 63166-6823

Del. Ticket # Ship Via Ship Date Due Date Terms	04/23/12 06/03/12 Net 30 Days		P P O S	ustomer ID O. Number O. Date ur Order No. alesPerson ab #	5621 04/23 SO35	546 dell Blas	ED
tem/Descriptio	π	<u> </u>		Quant	ity	Unit Price	Total Price
BR-UG SUPER FOREMAN	2			34	4.5	63.00	2,173.50
BR-UG-HOUR Underground					33	34.38	1,134.54
SMS-COMPRS Compressor					4	200.00	800.00
DJR-SUP DRILLS, HOS	ses, consumables				4	300.00	1,200.00
BR-MOTEL MOTEL/PER	DIEM			· .	12	105.00	1,260.00
Wires/AUH:-	Sfala Mine Services, LLC. J.S. Bank - O. Box 809010 Chicego, IL 60580-9010 fo: SWIFT # BRBTUS33XXX	Routing # 091000		inount Exer	net fro	to Sales Tax: Im Sales Tax: Subtotal: Tax: Total in USD:	0.00 6,558,04 6,558,04 0,00 6,558,04
Chiecks: 1	Mail to: 8995 Roswell Rd, Sa	ndy Springs, CA 3	0350				

Bill

CaSeste2152150502 Dobc302 997 Filed F06 (00 21/27/18 nt elevelo 6 (00 21/27) 031 84361:59 air Elovicutment P@28066667



Strata Mine Services, LLC. a subsidiary of Strata Worldwide, LLC 8995 Roswell Road Sandy Springs, GA 30350

740.695.6880

INVOICE

Invoice Number: SI13436

Invoice Date: 05/11/12

Page: 1

Ship To: Paniher LLC (Speed Mine) Speed Mine Cabin Creek Road Dawas Hollow Dawes, WV 25054

B[1] To: Panther LLC (Speed Mine) Gary Creech Patriot Coal Corp - Speed Mine PO Box 66823 St Louis, MO 63165-6823

Del. Ticket # Ship Via		Customer ID P.O. Number	PATRIOT COAL-SPEED 552170-2210-0016
Ship Date	04/23/12	P.O. Date	04/23/12
Due Date	08/10/12	Our Order No.	SO3546
Terms	Net 30 Days	SalesPerson Job #	Wendell Bias J3410

item/Description	Quantity	Unit Price	Total Price
LBR-UG SUPER FOREMAN	40	63.00	2,520.00
BR-UG SUPER FOREMAN OT	6.5	94.50	614.25
LBR-UG-HOUR Underground Hours	40	34.38	1,375.20
LBR-UG-HOUR Underground Hours OT	13	51.57	670.41
SMS-COMPRSR-DAY Compressor - Day	5	200.00	1,000.00
DJR-SUP DRILLS, HOSES, CONSUMABLES	5	300.00	1,590.00
LBR-MOTEL MOTEL/PER DIEM	13	105.00	1,365.00

Reimit Wires/ACH: Wire	Strata Mine Services, LLC. U.S. Bank P.O. Box 809010 Chicago, IL 50580-9010 Info: SWIFT #: BRBTUS33XXX Routing # 091000022 Acc# 104790508576	0,00 9,044.88 9,044.86 0,09 9,044.85
Checks:	Mail to: 8995 Roswell Rd, Sandy Springs, GA 30350	

CaSaste212150202 Dol20202997 Filed F08 (D02/27/1Bnte Earle 08 (D02/27/031 843 61:59 air Elaboricult ment Pg 28 2 fo6 6 5 7



RATA WORLDWIDE Strata Mine Services, LLC. a subsidiary of Strata Worldwide, LLC 8995 Roswell Road Sandy Springs, GA 30350

740.695.6880

To: Panther LLC (Speed Mine) Gary Creech Patriot Coal Corp - Speed Mine

St Louis, MO 63166-6823

PO Box 66823

INVOICE

Invoice Number: SI13505

Invoice Date: 05/18/12

Page: 1

Ship To: Panther LLC (Speed Mine) Speed Mine Cabin Creek Road Dawes Hollow Dawes, WV 25054

Del. Ticket # Ship Via Ship Date Due Date Terms	04/23/12 06/17/12 Net 30 Days	P.O. Number P.O. Date Our Order No.	PATRIOT COAL-SPEED 562170-2210-0015 04/23/12 SO3546 Wendell Blas J3410
---	-------------------------------------	---	---

tem/Description	Quantity	Unit Price	Total Price
BR-UG SUPER FOREMAN	28.5	63.00	1,795.50
BR-UG-HOUR Underground Hours	54	34.38	1,855.52
SMS-COMPRSR-DAY Compressor - Day	3	200.00	600.00
DJR-SUP DRILLS, HOSES, CONSUMABLES	3	300.00	900.00
BR-MOTEL	8	105.00	840.00

MOTEL/PER DIEM

Remit. Wres/ACH: U.S. Bank P.O. Box 809010	Amount Subje Amount Exempt 1	ct to Sales Tax: rom Sales Tax; Subtotal:	0.00 5,992.02 5,992.02
Chicago, IL 60680-9010 Wre Info: SWIFT # BRBTUS33XXX Routing # 99100 Checks, Mail to: 8995 Roswell Rd, Sandy Springs; CA		Total in USD:	0.00 5,992,02

Bill

CaSaste212150202 Dol20202997 Filed F08 (D02/27/1Bnte Earle 08 (D02/27/031 843 61:59 air Exploid internet Pg 23 3 fo6 3 7



Strata Mine Services, LLC. a subsidiary of Strata Worldwide, LLC 8995 Roswell Road Sandy Springs, GA 30350

740.695.6880

INVOICE

Invoice Number: SI13598

Invoice Date: 05/31/12

Page: 1

Ship To: Panther LLC (Speed Mine) Speed Mine Cabin Creek Road Dawes Hollow Dawes, WV 25054

Bill To: Panther LLC (Speed Mine) Gary Creech Patriot Coal Corp - Speed Mine PO Box 66823 St Louis, MO 63166-6823

)T COAL-SPEED 2210-0015 2 3 1 Bizs	
-221(2 i	20015

em/Description		Quantity	Unit Price	Total Price
REIGHT FREIGHT		1	200.00	200.00
t.				
· · · · · · · · · · · · · · · · · · ·				
temit Wires/ACH: U.S. Bank R.O. Box 609910 Chicago, IL 69580-9010		Amount Subject Amount Exempt fro	to Salas Tax: m Salas Tax: Subtoful: Tax:	0.00 200.00 200.00 0.00
Wire Info: SWIFT # BRBTUS33XXX Rout	ıg # 091000022 Acci	104790508576	Total In USD:	200.00
Checks: Mail to: 8995 Roswell/Rd, Sandy Sp	orings, GA 30350		÷ ,	

CaSaste212150202 Dol20202997 Filed F08 (D02/27/1Bnte Ended 8 (D02/27/031 8 43 61:59 air Exploid utment Pg & CaSaste212150202 Dol20202997 Filed F08 (D02/27/1Bnte Ended 8 (D02/27/1031 8 43 61:59 air Exploid utment Pg & CaSaste212150202 Dol20202997 Filed F08 (D02/27/1Bnte Ended 8 (D02/27/1031 8 43 61:59 air Exploid utment Pg & CaSaste212150202 Dol20202997 Filed F08 (D02/27/1Bnte Ended 8 (D02/27/1031 8 43 61:59 air Exploid utment Pg & CaSaste212150202 Dol20202997 Filed F08 (D02/27/1Bnte Ended 8 (D02/27/1031 8 43 61:59 air Exploid utment Pg & CaSaste212150202 Dol20202997 Filed F08 (D02/27/1Bnte Ended 8 (D02/27/1031 8 43 61:59 air Exploid utment Pg & CaSaste2121502 Dol20202997 Filed F08 (D02/27/1Bnte Ended 8 (D02/27/1031 8 43 61:59 air Exploid utment Pg & CaSaste2121502 Dol20202997 Filed F08 (D02/27/1Bnte Ended 8 (D02/27/1Bnte 8 (D0



Strata Mine Services, LLC. a subsidiary of Strata Worldwide, LLC 8995 Roswell Road Sandy Springs, GA 30350

740.695.6880

INVOICE

Involce Number: SI13615

Invoice Date: 06/01/12

Page: 1

Ship To: Panther LLC (Speed Mine) Speed Mine Cabin Creek Road Dawes Hollow Dawes, WV 25054

Bill To: Fanther LLC (Speed Mine) Gary Creech Patriot Coal Corp - Speed Mine FO Box 66823 St Louis, MO 63166-6823

Del. Ticket # Ship Via Ship Date 04/23/12 Due Date 07/01/12 Terms Net 30 Days	P.O. Number 56 P.O. Date 04 Our Order No. SC SalesPerson W	ATRIOT COAL-SPEED 52170-2210-0015 1/23/12 03546 /endell Blas 3410
---	---	--

tem/Description	Quantity	Unit Price	Total Price
BR-UG SUPER FOREMAN	49.5	63.00	3,118.50
BR-UG-HOUR Underground Hours	67	34.38	2,303.46
BR-MOTEL MOTEL/PER DIEM	16	105.00	1,680.00

mit State Mine Salation 11.5	Africant Subject to Sales Tax:	0.00
mit Ires/ACH: U;S: Bank	Amount Exempt from Sales Tax:	7,101.96
R:0: Box 889010	Subtotal:	7,101.98
Chicago, IL 60680-9010	Tax:	0.00
Wire Info: SWIFT# BRBTUS33XXX Routing # 09100002	2 Act# 104790508576 Total In USD:	7,101.96
	•	•
ecks: Mail to: 8895 Roswell Rd; Sandy Springs, GA 30	350	

CaSeste212150202 Dobo302 997 FiledF06d002/27/1BnteEerde06d002/27/031 84361:59 air Exhibitiment P63566667



Strata Mine Services, LLC. a subsidiary of Strata Worldwide, LLC 8995 Roswell Road Sandy Springs, GA 30350

740.695.6880

Biil

To: Panther LLC (Speed Mine) Gary Creech Patriot Coal Corp - Speed Mine PO Box 66823 St Louis, MO 63166-6823

INVOICE

Invoice Number: SI13653

Invoice Date: 05/08/12

Page: 1

Ship To: Panther LLC (Speed Mine) Speed Mine Cabin Creek Road Dawes Hollow Dawes, WV 25054

Del. Ticket # Ship Via Ship Date Due Date Terms	04/23/12 07/08/12 Net 30 Days	Customer ID PATRIOT COAL-SPEED P.O. Number 516128-2210 P.O. Date 04/23/12 Our Order No. SO3545 SalesPerson Wendell Blas Job # J3410				
tem/Description		Quant	ity	Unit Price	Total Price	
			19	63.00	1,197.00	

BR-UG SUPER FOREMAN	19	63.00	1,197.00
BR-UG-HOUR Underground Hours	36	34,38	1,237.68
SMS-COMPRSR-DAY Compressor - Day W/END 08/02	4	200.00	800.00
SMS-COMPRSR-DAY Compressor - Day W/END 06/09	2	200.00	400.00
DJR-SUP DRILLS, HOSES, CONSUMABLES	4	300.00	1,200.00
W/END 06/02 DJR-SUP DRILLS, HOSES, CONSUMABLES	2	300.00	600.00
W/END 06/09 LBR-MOTEL MOTEL/PER DIEM	9	105.00	945.00
DJR-SUP BILLABLE PRODUCTION SUPPLIES	2	300.00	600.00
	Amount Subject to	Series Jaw	0.00
Rémit Strata Mine Services 11+C. Wires/ACH: U.S. Bank P.O. Box 609010 Chicago, IL-50550-9010	Amount Exempt from	i Sales Jax: Subtotal: Tax:	6,979,68 6,979,68 0.00
Wire Info: SWIFT # BRBTUS33XXX Routing # 09100	022 Acc# 104790508576	otal in USD:	6,979.68

Checks: Mall to: 8995 Roswell Rd, Sandy Springs, GA 30350.

CaSeste215150502 Dd20302997 Filed F08 dD02/27/1Bnte Ended 8 dD02/27/03184361:58 air Eldoicuitment Pg g 26 fo6 6 7



Sirata Mine Services, LLC. a subsidiary of Strata Worldwide, LLC 8995 Roswell Road Sandy Springs, GA 30350

740,695,6880

Bill

To: Panther LLC (Speed Mine) Gary Creech Patriot Coal Corp - Speed Mine PO Box 66823 St Louis, MO 63166-8823

INVOICE

Involce Number: SI13860

Involce Date: 06/08/12

Page: 1

Ship To: Panther LLC (Spaed Mine) Speed Mine Cabin Creek Road Dawes Hollow Dawes, WV 25054

PATRIOT COAL-SPEED Customer ID Del. Ticket# 616128-2210 P.O. Number Ship Via 04/23/12 P.O. Date Ship Date 04/28/12 Our Order No. SO3546 07/08/12 Due Date SalesPerson Wendell Bias Net 30 Days Terms J3410 Job# **Total Price** Quantity Unit Price tem/Description 1,200.00 1,200.00 1 REIGHT FREIGHT

Amount Subject to Sales Tax: Remit Wires/ACH: U.S. Bank 1,200.00 Amount Exempt from Sales Tax: 1,200.00 Subtotal: P.O. Box 809010 Tax: 0.00 Chicago, IL 60680-9010 Total In USD: 1,200.00 Wire Info: SWIFT # BRBTUS33XXX Routing #091000022 Acr# 104790508576 - Mail to: 8995 Roswell Rd, Sandy Springs, GA 30350 Checksi

09/CE22este215450503939600203997开ilecF06c002/2序/1BenteEctede06c002/27/03184361:5時為14EBloidedument P仔G3766637

Notice of Mechanic's Lien

To: Shonk Land Company, LLC John J. Shonk Building 194 Summers Street Charleston, WV 25301

> Payne-Gallatin Company 300 Capitol Street, Suite 1503 Charleston, WV 25301

> Kanawha Eagle Coal, LLC 500 Lec Street, East, Suite 202 Charleston, WV 25301

> Panther LLC 500 Lec Street, East, Suite 202 Charleston, WV 25301

Patriot Coal Corporation 12312 Olive Blvd., Suite 400 St. Louis, MO 63141

You will please take notice that the undersigned, Strata Mine Services, LLC, a subsidiary of Strata Worldwide, LLC, 67925 Bay Benry Drive, Saint Clairsville, Ohio 43950, a Georgia corporation, has furnished work and materials to you, by and through your agent, Panther LLC, which is a subsidiary of Patriot Coal Corporation, for use in *inter alia*, the erection, construction and improvement of your real property and related facilities, known as the following; Panther LLC Speed Mine, Mine No. 2/Panther Preparation Plant, Dry Branch, Cabin Creek Magisterial District, Kanawha County and Sherman Magisterial District, Boone County, West Virginia, and more particularly described in Exhibit A, attached hereto, and the said work and materials were of the nature and were furnished on the dates and in the quantities and at the price as shown in the following invoices, attached hereto as Exhibit B.

You are further notified that the undersigned has not been paid the sum of \$51,279.67, exclusive of finance charges, and that it claims a lien upon your

Doc ID: 001582040031 Type: LIE Recorded: 09/11/2012 at 03:14:56 PM Fee Amt: \$39.00 Page 1 of 31 Boone County Clerk Gary W. Williams County Clerk **№537-567** вк (б

CaSaste212150202 Dol20202997 Filed F08 dD02/27/1Bnte Ended 8 dD02/27/03184361:58 air Elaboricultment Pg & & & fo6 6 5 7

interest in the said lots or tracts of land and upon the buildings, structures and improvements thereon, to secure the payment of said sum.

STRATA MINE SERVICES, LLC

By:

herry Sutton

Gérry Sutton, Accounting Asst., Finance Department, Strata Mine Services, LLC

State of Ohio,

County of <u>BELMONT</u>;

Ms. Gerry Sutton, being first duly sworn, upon her oath says that the statements in the foregoing Notice of Mechanic's Lien contained herein are true, as she verily believes.

Gerry Sutton

Accounting Assistant, Finance Department, Strata Mine Services, LLC

Taken, subscribed and sworn to before me this $/b^{\mathcal{Y}^{\mathcal{K}}}$ day of September, 2012.

11/an 13, 20 My commission expires: CY ELAINE EVERLY Notary Public laine and for the State of Ohio My Commission Expires May 13, 2017 Notary Public

Exhibit A

Please see Permit Details, attached hereto, setting forth the permit information issued to Panther LLC, and more particularly describing Mine No. 2 and the Panther Preparation Plant, which are 1.20 miles south of Dry Branch, in the Cabin Creek Magisterial District of Kanawha County, West Virginia, and the Sherman Magisterial District in Boone County, West Virginia, as well as attachment 1, MR-17 Application for Permit Renewal Article 3 Permit No. U0-39100.

Page 1 of 4

Permit Details

[ⁱ	(1) Permit							
PERMIT	TEE		PA	PANTHER LLC				
DEP OF	FICE		ON	OMR				
PERMIT	ID		UO	39100		· · · · · · · · · · · · · · · · · · ·		
ISSUE D	ATE		03/	/01/79				
EXPIRA	TION DATE		04/	07/13				
FACILIT	Y NAME	· ·	Mi	ne No. 2/Panther Pr	eparation P	lant		
ORIGINA	LACRES		9					
DISTUR	BED ACRES	;	76.	0700				
RECLAI	MED ACRES	;						
CURREN	NT ACRES		11	5.61				
			(1)	Permit Status	;			
OPEN/C	LOSED			0				
STATUS				AM-Active, Moving	Coal			
		(5	2)	Permit Activit	es			
OFFICE	ACRES ADDED	ACRES DELETE		MILESTONE	DATE	COMMENT		
OMR	0	0		Renewal Letter	09/02/97	PRINTED RENEWAL LETTER		
OMR	0	0		Revision	01/16/98	Permit Revised-6		
OMR	4.4	0		Incidental Boundary Revision	06/03/98	Incidental Boundary Revision-6		
OMR	0	0		Revision	08/31/98	Permit Revised-7		
OMR	0	0		Renewal	08/31/98	Permit Renewed-1		
OMR	0	0		Revision	01/04/99	Permit Revised-8		
OMR	3.6	0		Incidental Boundary Revision	01/04/99	Incidental Boundary Revision-8		
OMR	0	0		Inactive Status	11/03/99	Inactive-1		
OMR	0	0		Operator Assignment	05/03/00	Op Asgn - Appalachian Eagle, Inc.		
OMR	1.57	0.74		Incidental Boundary Revision	07/12/00	Incidental Boundary Revision-9		
OMR	1.84	0		Incidental Boundary Revision	09/22/00	Incidental Boundary Revision-10		
OMR	0	0		Revision	04/11/01	Permit Revised-12		
				Incidental				

Ľ

Page 2 of 4

OMR	4.9	0	Boundary Revision	04/24/01	Incidental Boundary Revision-11
OMR	8.1	0	Incidental Boundary Revision	04/24/01	Incidental Boundary Revision-12
OMR	0	0	Revision	06/14/01	Permit Revised-13
OMR	0	0	Revision	07/19/01	Permit Revised-15
OMR	0	0	Revision	07/23/01	Permit Revised-9
OMR	0	0	Operator Assignment	07/26/01	Op Asgn - Speed Mining, Inc.
OMR	5.48	o	Incidental Boundary Revision	09/10/01	Incidental Boundary Revision-13
OMR	0	0	Revision	11/19/01	Permit Revised-14
OMR	0	0	Revision	01/09/02	Permit Revised-10
omr	15.58	0	Incidental Boundary Revision	05/29/02	Incidental Boundary Revision-14
OMR	0	0	Renewal Letter	10/10/02	Printed Renewal Letter
OMR	0.55	0	Incidental Boundary Revision	01/21/03	Incidental Boundary Revision-15
OMR	0	0	Revision	02/03/03	Permit Revised-17
OMR	4.54	0	Incidental Boundary Revision	02/11/03	Incidental Boundary Revision-16
OMR	12.64	0	Incidental Boundary Revision	04/10/03	Incidental Boundary Revision-17
OMR	0	0	Revision	05/15/03	Permit Revised-18
OMR	0	0	Revision	05/15/03	Permit Revised-19
OMR	0	0	Renewal	08/13/03	Permit Renewed-2
OMR	3	0	Incidental Boundary Revision	01/28/04	Incidental Boundary Revision-18
OMR	17.84	0	Incidental Boundary Revision	02/24/04	Incidental Boundary Revision-19
OMR	0.4	0.4	Incidental Boundary Revision	05/10/04	Incidental Boundary Revision-20
OMR	0	0	Revision	12/10/04	Permit Revised-20
OMR	0	0	Permit Transfer	01/12/05	Transfer - Panther Lic
OMR	0	0	Revision	02/17/05	Permit Revised-21
			Incidental		Incidental Boundary

https://apps.dep.wv.gov/WebApp/_dep/search/Permits/OMR/Permit_details.cfm?permit_id... 8/29/2012

P638266667

Page 3 of 4

OMR	13.45	13.45		undary vision	05/10/05	Revision-21	
OMR	6.72	6.72	Bo	cidental undary evision	06/06/06	Incidental Boundary Revision	
OMR	0	0		tivated Inactive	08/01/06	Inactive Status Expired - 05/12/2002	
OMR	0	0	Re	vision	02/01/07	Permit Revised	
OMR	0	0	Re	enewal Letter	02/01/08	PRINTED RENEWAL LETTER	
OMR	0	0	Re	enewal Letter	02/01/08	PRINTED RENEWAL LETTER	
OMR	0	0	Re	enewal	07/30/08	Permit Renewed	
OMR	2.1	2.1	Bo	cidental oundary evision	07/30/08	Incidental Boundary Revision	
OMR	8,5	8.5	Bo	cidental oundary evision	02/02/09	Incidental Boundary Revision	
OMR	0	0	Re	evision	02/03/09	Permit Revised	
OMR	0	0		perator signment	06/16/09	Op Asgn - Speed Mining Llc	
OMR	0	0		perator signment	06/16/09	Op Asgn - Coal Clean Llc	
OMR	0	0	Re	evision	10/07/09	Permit Revised	
OMR	0.7	0.7	Bo	cidental oundary evision	11/04/09	Incidental Boundary Revision	
OMR	0	0	R	evision	05/17/10	Permit Revised	
OMR	0.97	o	Bo	cidental oundary evision	05/12/11	Incidental Boundary Revision	
			(1)	Variances			
Permit	Variance		With	in 100 feet of a	stream		
			(1) C	ounty / Qua	ad		
County	: Kanawha			Quad: CEDAR	GROVE		
		(2	1) Ins	spectable U	Inits		
INSPE	CTABLE U	NIT CODE			TYPE	· · · · · · · · · · · · · · · · · · ·	
ENTIR	E			Surface Coa	al Mine		
010				Water Outfall			
012.				Water Outfall			
014					Water Outfall		
013				· · ·	Water Outfall		
016					Water Outfa	NI	

P639366667

Page 4 of 4

015	Water Outfall			
017	Water Outfail			
018		Water Outfall		
002		Water Outfail		
019		Water Outfall		
022		Water Outfall		
001		Water Outfall		
004		Water Outfall		
003		Water Outfall		
005		Water Outfall		
007		Water Outfall		
006		Water Outfall		
008		Water Outfall		
01		Water Outfall		
009		Water Outfall		
(1) P	Permit Geogr	raphy		
INSPECTABLE UNIT CODE:	ENTIRE		Show Map	
MAGISTERIAL DIST:	CABIN CRI	EEK		
NEAREST POST OFFICE: DR		ICH		
LATITUDE:	38° 9'51.00	00"		
LONGITUDE: 81° 28'		00"		
COUNTY:	Kanawha			
USWRC WATERSHED:	Upper Kan	Upper Kanawha River		
SCS WATERSHED:	Cabin Cree	Cabin Creek		

Click here to see Inspection Details

<u>Click here to see Violation Details</u>

https://apps.dep.wv.gov/WebApp/_dep/search/Permits/OMR/Permit_details.cfm?permit_id... 8/29/2012

ŝ

Pg4466667

Page 1 of 2

Permit Details

(1) Permit								
PERMIT	PERMITTEE					PANTHER LLC		
DEP OFF	FICE		<u> </u>	0	OMR			
PERMIT	ID			0	011283	····		
ISSUE D	ATE			08	3/11/83			
EXPIRAT	ION DATE			08	3/11/13			
FACILIT	YNAME							
ORIGINA	L ACRES			14	1.98			
DISTUR	BED ACRES			16	6.6800			
RECLAIN	MED ACRES							
CURREN	IT ACRES			16	68			
		(1)	Perm	iit Statu	IS			
OPEN/C	LOSED		0					
STATUS			AM-Ac	tive, Movir	ng Coal			
		(1) Perm	it Act	tivities /	Allowed			
	ACT	VITY		BEG	IN DATE	END DATE		
Preparati	ion Plant - Ol	her	08/11/1993					
		(16)	Perm	it Activi	ties			
OFFICE	ACRES ADDED	ACRES DELETED	MIL	ESTONE	DATE	COMMENT		
OMR	0	0	Revok	e Permit	10/08/91	Converted from forfeited bonds		
OMR	0	0	Reinst	tated	09/04/92	Conv from forfeiture lifted		
OMR	0	0	Reins	ated	09/04/92	Forfeiture Lifted		
OMR	0	0	Renev	val Letter	01/05/98	PRINTED RENEWAL		
OMR	0	0	Renev	val	09/02/98	Permit Renewed-1		
OMR	0	0	Inactive Statu		11/03/99	Inactive-1		
OMR	0	0	Renev	wal Letter	02/10/03	PRINTED RENEWAL LETTER		
OMR	0	0	Revision		07/14/03	Permit Revised-2		
OMR	0	0	Renewal		08/21/03	Permit Renewed-2		
OMR	0	0	Permit Trans		01/12/05	Transfer - Panther Lic		
OMR	0	0	Activated Ina Permit		^e 08/01/06	Inactive Status Expired - 05/12/2002		
OMR	0	0	Revis	ion	04/02/07	Permit Revised		
						PRINTED RENEWAL		

https://apps.dep.wv.gov/WebApp/_dep/search/Permits/OMR/Permit_details.cfm?permit_id... 8/29/2012

Pg 445 fo 667

Page 2 of 2

OMR	0	0	Renewal Letter	02/01/08	LETTER		
OMR	0	0	Renewal Letter		PRINTED RENEWAL LETTER		
OMR	0	0	Renewal	07/21/08	Permit Renewed		
OMR	0	0	Operator Assignment	06/16/09	Op Asgn - Coal Clean Lic		
		((1) County / Q	uad			
County:	Kanawha		Quad: CEDA	RGROVE			
		(10)) Inspectable	Units			
INSPE	CTABLE UNI	T CODE	··- ·	TYPE			
001				Dam			
ENTIR				Surface Coa	I Mine		
003				Water Outfa	Water Outfall		
007				Water Outfall			
005				Water Outfall			
008				Water Outfall			
006				Water Outfall			
002	-			Water Outfall			
001				Water Outfall			
004				Water Outfall			
		(1)) Permit Geog	raphy	н. С. С. С		
INSPE	CTABLE UNI	T CODE:	ENTIRE		Show Map		
MAGISTERIAL DIST:			CABIN CR	CABIN CREEK			
NEAREST POST OFFICE:			DRY BRAN	DRY BRANCH			
LATITUDE:			38° 10'24.0	38° 10'24.0000"			
LONGITUDE:			81° 27'53.0	81° 27'53.0000"			
COUNTY:			Kanawha	Kanawha			
USWR	C WATERSH	ED:	Upper Kan	Upper Kanawha River			
SCS W	IATERSHED:		Cabin Cree	ek			

Click here to see Inspection Details

Click here to see Violation Details

~

Page 1 of 3

Permit Details

(1) Permit								
PERMIT	PERMITTEE					PANTHER LLC		
DEP OFFICE					OMR			
PERMIT	ID				0000	0282		
ISSUE D	ATE				01/06	6/82		
EXPIRA	TION DATE				01/2	7/14		
FACILIT	Y NAME							
ORIGINA	AL ACRES				30.13	3		
DISTUR	BED ACRES				121.(0600		
RECLAI	MED ACRES) 					· · · · · · · · · · · · · · · · · · ·	
CURREN	NT ACRES				147.4	49		
		(1))Pern	nit Sta	itus			
OPEN/C	LOSED		0					
STATUS			AM-A	ctive, Mo	oving (Coal		
		(1) Perm	it Ac	tivitie	s All	lowed		
	ACTI	VITY		BEGIN DATE		END DATE		
Refuse E	Disposal - Ott	ner	01/27/1993					
		(25)	Perm	it Act	ivitie	es		
OFFICE	ACRES ADDED	ACRES DELETED	M	LESTON	IE	DATE	COMMENT	
OMR	0	0	Revol	e Permi	t	10/08/91	Converted from forfeited bonds	
OMR	0	0	Reins	tated		09/04/92	Conv from forfeiture lifted	
OMR	0	0	Reins	tated		09/04/92	Forfeiture Lifted	
OMR	6.73	0	Incide Bound Revis	lary		07/17/97	Incidental Boundary Revision-5	
OMR	3.9	0	Incidental Boundary Revision			05/19 / 98	Incidental Boundary Revision-7	
OMR	0	0	Renewal Lette		: ۲	06/01/98	PRINTED RENEWAL LETTER	
OMR	0	0	Renewal			09/02/98	Permit Renewed-1	
OMR	4	o	Incidental Boundary Revision			05/06/99	Incidental Boundary Revision-8	
OMR	0	0	Inacti	ve Statu	s	11/03/99	Inactive-1	
OMR	1.3	1.3	Incidental Boundary			02/25/00	Incidental Boundary Revision-9	

Pg43706667

Page 2 of 3

	1	I I	I		·	
		_	Revision			
OMR	0.45	0	Incidental Boundary Revision	11/08/00	Incidental Boundary Revision-10	
OMR	67.05	0	incidental Boundary Revision	11/15/01	Incidental Boundary Revision-11	
OMR	0	0	Renewal Letter	07/09/03	PRINTED RENEWAL LETTER	
OMR	4.73	0	Incidental Boundary Revision	01/28/04	incidental Boundary Revision-12	
OMR	0	0	Renewal	04/01/04	Permit Renewed-2	
omr	2.83	0	Incidental Boundary Revision	05/06/04	Incidental Boundary Revision-13	
OMR	0	0	Revision	06/11/04	Permit Revised-5	
OMR	0	0	DAM Certificate Issued	07/16/04	DAM Inspectable Unit Added-2	
OMR	0	0	Revision	09/21/04	Permit Revised-6	
OMR	0	0	Permit Transfer	01/12/05	Transfer - Panther Lic	
OMR	0	0	Activated Inactive Permit	08/01/06	Inactive Status Expired - 05/12/2002	
OMR	0	0	Revision	04/21/08	Permit Revised	
OMR	0	0	Renewal	07/08/08	Permit Renewed	
OMR	0	0	Operator Assignment	06/16/09	Op Asgn - Coal Clean Llc	
OMR	23.6	D	incidental Boundary Revision	06/22/10	Incidental Boundary Revision	
			(1) Variances			
Permit '	Variance		Within 100 feet of a			
			(1) County / Qua			
County	: Kanawha		Quad: CEDAR	GROVE		
		(9) Inspectable U	nits	· · · · ·	
INSPE	CTABLE U	NIT CODE	:	TYPE		
001				Dam		
ENTIR				Surface Coal Mine		
REFUS	SE			Valley Fill		
007				Water Outfall		
006				Water Outfail		
001			·····	Water Outfa	ŧI	

Pg44866667

Page 3 of 3

003	Water Outfall	
002	Water Outfall	, ,
005	Water Outfall	
(1) F	Permit Geography	
INSPECTABLE UNIT CODE:	ENTIRE	Show Map
MAGISTERIAL DIST:	CABIN CREEK	
NEAREST POST OFFICE:	DRY BRANCH	
LATITUDE:	38° 9'47.0000"	
LONGITUDE:	81° 28'7.0000"	
COUNTY:	Kanawha	
USWRC WATERSHED:	Upper Kanawha River	
SCS WATERSHED:	Cabin Creek	

Click here to see inspection Details

Click here to see Violation Details

CaSaste2152150502 Dol20302997 Filed F08 (2002/27/1Bnte Ended 8 (2002/27/03184361:59) air Elevicitiment Pg 4 39 566 667

Alliance Consulting, Inc. Engineers • Constructors • Scientists

MR-17 APPLICATION FOR PERMIT RENEWAL ARTICLE 3 PERMIT NO. UO-391

MINE NO. 2 AND PANTHER PREPARATION PLANT CABIN CREEK, KANAWHA COUNTY, WEST VIRGINIA

Prepared for

P-G & H, INC. BECKLEY, WEST VIRGINIA

ALLIANCE PROJECT NO. B02-442-388 DECEMBER 2002

Beckley, WV

Raleigh County Airport Industrial Park 124 Philpott Lane Beaver, WV 25813-9502 Telephone: (304) 255-0491 Bristol, VA

ORIGINAL

111 Piedmont Avenue P.O. Box 939 Bristol, VA 24201 Telephone: (549) 466-2710

CaSeste2152150502 Dd20302997 Filed F08 dD02/27/1Bnte Ended 8 dD02/27/031 8 43 61:59 air Exploid utment Pg 4 50 fo6 37

3

CORRECTION DATE 3/5/03

JWB

CORRECTION NO.

MR-17-B

RENEWAL ADVERTISEMENT

Ī	INSTRUCTIONS			
	This advertisement is for a renewal application for a Chapter 22A, Article 3 permit.	Ad will be published once a week for four successive weeks with six full days between publication.		
	Initial Date of Publication 3/15/03	Final Date of Publication <u>4/5/0</u> 3		

ADVERTISEMENT

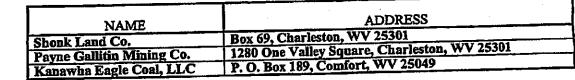
Notice is hereby given that <u>P-G & H. Inc., 430 Harper Park Drive, Becklev, WV 25801</u> (Permittee Name and Business Street Address) has a permit on file with the Department of Environmental Protection (DEP) for the surface mining of approximately <u>81.16</u> acres and has submitted an application to the DEP, <u>116 Industrial Drive, Oak Hill, WV 25901</u> (Regional DEP Office Address), for renewal of Article 3 Permit Number <u>UO-391</u> to <u>operate a deep mine</u> (Surface/Tipple/Preparation Plant/Haulroad/Shop Area/Face Up Deep Mine) in the <u>No. 2 Gas (Peerless)</u> (Geological Title) seam of coal.

The operation is discharging into <u>Longbottom Creek of Cabin Creek</u> (Receiving Stream) of <u>the</u> <u>Kanawha River</u> (Major Subbasin) and is located <u>1.20</u> (miles), <u>south</u> (Direction) of <u>Dry Branch</u> (Nearest Post Office) in <u>Cabin Creek</u> District of <u>Kanawha</u> County and <u>Sherman</u> District of <u>Boone</u> County, Longitude <u>81</u> ° <u>28</u> ' <u>05</u> " and Latitude <u>38</u> ° <u>09</u> ' <u>51</u> " (Coordinates from USGS Topographic Map).

Surface of the area associated herewith is owned by:

NAME	ADDRESS
Shonk Land Co.	Box 69, Charleston, WV 25301
Payne Gallitin Mining Co.	1280 One Valley Square, Charleston, WV 25301
Kanawha Eagle Coal, LLC	P. O. Box 189, Comfort, WV 25049

*and the mineral associated herewith is owned by:



Pg g 3 0 f 0 6 3 7

PAGE NO. CORRECTION NO. CORRECTION DATE 3

TNB

MR-17-B Page 2

Surface of the area within 100 feet of the permit area is owned by:

NAME	ADDRESS
Shonk Land Co.	Box 69, Charleston, WV 25301
Payne Gallitin Mining Co.	1280 One Valley Square, Charleston, WV 25301 P. O. Box 189, Comfort, WV 25049
Kanawha Eagle Coal, LLC	P. U. BOX 189, Comfort, WY 23049

*and the mineral within 100 feet of the permit area is owned by:

NAME	ADDRESS
Shonk Land Co.	Box 69, Charleston, WV 25301 1280 One Valley Square, Charleston, WV 25301
Payne Gallitin Mining Co. Kanawha Eagle Coal, LLC	P. O. Box 189, Comfort, WV 25049

Written comments and/or requests for an informal conference of the permit renewal application shall identify the applicant and application number and will be received by the Permit Supervisor at the DEP address above until 5/5/03, or thirty (30) days from date of final **publication**. A copy of the application will be available for review until $\frac{5}{5}$ or thirty (30) days from date of final publication in the DEP Regional Office located at the address above AND in the Kanawha and Boone Counties Clerk's Office during normal business hours.

DEP Telephone No. 304-465-1911

Permit No. UO-391

*These items are to be completed only for operations involving mineral removal.

Include location map in accordance with 38-2-3.2(b)(2)

Ca Seste 2152150502 D d D d D d D 0302997 Hile CF 06 d D 02/27/1 B nt e Eerde 06 d D 02/27/03184361:59 a ir E D o icuiment P g 452 f 06 537

بم ا	who are the second s	Daeusan
Q	103 ADDI ICATIONI EOD DEDMIT DENE	CT25,0007 0 0 00003
ፍ	STATE OF WEST VIRCINIA	PAGE NO.
215	APPLICATION FOR PERMIT RENE C. No. C. No. C. No. C. No. C. No. C. APPLICATION FOR PERMIT RENE STATE OF WEST VIRGINIA DEPARTMENT OF ENVIRONMENTAL PROTECTION DIVISION OF MINING AND RECLAMATION	CORRECTION NO. $\frac{2}{CSH}$
X	R-17	Revised 02/14/03
Ex	piration Date Article 3: 4/7/03 Expiration Date Article 11/NPI	DES: 9/25/06
Ap	plicant Name: P-G & H, Inc. Article 3 Permi	t No: UO-391
200	(Applicant must be current permittee) SHA No: 46-05437 Article 11/NPDES No:	WR/68/0101
IVIC	SHA No: 40-05437 Article 11/NPDES No:	W V UU48101
Ar	ticle 3 Filing Fee: <u>\$2,000.00</u> Check No: <u>0069015942</u> FEIN:	RECEIVED
Ad	dress: 430 Harper Park Drive	AUG 0 5 2003
H		(304) 258-7418
(NO	TE: The applicant assumes responsibility for mail delivered to the business mailing address and will notify DI I release of permit.)	
Lo	cation of Operation:	· · · · · · · · · · · · · · · · · · ·
	callon of Operation.	
Co		Office:Dry Branch
	unty: Kanawha District: Cabin Creek Nearest Post (Office: Dry Branch
Ne	unty: Kanawha District: Cabin Creek Nearest Post (Office: Dry Branch Office: RECRIVED Office of Mining & Registry
Ne Ad	unty: Kanawha District: Cabin Creek Nearest Post (Mining & Realisme AUG 0 7 2003
Ne Ad	unty: <u>Kanawha</u> District: <u>Cabin Creek</u> Nearest Post (arest Public Service District (PSD): <u>Cheylan Public Service District</u> dress: <u>P. O. Box Box 8</u>	Mining & Realisme AUG 0 7 2003
Ne Ad Cit	unty: Kanawha District: Cabin Creek Nearest Post (Cabin Creek arest Public Service District (PSD): Cheylan Public Service District dress: P. O. Box Box 8 by: Cabin Creek State: WV Zip: 25035	Office: Dry Branch Omoo of Mining & Roaland AUG U 7 2003 OAK HILL
Ne Ad Cit	unty: Kanawha District: Cabin Creek Nearest Post (Casin Creek) arest Public Service District (PSD): Cheylan Public Service District Idress: P. O. Box Box 8 ty: Cabin Creek State: WV Zip: 25035 nd Information:	Office of Mining & Realism AUG 0 7 2003 OAK HILL
Ne Ad Cit	unty: Kanawha District: Cabin Creek Nearest Post (Cabin Creek arest Public Service District (PSD): Cheylan Public Service District dress: P. O. Box Box 8 by: Cabin Creek State: WV Zip: 25035 nd Information: 93.80 Disturbed Acres: strent Permitted Acres: 93.80 Disturbed Acres: 52 acs. (25220) Current Pend Amount	MECHIVAD Mining & Realing AUG 0 7 2003 OAK HILL 93.80
Ne Ad Cit Bo Cu Cu	unty: Kanawha District: Cabin Creek Nearest Post (Cabin Creek arest Public Service District (PSD): Cheylan Public Service District dress: P. O. Box Box 8 ty: Cabin Creek State: WV Zip: 25035 nd Information: rrent Permitted Acres: 93.80 Disturbed Acres:	Mining & Realism AUG 0 7 2003 OAK HILL 93.80
Ne Ad Cit Bo Cu Cu ()m	unty: Kanawha District: Cabin Creek Nearest Post C arest Public Service District (PSD): Cheylan Public Service District dress: P. O. Box Box 8 ty: Cabin Creek State: WV Zip: 25035 and Information: 1 arrent Permitted Acres: 93.80 Disturbed Acres: 52 acs. (25220) Current Bond Amount:	Mining & Realism AUG 0 7 2003 OAK HILL 93.80
Ne Ad Cit Bo Cu Cu ()m	unty: Kanawha District: Cabin Creek Nearest Post (Cabin Creek arest Public Service District (PSD): Cheylan Public Service District dress: P. O. Box Box 8 ty: Cabin Creek State: WV zip: 25035 nd Information: Information: arrent Permitted Acres: 93.80 Disturbed Acres: street Bond Rate/Acre: 52 acs. @ \$2520 Current Bond Amount: are than one bond complete "List of Bond Attachment" Current Bond Amount:	Mining & Realism AUG 0 7 2003 OAK HILL 93.80
Ne Ad Cit Bo Cu Cu () m At	unty: Kanawha District: Cabin Creek Nearest Post (Cabin Creek arest Public Service District (PSD): Cheylan Public Service District idress: P. O. Box Box 8 ty: Cabin Creek State: WV zip: 25035 and Information: Disturbed Acres: arrent Permitted Acres: 93.80 Disturbed Acres: arrent Bond Rate/Acre: 52 acs. @ \$2520 Current Bond Amount: are than one bond complete "List of Bond Attachment" Tachments:	отое об Міліля & Перішти АUG 0 7 2003 ОАК НІЦ 93.80 \$225,120.00
Ne Ad Cit Bo Cu Cu dfm Att	unty: Kanawha District: Cabin Creek Nearest Post (Cabin Creek arest Public Service District (PSD): Cheylan Public Service District idress: P. O. Box Box 8 ty: Cabin Creek State: WV zip: 25035 and Information: Disturbed Acres: 93.80 arrent Permitted Acres: 93.80 Disturbed Acres: rrent Bond Rate/Acre: 52 acs. @ \$2520 Current Bond Amount: ware than one bond complete "List of Bond Attachment" Current Bond Amount: tachments: Current Insurance Certificate Progress map(s) of same size and scale as proposal map indicating all permited and scale and scale as proposal map indit	отое об Міліля & Перішти АUG 0 7 2003 ОАК НІЦ 93.80 \$225,120.00
Ne Ad Cit Bo Cu Cu () m Att	unty: Kanawha District: Cabin Creek Nearest Post (Cabin Creek arest Public Service District (PSD): Cheylan Public Service District idress: P. O. Box Box 8 ty: Cabin Creek State: WV great State: WV Zip: 25035 nd Information:	Mac of Mining & Realered AUG 0 7 2003 OAK HILL 93.80 \$225,120.00
Ne Ad Cit Bo Cu Cu (/m Att X	unty: Kanawha District: Cabin Creek Nearest Post (Cabin Creek arest Public Service District (PSD): Cheylan Public Service District idress: P. O. Box Box 8 ty: Cabin Creek State: WV ty: Cabin Creek State: WV Zip: nd Information:	Mac of Mining & Realing AUG 0 7 2003 OAK HILL 93.80 \$225,120.00 nit revisions and ment Plan (if applicable)
Ne Ad Cit Bo Cu () m At X X X X	unty: Kanawha District: Cabin Creek Nearest Post (Cabin Creek arest Public Service District (PSD): Cheylan Public Service District idress: P. O. Box Box 8 ty: Cabin Creek State: WV Zip: 25035 and Information: arrent Permitted Acres: 93.80 Disturbed Acres: arrent Bond Rate/Acre: 52 acs. @ \$2520 Current Bond Amount: are than one bond complete "List of Bond Attachment" Current Bond Amount: tachments: Current Insurance Certificate Progress map(s) of same size and scale as proposal map indicating all permincidental boundary revisions Copy of Completed Sample Advertisement form Subsidence Control Plan, Updated Mine Development Map, and Abandom Article 3 Renewal Fee of \$2,000.00 (Fees are to be paid in form of Certified Check, Canada Care)	Mac of Mining & Realard AUG 0 7 2003 OAK HILL 93.80 \$225,120.00 nit revisions and ment Plan (if applicable)
Ne Ad Cit Bo Cu Um At X	unty: Kanawha District: Cabin Creek Nearest Post (Carest Public Service District arest Public Service District (PSD): Cheylan Public Service District idress: P. O. Box Box 8 ty: Cabin Creek State: WV Zip: 25035 nd Information:	Mac of Mining & Realern AUG 0 7 2003 OAK HILL 93.80 \$225,120.00 nit revisions and ment Plan (if applicable) shier's Check or Bank Money

CaSeste2152150502 Dobc302997 Hile F06d002/27/1Bnte Endel 6d002/27/03184361:59 air Elaloiduitment Pg 4536687

MR-17 page 2

PAGE NO. CORRECTION CORRECTION DATE . CSH

In accordance with 22-3-19 of the West Virginia Code, any valid permit issued pursuant to this article shall carry with it the right of successive renewal upon expiration with respect to areas within the boundaries of the existing permit.

In accordance with current rules and regulations, the following provisions have been complied with in making this request for renewal of the above-referenced surface mining permit:

- The terms and conditions of the preplan are being satisfactorily met. A.
- B. The operation is in compliance with the applicable environmental protection standards of the Act and the Rules and Regulations,
- Will not substantially jeopardize your continuing responsibility on existing permit areas. C.
- The performance bond and insurance policy for the operation will continue in effect. D,
- E. All required additional, revised, or updated information has been provided.

The information contained in this application is true and correct to the best of my knowledge and belief.

<u>8-4-03</u> Date


Charles rincipal Officer Signature

State of Merr VILLINA County of PALEI 6H

Taken, subscribed and sworn to before me the undersigned authority in my said county and state this 4π day of 2003 12050

My Commission Expires Core zone 17, 2011

NOTARY PUBLIC






Exhibit B

Said Strata Mine Services, LLC, Purchase Order No. 562170-2210-0015, dated April 13, 2012, and related invoices, and Purchase Order No. 616128-2210, dated May 4, 2012:

• Invoice No. SI13197, dated April 20, 2012;

• Invoice No. SI13258, dated April 27, 2012;

• Invoice No. SI13357, dated April 27, 2012;

• Invoice No. SI13371, dated May 4, 2012;

• Invoice No. SI13436, dated May 11, 2012;

• Invoice No. SI13506, dated May 18, 2012;

• Invoice No. SI13598, dated May 31, 2012;

• Invoice No. SI13615, dated June 1, 2012,

• Invoice No. SI13653, dated June 8, 2012; and,

• Invoice No. SI13860, dated June 8, 2012.

All of which include the contract price, payments thereon and amounts owed, affixed hereto.

CaSeste2152150202 Dobc302 997 File **F08** (b) 02/27/1BnteEende08 (b) 02/27/031 84361:59 air ED bibuitment P& 586 fo6 567

B521-565 (%	1 2 2 (96)	20-092 (202)	CK	INROCORNI	FROM: HOW
FAX NUNBER	НОИЕ	TELEP		HAKE	
MO.	SOUTACT LISTED BEL	S TO THE PURCHASH	HOITSBUD T	SEASE DIREC	9
68+897462	FIED FROX TIME TO CONDITIONS SET CONDITIONS SET COPT OF FREFAID	ИПРРІЧС КЕСЕТРІ АНИ Т ТО ТНЕ ТЕРРІ АНО 1004 2400 ТЕРРІ 2002 - La 2000 30 МІLL ВЕ НОВІ 2000 30 МІLL ВЕ НОВІ	CE 10 ZEFF Befligter IS SABTEC	AJ 40 JJI4 . JJI8 . A3090 324H31 WWW/14334 ITOM TUCHTI	LIKE, CHAKGE W FORTH ON FREIGHT
TNUCHA JATOT	NTIN REALIN R	G OUR PURCHASE ORDE	NINONS JUL	UANI IVAIS.	190 0929
t do t	30A9				
•	•				
		•			
			•		
	· · · · ·				
9		•			
	35 2	OF PURCHASE ORDER			
	7.8.2	ог рикснузе окоек 16 ос/16/2012 жиж		2	
0D*T	21////6 830		× BEGUIRED	08,087495	AB I H
	21////6 830	NI 04/16/2012 XWX SITE MATERIALS & LA SITE MAT	× BEGUIRED	0383080	1-1-08
D L	21////6 830	1 00/10/5015 AAA	× BEGUIRED		
UNIT PRICE	165 4/17/12 1908 TO BOLT	NI 04/16/2012 XWX SITE MATERIALS & LA SITE MAT	× BEGUIRED	0383080	1-1-08
UNIT PRICE	21////6 830	NI 04/16/2012 XWX SITE MATERIALS & LA SITE MAT	* BEGUIRED SERVICE ON SERVICE 45 SERVICE 45	0383080	NO. THE UNIT
IER TRUCK	J9902 (GOHTAK 2499) 1908 to Bolt 51/71/2 23	Nº 06/19/2012 ### FEARION 219411149 1311E MVIERIVIE & FV 10490 DE2CKILLIOK	* SEGUIRED SERVICE ON SERVICE 42 SERVICE 42 SERVICE 42 SS	01-192-275-10 TITTHAUP 0189030	FAX: 1
UNIT PRICE	IFOBI TRANS NETHOD: SUPPL ABOR TO BOLT JES 4/17/L2	Nº 06/19/2012 ### FEARION 219411149 1311E MVIERIVIE & FV 10490 DE2CKILLIOK	* SEQUIRED SERVICE 45 SERVICE 45 SERVICE 45 SS SS SS SS SS SS SS SS SS SS SS SS SS	PER QUOTE D 1-276-991-10 9080480	FAX: 1
TER TRUCK	JEST CHARGES: PREPAL PBOR TO BOLT TRAMS NETHOD: SUPPL TRAMS NETHOD: SUPPL	11 04/19/2012 ### IFEARION 219411NC 10 10460 DE2CHIGING 8 FV DE2CHIGING	VA ATED 4/18/ SERVICE 45 SERVICE 45 SE	0805860 07876-337-10 1-516-337-10 1/102 1/	PO BOX RICHLA ATTN, FAX: 1 FAX: 1 PUE JUIT
TER TRUCK	IFOBI TRANS NETHOD: SUPPL ABOR TO BOLT JES 4/17/L2	11 04/19/2012 ### IFEARION 219411NC 10 10460 DE2CHIGING 8 FV DE2CHIGING	VA ATED 4/18/ SERVICE 45 SERVICE 45 SE	7855 1-276-991-10 1-276-991-10 0121177 0121177 05650 056550	RICHLA ATTN, FAX: 1 FAX: 1
AN'S ID BUT CHAROER TO IA LER TRUCK UNIT FRICE	JER I 17015E DAIL ABOR TO BOLT FOBI FOBI TRANS NETHOD: SUPPL TRANS NETHOD: SUPPL SUPPL TRANS NETHOD: SUPPL TRANS NETHOD: SUPPL	Nº 06/16/2012 ### IFEARION 219411NC 10 10460 DE2CHIGING 8 FV DE2CHIGING	VA ATED 4/18/ SERVICE 45 SERVICE 45 SE	08056860 08021-10 1-576-991-10 1905 14117 1-576-991-10 1-576-991-10 1-576-991-10	PO BOX RICHLA ATTN, FAX: 1 FAX: 1 PUE JUIT
AN'S ID BUT CHAROER TO IA LER TRUCK UNIT FRICE	TERMS: NUTURLY DEF NGR TO BOLT FOB, SUPPL FOB, SUPPL FO	TEARION 219/2012 ANA TEARION 219411199 1311E MVIEKIVIZ & TV 0460 DE2CKILLIOH DE2CKILLIOH	* SEQUIRED SERVICE OF SERVICE OF SERVICE A SERVICE A SECUICE A SEC	0XDERS: 0XDERS 1-276-991-10 1005 1785 1785 1785 1785 1785 1785 1785 178	YERBOR ADD STRATA P BOX P BOX P BOX P BOX P
NALL BRICE THE LEACK TO BAL CHYBOED 10 NA2 THED	DUSE POSE TO BOLT POSE TO BOLT POBI PO	11 04/19/2012 ### 12 04/19/2012 ### 1311E WVLEKIVIZ # FV 1440 154001 1540001 154000000000000000000000000000000000000	* SEGUIRED * SEGUIRED SERVICE ON SERVICE A SERVICE * * * * * * * * * * * * * * * * * * *	01-216-991-10 1-276-991-10 1-276-991-10 1-276-991-10 1-276-991-10 01015 2 01015 2 00015 2 0000	1 (514) S 464008 ADD 578ATH, 67841 6174, 61744, 617
UNEL PRICE DIA PRICE	иее 4/17/12 воок то воцт текия: житиаль Suppl гекия: житиаль Suppl гекия: житиаль Suppl гекия: житиаль гекия: китиаль гекия: китиаль	11 00/10/2012 ### IFEARION 219411940 14 1311E WVIEKIVT2 % FV 1311E WVIEKIVT2 % FV DE2CKILLIOK 15000 1	* SEQUIRED * SEQUIRED SERVICE OF SERVICE A SERVICE A * A * A * A * A * A * A * A *	62166 6216 6216 6216 6216 6216 6216 621	рок 66865 2100 5: (514) 2 5: (514) 2 5: (514) 2 75878 75878 778478 778478 778478 778478 778478 778478 778478 7184 7184
NALL BRICE THE LEACK TO BAL CHYBOED 10 NA2 THED	ие 4/17/12 вок то вогт текня нетнор: Suppl гекня: нетнор: Suppl нетнор: Suppl гекня: нетнор: Suppl гекн	11 04/19/2012 ### 12 04/19/2012 ### 1311E WVLEKIVIZ # FV 1440 154001 1540001 154000000000000000000000000000000000000	* SEQUIRED * SEQUIRED SERVICE OF SERVICE 42 SERVICE 42 ************************************	00000000000000000000000000000000000000	рок 66865 2100 5: (514) 2 5: (514) 2 5: (514) 2 75878 75878 778478 778478 778478 778478 778478 778478 778478 7184 7184

PRINT DATE: 04/15/12 15:05

PURCHASE ORDER

SI/EI/PD 137AU 93090

CaSeste212150202 Dd2c302997 FiledF06d002/27/1BnteEede06d002/27/03184361:58 airE& Doibuitment P&5376637

÷

ent dati	E: 85/04	/12 10;10		PURCHASE	ORDER			ORDER	DATE	05/04/1	2
HVOICE	TOI			SHIP TO:							
PATRIOT P.D. BO ST. LOU	DIARY OF	NO NO 63166	5-6823	COAL FORM CABIN CRE ATTN: CO	E ISTON COAL L	WY 25035 HOUSE	P0:		28-22)		調
VEN	DOR ADDR	ESS:				TERHS: NUTU/	ALLY D				Π
	STRATA MINE SERVICES LLC 67925 DAYBERRY DRIVE ST CLAIRSVILLE OH 43950 FAX; 1-276-991-1025				(N 30 Prep Skip	DAYS AID BUT					
LINE	UNIT	QUANTITY ORDERED		[DESCRIPTION		<u>.</u>		ו דואט	PRICE	
: F	1 EA		LABOR T LONGWAL FOREMAN BOLTER COMPRES DRILL R HDTEL P TOTAL P TOTAL P TOTAL P PER QUO REQUIRE	ONSITE RU DINSTALL L PULLOUT 34.38 SOR200.09 ENTAL300.09 ENTAL300.0 ER DIEM PER DAY 140 ER DIEM PER MEEK 74 ER HONTH T TE DI NEXT SO	DO HR 50 HR 275. A DAY 30 A DAY 105.00 X 39.04 445.20	•		-	38.1		
	REIGHT B LIS PURC DRTH ON L LANGE WI (HE.	BILL OF LAN ILL. HASE ORDER http://www. Thour Notic	DING OR IS SUBJ .patriot CE TO SE	E SHIPPING ECT TO TH ECODI.COD/ ELLER AND I	RECEIPT AND E TERNS AND Purchasing.o Will BE Hodi	R NUMBER WIT COPY OF PRE CONDITIONS SI SP, WHICH MA FIED FROM TIM	PAID T He to		1 <u>AHQUN</u> 30,	¥	
;	PL		T QUESTI	IONS TO TH		CONTACT LIS	TED BE				т
L		NAKE			TELEP				NUNDE		1
FRC	DK: DUST.	IN SPRY		I	(304) 380-02	83	(3	1047 381	-0280		

1323 (H12)

CaSaste212150202 Dol20202997 FiledF08dD02/27/1BnteEede08dD02/27/03184361:598 airE20oicuitment Pg 548 bfo637



RATA WOBLDWIDE Strata Mine Services, LLC, a subsidiary of Strata Worldwide, LLC 8995 Roswell Road Sandy Springs, GA 30360

740.695.6880

BIII

To: Panther LLC (Speed Mine) Gary Creech Patriot Coal Corp - Speed Mine PO Box 66823 St Louis, MO 63166-6823 INVOICE

invoice Number: Si13197

Invoice Date: 04/20/12

Page: 1

Ship To: Panther LLC (Speed Mine) Speed Mine Cabin Creek Road Dawes Hollow Dawes, WV 25054

Del. Ticket # Ship Via Ship Date 04/23/12 Due Date 05/20/12 Terms Net 30 Days	Customer ID PATRIOT COAL-S P.O. Number 562170-2210-0018 P.O. Date 04/23/12 Our Order No. SO3546 SalesPerson Wendell Bias Job # J3410	
---	---	--

tem/Dascription	Quantity	Unit Price	Total Price
BR-UG SUPER FOREMAN	25.5	63,00	1,606.50
BR-UG-HOUR Underground Hours	24	34.38	825.12
SMS-COMPRSR-DAY Compressor - Day	3	209.00	500.00
DJR-SUP DRILLS, HOSES, CONSUMABLES	3	300,00	900.00
BR-MOTEL	8	105.00	840.00

MOTEL/PER DIEM

Remit Strala Mine Services, LLC. Wires/ACH: U.S. Bank	Amount Subje Amount Exempt	ct to Sales Tax: rom Sales Tax:	0.00 4,771.62
P.O. Box 809010 Chicago, IL 60580-9010 Wire Info: SWIFT#: BRBTUS33XXX Routing # 091000022		Sübiotal: Tax: Total in USD:	4,771,62 0,00 4,771.62
Checks: Mail to: 8995 Roswell Rd, Sandy Springs, GA 303			a

CaSaste212150202 Dol20202997 Filed F08 dD02/27/1Bnte Eade08 dD02/27/03184361:58 air Elaboricultment P8 55 9 fo6 66 7



Strata Mine Services, LLC. a subsidiary of Strata Worldwide, LLC 8995 Roswell Road Sandy Springs, GA 30350

740.695.6880

INVOICE

Invoice Number: SI13258

Invoice Date: 04/27/12

Page: 1

Ship To: Paniher LLC (Speed Mine) Speed Mine Cabin Creek Road Dawes Hollow Dawes, WV 25054

Del. Ticket #		Customer ID	PATRIOT COAL-SPEED
Ship Via		P.O. Number	562170-2210-0015
Ship Date Due Date Terms	04/23/12 05/27/12 Net 30 Days	P.O. Date Our Order No. SalesPerson Job #	04/23/12 SO3546 Wendeli Blas J3410

tem/Description	Quantity	Unit Price	Total Price	
BR-UG SUPER FOREMAN	37	63.00	2,331.00	
BR-UG-HOUR Underground Hours	35,5	34.38	1,220,49	
SMS-COMPRSR-DAY Compressor - Day	4	200,00	800.00	
DJR-SUP DRILLS, HOSES, CONSUMABLES	4	300.00	1,200.00	
BR-MOTEL MOTEL PER DIEM	14	105.00	1,470.00	

windsiach:		ount Subject to Sales Tax: nt Exempt from Sales Tax: Subtotal:		0.00 7,021.49 7,021.49	
	F.C. Box 609010 Chicago, IL 69660-9010 10: SWIFT # BRBTUS33XXX Routing # 091000022 Acc# 10476	Tex: 90508576 Total in USD:	•	0.00 7,021.49	

BII

To: Penther LLC (Speed Mine) Gary Creech Patriot Coal Corp - Speed Mine PO Box 66823 St Louis, MO 63166-6823

CaSeste212150202 Dd20302 997 FiledF08d002/27/1BnteEende08d002/27/031 84361:58 air ED loiduitment P**6666667**



Strata Mine Services, LLC. a subsidiary of Strata Worldwide, LLC 8995 Roswell Road Sandy Springs, GA 30350

740.695.6880

BIII

To: Panther LLC (Speed Mine) Gary Creech Patriot Coal Corp - Speed Mine PO Box 66823 St Louis, MO 63166-6823

INVOICE

Invoice Number: SI13357

Invoice Date: 04/27/12

Page: 1

Ship To: Panther LLC (Speed Mine) Speed Mine Cabin Creek Road Dawes Hollow Dawes, WV 25064

Del. Ticket # Ship Via Ship Dale Due Date Terms	04/23/12 05/27/12 Net 30 Days		Customer ID P.O. Number P.O. Date Our Order No. SalesPerson Job #	552170 04/23/1	3	ĒD
em/Descriptio	<u>א</u>		Quant	ity	Unit Price	Total Price
REIGHT FREIGHT				3	800.00	2,400.00
		н 				
					·	
WilesiAch: (Strata Mine Services, J.S. Bank P.O. Box 809010 Chicago, IL 60680-90 fo; SWIFT # BRBTU	LLC. 10 533XXX Routing # 0910900	Amount Si Amount Exen	npt from	Sales Tax: Sales Tax: Subtotal: Tax: tal in USD:	0:00 2,400.00 2,400.00 0.00 2,400.00 2,400.00

CaSaste212150202 Dol20202997 Filed F08 dD02/27/1Bnte Eade08 dD02/27/03184361:58 air Elaboricultment Pg 576 bfo6 667



RATA WORLDWIDE Strata Mine Services, LLC. a subsidiary of Strata Worldwide, LLC 8995 Roswell Road Sandy Springs, GA 30350

740.695.6880

INVOICE

Invoice Number: Si13371

Involce Date: 05/04/12

Page: 1

Ship To: Paniher LLC (Speed Mine) Speed Mine Cabin Creek Road Dawes Hollow Dawes, WV 25054

Bill To: Paniher LLC (Speed Mine) Gary Creech Patriot Coal Corp - Speed Mine PO Box 66823 St Louis, MO 63165-6823

Dei. Ticket # Ship Via Ship Date 04/23/12 Due Date 06/03/12 Terms Net 30 Days	Customer IDPATRIOT COAL-SPEEDP.O. Number562170-2210-0015P.O. Date04/23/12Our Order No.S03546SalesPersonWendell BlasJob #J3410
---	---

tem/Description	Quantity	Unit Price	Total Price
.BR-UG SUPER FOREMAN	34.5	63.00	2,173,50
BR-UG-HOUR Underground Hours	33	34.38	1,134.54
SMS-COMPRSR-DAY Compressor - Day	4	200.00	800.00
DJR-SUP DRILLS, HOSES, CONSUMABLES	4	300.00	1,200.00
BR-MOTEL MOTEL/PER DIEM	12	105.00	1,260.00

Remit Wires/ACH	Strate Mine Services, LLC. U.S. Bank	Amount Subject to Sales Tax: Amount Exempt from Sales Tax:	0.09 6,558,04 6,558,03
	P.O. Box 609010 Chicago, IL 60580-9010 Into: SWIFT#: BRBTUS33XXX Routing #091000022	Tax:	0,555,03 0,568.04
Vvire Chiecks:	Mall to: 8995 Roswell Rd, Sandy Springs, GA 30350		
		,	-

CaSeste2152150502 Dol20302997 Filed F08 (2002/27/113) ntel Ended 8 (2002/27/03) 8 43 61:58 air Elaboricultment P 9 5 8 2 fo 6 6 7



RATA Strate Mine Services, LLC. a subsidiary of Strate Worldwide, LLC 8995 Roswell Road Sandy Springs, GA 30350

740.695.6880

Bill To: Panther LLC (Speed Mine) Gary Creech Patriot Coal Corp - Speed Mine PO Box 66823 St Louis, MO 63166-6823

INVOICE

Invoice Number: SI13436

Invoice Date: 05/11/12

Page: 1

Ship To: Paniher LLC (Speed Mine) Speed Mine Cabin Creek Road Dawes Hollow Dawes, WV 25054

Del. Ticket # Ship Via Ship Date Due Date Terms	04/23/12 08/10/12 Net 30 Days		PATRIOT COAL-SPEED 562170-2210-0016 04/23/12 SO3546 Wendell Bias J3410

tem/Description	Quantity	Unit Price	Total Price
BR-UG SUPER FOREMAN	40	63.00	2,520.00
BR-UG SUPER FOREMAN OT	6.5	94.50	614.25
LBR-UG-HOUR Underground Hours	40	34.38	1,375.20
LBR-UG-HOUR Underground Hours OT	13	51.57	670.41
SMS-COMPRSR-DAY Compressor - Day	5	200.00	1,000.00
OJR-SUP DRILLS, HOSES, CONSUMABLES	5	300.00	1,500.00
BR-MOTEL MOTEL/PER DIEM	13	105.00	1,365.00

Rémit Wires/ACH Wire	Strata Mine Services, LLC. U.S. Bank P.O. Box 809010 Chicago, IL 60580-9010 Info: SWIFT #: BRBTUS33XXX Routing # 091008022 Acc# 104790508576	0,00 9,044.88 9,044.85 0,03 9,044.86
Checks:	Mail to: 8995 Roswell Rd, Sandy Springs, GA 30350	

CaSeste2152150502 Dol20302997 FiledF08d002/27/1BnteEede08d002/27/03184361:598 airE00oicuiment P855366537



Sirata Mine Services, LLC. a subsidiary of Strata Worldwide, LLC 8995 Roswell Road Sandy Springs, GA 30350

740.695.6680

INVOICE

Invoice Number: SI13505

Invoice Date: 05/18/12

Page: 1

Ship To: Panther LLC (Speed Mine) Speed Mine Cabin Creek Road Dawes Hollow Dawes, WV 25054

		Quant	ity Unit Price	
Del. Ticket # Ship Via Ship Date Due Date Terms	04/23/12 05/17/12 Net 30 Days	Customer ID P.O. Number P.O. Date Our Order No. SalesPerson Job #	PATRIOT COAL-SPEI 562170-2210-0015 04/23/12 SO3546 Wendell Blas J3410	Ð

tem/Description			Quantit	у	Unit Price	Total Price
BR-UG SUPER FOREMAN	• .		28.	5	53.00	1,795.50
BR-UG-HOUR Underground Hours			5	i 4	34.38	1,856.52
MS-COMPRSR-DAY Compressor - Day				3	200.00	600.00
DJR-SUP DRILLS, HOSES, CONSUMABLES		. '	:	3	300.00	900.00
BR-MOTEL MOTEL/PER DIEM	• •			8	105.00	840.00
		•				
						•
Remit Wires/ACH: U.S. Bank	•	•	Amount Sui Amount Exem	olect to pt from	Sales Tax: Sales Tax;	: 0.00 5,992.02

USEDBUR	2.02	
P.O.:Box 809010 5,99		•
Chicago B 80880-9010	0.00	•
Wire Info: SWIFT # BRBTUS33XXX Routing # 091000022 Acc#104790508576 Total in USD: 5,99	2.02	
· 子生、"如此是'生',"""(1):""(1):""(1):""(1):""(1):""(1):""(1):""(1):""(1):""(1):""(1):""(1):""(1):""(1):""(1):""(1):"		
Checks: Mail to: 8995 Roswell Rd, Sandy Springs: GA 30360		•

Bill To: Panther LLC (Speed Mine) Gary Creech Patriot Coal Corp - Speed Mine PO Box 66823 St Louis, MO 63166-6823

CaSaste212150202 Dol20202997 Filed F08 (002/27/1Bnte Eedel 08 (002/27/031 84361:59 air Exploiduitment Pg 6 (6 4 fo 6 3 7



Strata Mine Services, LLC. a subsidiary of Strata Worldwide, LLC 8995 Roswell Road Sandy Springs, GA 30350

740.695.6880

INVOICE

Invoice Number: SI13598

Invoice Date: 05/31/12

Page: 1

Ship To: Panther LLC (Speed Mine) Speed Mine Cabin Creek Road Dawes Hollow Dawes, WV 25054

To: Panther LLC (Speed Mine) Gary Creech Patriet Coal Corp - Speed Mine PO Box 66823 St Louis, MO 63166-6823

Del, Ticket# Ship Via Ship Date 04/23/12 Due Date 06/30/12 Terms Net 30 Days	Customer ID PATRIOT COAL-SPEED P.O. Number 562170-2210-0015 P.O. Date 04/23/12 Our Order No. SO3546 SalesPerson Wendell Biss Job # J3410	
--	---	--

tem/Description	Quantity	Unit Price	Total Price
FREIGHT	1	200.00	200.00
,			
· ·			
			• • •
•			
Remit Strata Mine Services, LLC. Wires/ACH: U.S. Bank P.O.Box 809010 Chicago, IL 60580-9010 Wire Info: SWIFT #: BRBTUS33XXX, Routing # 091000022	Amount Subject Amount Exempt fro Acct 184790508576	to Sales Tax: m Sales Tax: Subtotal: Tax: Total In USD:	0.00 200.00 200.00 0.00 200.00
Checks: Mail to: 8995 Roswell/Rd, Sandy Springs, GA 3035			· .

Bill

CaSaste2152150502 Dol20302997 Filed F08 (002/27/113nte Eedel 8 (002/27/03184361:59) air Elevicium ent P g 6 6 5 fo 6 3 7



BATA WERLEWIER WERLEWIER Strata Mine Services, LLC. a subsidiary of Strata Worldwide, LLC 8995 Roswell Road Sandy Springs, GA 30350

INVOICE

Invoice Number: SI13615

Invoice Date: 05/01/12

Page: 1

Ship To: Panther LLC (Speed Mine) Speed Mine Cabin Creek Road Dawes Hollow Dawes, WV 25054

Bill To: Panther LLC (Speed Mine) Gary Creech Patriot Coal Corp - Speed Mine PO Box 66623 St Louis, MO 63166-6823

740.695.6880

om@pecrint		Quantity Unit Pric	a Total Price
Del. Ticket # Ship Via Ship Date Due Date Terms	4/23/12 07/01/12 Net 30 Days	Customer ID PATRIOT COAL- P.O. Number 562170-2210-001 P.O. Date 04/23/12 Our Order No. SO3546 SalesPerson Wendell Blas Job # J3410	

tem/Description	Quantity	unit Phee	10081 LUCA	
BR-UG SUPER FOREMAN	49.5	63.00	3,118.50	
BR-UG-HOUR Underground Hours	67	34.38	2,303.46	
BR-MOTEL MOTEL/PER DIEM	16	105.00	1,680.00	

mit Amount Subject to Sales Tax: Irres/ACH: U.S. Bank;	7,101.95
F.C. Box 809010 Subtotal:	. 7,101.98
Chicado 71 60580-9010	0.00
Wire Info: SWIFT # BRBTUS33XXX Routing # 091000022 Acc# 104790508576 Total In USD:	7,101.96
	•
ecks: Mall to: 8995 Roswell Rd; Sandy Springs, GA 39360	

CaSeste2152150502 Dd20302997 Filed F08 dD02/27/1Bnte Ended 8 dD02/27/031 8 43 61:58 air E Bloicuitment P & 626 fo6 56 7



Strata Mine Services, LLC. a subsidiary of Strata Worldwide, LLC 8995 Roswell Road Sandy Springs, GA 30350

740.695.6880

Biil

To: Panthar LLC (Speed Mine) Gary Creech Patriot Coal Corp - Speed Mine PO Box 66823 St Louis, MO 63166-6823

INVOICE

Invoice Number: SI13653

Invoice Date: 06/08/12

Page: 1

Ship To: Paniher LLC (Speed Mine) Speed Mine Cabin Creek Road Dawes Hollow Dawes, WV 25054

tem/Descripti		Quant	ity	Unit Price	Total Price
Del. Tickel# Ship Via Ship Date Due Date Terms	04/23/12 07/08/12 Net 30 Days	Customer ID P.O. Number P.O. Date Our Order No. SalesPerson Job #	61612 04/23/ SO35	46 ell Bias	ED ·

em/Description	Quantity	unn Phoe	Iotal Price
BR-UG SUPER FOREMAN	19	63.00	1,197.00
BR-UG-HOUR Underground Hours	36	34,38	1,237.68
MS-COMPRSR-DAY Compressor - Day W/END 08/02	4	200.00	800.00
MS-COMPRSR-DAY Compressor - Day W/END 06/09	2	209.00	400.00
JR-SUP DRILLS, HOSES, CONSUMABLES W/END 06/02	4	300,00	1,200.00
UNEND 06/02 JR-SUP DRILLS, HOSES, CONSUMABLES W/END 06/09	. 2	300.00	600.00
BR-MOTEL MOTEL/PER DIEM	9	105.00	945.00
DJR-SUP BILLABLE PRODUCTION SUPPLIES	2	300.00	600.00
Kémit Wires/ACH: U.S. Bank P.O. Box 609010 Chicago, IL-60880-9010 Wire Info: SWIFT # BRBTUS33XXX Routing # 091000	Amount Subjec Amount Exempt fr		0:00 6,979.68 6,979.68 0.00 6,979.68

Checks: Mail to: 9995 Roswell Rd; Sandy Springs, GA 30350.

CaSeste212150202 Dobo302 997 File F06 (00 21/27/18 nt elevelo 6 (00 21/27) 031 84361:59 air Elovicutment P666506667



Strata Mine Services, LLC. a subsidiary of Sireta Worldwide, LLC 8995 Roswell Road Sandy Springs, GA 30350

740,695,6880

Bill

To: Panther LLC (Speed Mine) Gary Creech Patriol Coal Corp - Speed Mine PO Box 66823 St Louis, MO 63166-6823

INVOICE

Involce Number: SH3860

Involce Date: 06/08/12

Page: 1

Unit Price

1,200.00

Total Price

1,200.00

Ship To: Panther LLC (Speed Mine) Speed Mine Cabin Creek Road Dawes Hollow Dawes, WV 25054

Quantity

1

Del. Ticket# Ship Via Ship Date 04/23/12 Due Date 07/08/12 Terms Net 30 Days	Customer ID PATRIOT COAL-SPEED P.O. Number 616128-2210 P.O. Date 04/23/12 Our Order No. SO3546 SalesPerson Wendell Blas Job # J3410	
--	--	--

Ifam	Descript	ion

REIGHT

FREIGHT

Remit Wires/ACH: U.S. Bank F.O. Box 809010 Chicago, IL 60680-9010 Wire Info: SWIFT # BEBTUSS3XXX Routing #091000022 Acc# 104790508576 Total In USC	c 1,200.00 1: 1,200.00 c 0.00
Checks: Mail to: 8995 Roswell Rd, Sandy Springs, GA 30350	