### IN THE UNITED STATES BANKRUPTCY COURT FOR THE EASTERN DISTRICT OF MISSOURI EASTERN DIVISION

Case No. 12-51502 (Jointly Administered) Chapter 11

In re:

PATRIOT COAL CORPORATION, et al.,

Debtors.

# STRATA MINE SERVICES, LLC'S NOTICE OF PERFECTION OF MECHANICS' AND MATERIALMENS' LIENS

NOTICE IS HEREBY GIVEN that before the date of filing of the Petitions in these jointly-administered cases, Strata Mine Services, LLC, a subsidiary of Strata Worldwide, LLC ("Claimant"), furnished work and materials to Patriot Coal Corporation, Eastern Associated Coal, LLC, Gateway Eagle Coal Company, LLC, and/or other affiliates or subsidiaries of Patriot Coal Corporation (the "Debtors") for use in, *inter alia*, the erection, construction and/or improvement of real property and related facilities known as "Eastern Associated Coal, LLC – Federal No. 2 Mine, Monongalia County and Marion County, West Virginia" and more particularly described in Exhibit 1, attached hereto (the "Property"), for which Claimant has not been paid totaling \$41,495.14, exclusive of finance and other charges (the "Debt").

**NOTICE IS FURTHER GIVEN** that, to secure payment of the Debt, Claimant asserts mechanics' and materialmens' liens (the "<u>Liens</u>") against the Debtors' interest in the Property, including lots and tracts of land and upon the buildings, structure, and improvements thereon and proceeds, products, offspring, rents, and profits of such Property, pursuant to W. Va. Code § 38-2-1, *et seq.* (the "West Virginia Mechanics' Lien Law").

Case 12-51502 Doc 2995 Filed 02/27/13 Entered 02/27/13 10:32:29 Main Document Pgg22off78

NOTICE IS FURTHER GIVEN that Claimant recorded a Notice of Mechanics' Lien in

the county or counties in which the work was performed within one hundred days of the service

dates pursuant to the West Virginia Mechanics' Lien Law.

**NOTICE IS FURTHER GIVEN** of the perfection of the Liens in the Property,

including lots and tracts of land and upon the buildings, structure, and improvements thereon and

proceeds, products, offspring, rents, and profits of such Property. A true and correct copy of the

Claimant's recorded Notice(s) of Mechanics Lien and claim are attached hereto as Exhibit "1."

NOTICE IS FURTHER GIVEN that Claimant has a right to assert the Liens and

intends to assert and enforce the Liens. This Notice is being filed and served pursuant to 11

U.S.C. § 546(b)(2) in lieu of commencement of a suit in chancery pursuant to the West Virginia

Mechanics' Lien Law.

Date: February 27, 2013

Respectfully submitted,

POLSINELLI SHUGHART PC

/s/ Sherry K. Dreisewerd

Sherry K. Dreisewerd (MO47908)

 $\underline{sdreisewerd@polsinelli.com}$ 

Matthew S. Layfield (MO57540)

mlayfield@polsinelli.com

100 South Fourth Street, Suite 1000

St. Louis, Missouri 63102

(314) 889-8000

Fax No. (314) 231-1776

Attorneys for Strata Mine Services, LLC, a subsidiary of

Strata Worldwide, LLC

#### **CERTIFICATE OF SERVICE**

The undersigned hereby certifies that a true and correct copy of the Strata Mine Services, LLC's Notice of Perfection of Mechanics' and Materialmens' Liens was served electronically through the Court's ECF system on all registered users on February 27, 2013:

Office of the U.S. Trustee 111 South 10<sup>th</sup> Street, Suite 6353 St. Louis, Missouri 63102

Patriot Coal Corporation 12312 Olive Blvd., Suite 400 St. Louis, MO 63141 ATTN: Marguerite O'Connell Reclamation Claims

Curtis, Mallet-Prevost, Colt & Mosle LLP 101 Park Avenue New York, NY 10178 ATTN: S. Reisman M. Cohen Conflicts Counsel for Debtors

Patriot Coal Corporation c/o GCG, Inc. 190 S. LaSalle Street, Suite 1520 Chicago, IL 60603 ATTN: Elizabeth Vrato Claims and Noticing Agent for Debtors

Davis Polk & Wardwell LLP 450 Lexington Avenue New York, NY 10017 ATTN: Brian M. Resnick Marshall S. Huebner Davis Polk Counsel for Debtor

Marcia Goldstein
Joseph Smolinsky
Weil Gotshal & Manges LLP
767 Fifth Avenue
New York, NY 10153
Counsel for Administrative Agents for Proposed Postpetition Lenders

Margot B. Schonholtz

# Case 12-51502 Doc 2996 Filed 02/27/13 Entered 02/27/13 10:32:29 Main Document Pg 40f78

Ana Alfonso
Jeffrey Goldfarb
Willkie Farr & Gallagher LLP
787 Seventh Avenue
New York, NY 10019
Counsel for Administrative Agents for Proposed Postpetition Lenders

Thomas Moers Mayer
Adam C. Rogoff
Gregory G. Plotko
Bradley O'Neill
Kramer Levin Naftalis & Frankel LLP
1177 Avenue of the Americas
New York, NY 10036
Counsel for Official Committee of Unsecured Creditors

/s/ Rebecca M. O'Brien

# EXHIBIT 1

-304 291 6266

DAVID M GRUNAU

03:19:43 p.m.

10-04-2012

2/4

RUMANO & ASSOCIATES PLLC PO BOX LITTA CHARLESTON, NO 25339Carye L. Blaney
MGMN5ALIA County (2:30:54 PM
Instrument No 474883
Date Recorded 10/04/2012
Document Type MEC
Pages Recorded 33
Recording Fee \$33.00
Additional \$9.00

## Notice of Mechanic's Lien

To: Wesbanco Bank, Inc., f/k/a
Wheeling Dollar Savings & Trust Co.
One Bank Plaza
Wheeling, WV 26003

Suncrest Resources, LLC 13905 MacCorkle Avenue, East One Carbon Center, Suite 100 Chesapeake, WV 25315

Patriot Coal Corporation 500 Lee Street, East, Suite 202 Charleston, WV 25301

Eastern Associated Coal, LLC 500 Lee Street, East, Suite 202 Charleston, WV 25301

You will please take notice that the undersigned, Strata Mine Services, LLC, a subsidiary of Strata Worldwide, LLC, 67925 Bay Berry Drive, Saint Clairsville, Ohio 43950, a Georgia corporation, has furnished work and materials to you, by and through your agents, Eastern Associated Coal, LLC, a wholly owned subsidiary of Patriot Coal Corporation and/or Patriot Coal Corporation, for the following project; Eastern Associated Coal, LLC – Federal No. 2 Mine, Monongalia County and Marion County, West Virginia, and more particularly described in Exhibit A, attached hereto, and the said work and materials were of the nature and were furnished on the dates and in the quantities and at the price as shown in the following invoices, attached hereto as Exhibit B.

You are further notified that the undersigned has not been paid the sum of \$41,495.14, exclusive of finance charges, and that it claims a lien upon your interest in the said lots or tracts of land and upon the buildings, structures and improvements thereon, to secure the payment of said sum.

---304 291 6266

DAVID M GRUNAU

03:20:00 p.m.

10-04-2012

3/4

#### STRATA MINE SERVICES, LLC

Ву:	Meni	+ WULTER	
		Accounting Asst., Finance De	partment,

Strata Mine Services, LLC

State of Ohio,

County of Belmont;

Ms. Gerry Sutton, being first duly sworn, upon her oath says that the statements in the foregoing Notice of Mechanic's Lien contained herein are true, as she verily believes.



**Notary Public** n and for the State of Ohlo My Commission Expires May 13, 2017

Accounting Assistant, Finance Department,

Strata Mine Services, LLC

Taken, subscribed and swom to before me this  $2^{-c/4}$  day of October, 2012.

My commission expires: ///

Prepared by Shawn R. Romano, Esquie 230 Capitol St., St. 200 Charleston, WV 25301

### Exhibit A

Please see Permit Details, attached hereto, setting forth the permit information issued to Eastern Associated Coal, LLC, formerly known as Eastern Associated Coal Corporation, and more particularly describing the Federal No. 2 Mine, in the Pittsburgh Coal Seam, Clay-Battle Managerial District, Monongalia County, West Virginia, and such mine and related facilities extending into the surface and Pittsburgh Coal Seam, Paw Paw District, Marion County, West Virginia, including Permit Details, U001983, providing the approximate latitude (39° 40'30") and longitude (80° 16'0" to 14") for the subject real property, as well as State of West Virginia Department of Natural Resources Application for Surface Effects of Underground Mining, attached hereto and incorporated herein, as well as Renewal Advertisement indicating the owners of said real property and mineral interests as well as a depiction of the area comprising Federal Mine No. 2.

0/2/12

Permit Details

# **Permit Details**

			100	D	.54		<u> </u>	
	_		(1)	Perm	IT			
PERMI	ITEE		EASTER	EASTERN ASSOCIATED COAL, LLC				
DEP O	FICE		OMR					
PERMI	LID		U001983		<u>.                                    </u>			
ISSUE	DATE		02/02/83					
EXPIRA	TION DATE	=	02/02/13			<u> </u>		
FACILIT	Y NAME		Federal #	2 Mine				
ORIGIN	AL ACRES		53					
DISTUR	BED ACRE	S	350.0000			<u> </u>	· · · · · · · · · · · · · · · · · · ·	
RECLA	MED ACR	ES						
CURRE	NT ACRES		381.6					
			(1)Per	mit St	ztus			
OPEN/C	LOSED	<u> </u>	О					
STATUS	5		AM-A	ctive, N	loving Coa	ıl	<u> </u>	
			Permit Ac	tivitie	s Allow	ed		
	AC	YTIVITY		Ε	BEGIN DAT	ΤĒ	END DATE	
Longwal	I - Undergro	ound		02/02/1983				
			(72) Pern	nit Act	tivities			
OFFICE	ACRES ADDED	ACRES DELETED	MILEST	ONE	DATE		COMMENT	
OMR	0	0	Revision		09/11/97	Permit	Revised-11	
OMR	4.95	0	Incidental Boundary Revision	ncidental Boundary 0		Incidental Boundary Revision-34		
OMR	1	2.3	Incidental Boundary Revision	Incidental Boundary		Incidental Boundary Revision-32		
OMR	0.34	0.34	Incidental Boundary Revision	Incidental Boundary		Incident Revision	al Boundary n-35	
OMR	5.9	0	Incidental Boundary Revision		11/10/97	incident Revision	al Boundary n-33	
OMR	0	0	Revision		12/10/97	Permit I	Revised-12	
			Incidental					

OMR	4.6	0	Boundary Revision	01/27/98	Incidental Boundary Revision-36
OMR	0	0	Renewal	02/02/98	Permit Renewed-1
OMR	4	0	Incidental Boundary Revision	04/20/98	Incidental Boundary Revision
OMR	2,75	0	Incidental Boundary Revision	04/20/98	Incidental Boundary Revision
OMR	7.35	0	Incidental Boundary Revision	09/17/98	Incidental Boundary Revision-39
OMR	4	4	Incidental Boundary Revision	11/09/98	Incidental Boundary Revision-40
OMR	0	0	Revision	11/30/98	Permit Revised-13
OMR	0	0	Revision	01/13/99	Permit Revised-15
OMR	17.6	0	Incidental Boundary Revision	02/24/99	Incidental Boundary Revision-41
OMR	4	.0	Incidental Boundary Revision	04/12/99	Incidental Boundary Revision-42
OMR	0	0	Revision	06/08/99	Permit Revised-16
OMR	0	0	Permit Transfer	07/26/99	Transfer Ownership Only - Eastern Associated Coal
OMR	0	0 .	Revision	08/16/99	Permit Revised-14
OMR	10.25	0	Incidental Boundary Revision	09/14/99	Incidental Boundary Revision-43
OMR	0	0 .	Permit Transfer	09/20/99	Transfer Ownership Only - Eastern Associated Coal
OMR	0	0	Permit Transfer	09/22/99	Transfer Ownership Only - Eastern Associated Coal
OMR	4.95	0	Incidental Boundary Revision	04/17/00	Incidental Boundary Revision-44
OMR	3	0	Incidental Boundary Revision	04/18/00	Incidental Boundary Revision-45
OMR	2.75	0	Incidental Boundary Revision	11/16/00	Incidental Boundary Revision-47
OMR:	2	0	Incidental Boundary Revision	11/20/00	Incidental Boundary Revision-48
	i	-			

0/2/12

Pem			

_			Permit Details		
OMR	0.3	0	Incidental Boundary Revision	12/26/00	Incidental Boundary Revision-49
OMR	0	0	Revision	01/16/01	Permit Revised-17
OMR	6	0	Incidental Boundary Revision	08/16/01	Incidental Boundary Revision-50
OMR	3	0	Incidental Boundary Revision	08/20/01	Incidental Boundary Revision-51
OMR	0.4	0	incidental Boundary Revision	01/24/02	Incidental Boundary Revision-52
OMR	5	0	Incidental Boundary Revision	05/21/02	Incidental Boundary Revision-53
OMR	0	0	Renewal Letter	07/11/02	PRINTED RENEWAL LETTER
OMR	0	0	Revision	10/16/02	Permit Revised-18
OMR	17	0	Incidental Boundary Revision	12/26/02	Incidental Boundary Revision-55
OMR	0	0	Renewal	01/27/03	Permit Renewed-2
OMR	3	0	Incidental Boundary Revision	01/29/03	Incidental Boundary Revision-54
OMR	0	0	Revision	02/10/03	Permit Revised-19
OMR	0.15	0.15	Incidental Boundary Revision	03/04/03	Incidental Boundary Revision-60
OMR	0.75	0	Incidental Boundary Revision	04/08/03	Incidental Boundary Revision-56
OMR	3	0	Incidental Boundary Revision		Incidental Boundary Revision-57
OMR	4	0	Incidental Boundary Revision	04/21/03	Incidental Boundary Revision-58
OMR	4.65	0	Incidental Boundary Revision		Incidental Boundary Revision-59
OMR	4.85	0	Incidental Boundary Revision		Incidental Boundary Revision-61
OMR	17.59	0	Incidental Boundary Revision		ncidental Boundary Revision-62

# CaSaste2152150202 Dolo 03021594-Hilled F08 (D02/27/113) nteltented 8 (D02/27/103124238:419) air Etabloic intented F708 (D02/27/103124238:419) air

0/2/12

Permit Details

OMR	4.85	0	Incidental Boundary Revision	01/07/04	Incidental Boundary Revision-63
OMR	O	0	Revision	02/03/04	Permit Revised-20
OMR	0	O	Revision	08/24/04	Permit Revised-21
OMR	9	0	Incidental Boundary Revision	09/16/04	Incidental Boundary Revision-64
OMR	Ó:	0	Revision	06/02/05	Permit Revised - 22
OMR	8.85	0	Incidental Boundary Revision	09/29/05	Incidental Boundary Revision
OMR	3.89	0	Incidental Boundary Revision	11/23/05	Incidental Boundary Revision
OMR	0	0	Revision	12/09/05	Permit Revised
OMR	2.56	2.56	Incidental Boundary Revision	02/22/06	Incidental Boundary Revision
OMR	0.33	0.76	Incidental Boundary Revision	04/19/06	Incidental Boundary Revision
OMR	14,43.	O	Incidental Boundary Revision	11/09/06	Incidental Boundary Revision
OMR	0	O	Permit Transfer	01/22/07	Transfer - Eastern Associated Coal, Lic
OMR	2.93	0	Incidental Boundary Revision	01/31/07	Incidental Boundary Revision
OMR	C)	0	Incidental Boundary Revision	03/01/07	Incidental Boundary Revision
OMR	0	8.63	Incidental Boundary Revision	10/29/07	Incidental Boundary Revision
OMR	0	0	Renewal Letter	02/01/08	PRINTED RENEWAL LETTER
OMR	0	lo l	Renewal Letter	02/01/08	PRINTED RENEWAL LETTER
OMR	0	0	Renewal	02/11/08	Permit Renewed
OMR	0	0	Revision	03/25/08	Permit Revised
OMR	7.5	O	Incidental Boundary Revision	06/06/08	Incidental Boundary Revision
					Transfer Ownership Only -

0/2/12

	Details

OMR	0	0	Femal	ermit	Trai	nsfer	07/23/08	Eastem Associa	ited Coal,	
OMR	o	0	Per		Trai	nsfer	09/05/08	Transfer Owners Eastern Associa		
OMR	0.6	0,6	ε	nciden Bounda Revisio	ary	·	09/11/08	Incidental Bound Revision	ary	
OMR	O	o	F	Permit	Trai	nsfer	10/14/08	Transfer Owners Eastern Associa		
OMR	0	0	F	Revisio	n		03/12/09	Permit Revised	<del></del>	
OMR:	10.8	0:	E	nciden Bounda Revisio	ary		03/24/09	Incidental Bound Revision	lary	
OMR	o	0.	F	Renewa	al L	etter	07/12/12	emailed - lpsmith@patriote	coal.com	
				(2)	La	nd Us	žō.			
Postmir	ning Land U	se	······	ln	dus	trial / Co	mmercial		Acres:	
Postmir	ning Land U	se		H	ayla	nd or Pa	asture	······································	Acres:	
		***************************************	<b>America</b>		•••••	arianc	ŠŠ		A	
***************************************	Variance		Acreag		***************************************	<del></del>	***************************************			
Permit '	Variance			····		e contro			·····	
	Variance		<del>}</del>		se explain in comment field)					
	Variance	<del>490</del>	Stream							
	Variance				-	f a strea				
	Variance					·······	oad right	······································		
Permit	Variance				in and the second		upied dwe	lling		
				(2) C	OU	nty / G	uad			
County:	: Monongali	a		*********		Quad: E	LACKSV	LLE		
County	: Monongali	а				Quad: WADESTOWN				
***************************************	***************************************		(3	1) lm:	Sjoc	ctable	Units			
		INSPECTABLE UNIT CODE				TYPE				
INSPE	CTABLE UN		Œ				TYPE			
INSPEC	<del></del>		E				<del></del>	e Coal Mine		
	<del></del>		Œ				Surfac	e Coal Mine Outfall		
ENTIRE	<del></del>	IIT COL	Œ		-		Surfac Water	tokani ili da		
ENTIRE 011	<del></del>		E				Surfac Water Water	Outfall		
ENTIRE 011 001	<del></del>		DE				Surfact Water Water Water	Outfall Outfall		

0/2/12

Details

007		Water Outfall		
012	*	Water Outfall		
015		Water Outfail		
014		Water Outfall		
019	-	Water Outfall		
420		Water Outfall		
021		Water Outfall		
10		Water Outfall		
022		Water Outfall		
023		Water Outfall		
024		Water Outfall		
025		Water Outfall		
026		Water Outfall		
402		Water Outfall		
008		Water Outfall		
027		Water Outfall		
028		Water Outfall		
005		Water Outfall		
006		Water Outfall		
009		Water Outfall		
010		Water Outfall	-	
016		Water Outfall		
013		Water Outfall		
017		Water Outfall		
018		Water Outfall		
(1) Perm	nit Geogra	phy		
INSPECTABLE UNIT CODE: ENTIRE			Show Map	
MAGISTERIAL DIST:	BATTELLE	/ CLAY	·	
NEAREST POST OFFICE:	BLACKSVI	LLE		
LATITUDE:	39° 40'30.0	000"		
LONGITUDE:	80° 16'0"			
COUNTY:	Monongalia			
USWRC WATERSHED:	Dunkard Cr	eek		
SCS WATERSHED:	Dunkard Cr	eek		

Click here to see Inspection Details

Click here to see Violation Details

DR-14 Revised 3 page 1 of	1100	EIN	
	Die s	EP 20 19	82 82



145E Federal #2 Mine

STATE OF WEST VIRGINIA DEPARTMENT OF NATURAL RESOURCES

DATE SEPTEMBER 16,

- •	Permit Applicant EASTERN KOPPERS	BUILDING	<u></u>	Telephone No
	*****		treet or Post (	·
	PITTSBURG Cit		PENNSYLVANIA	
	614	y	State	Zip
2.	a. Name of Proposed Mine	FEDERAL NO.	2 MINE	•
	h Bananana a a sa		- 15C0	
	b. Department of Mines I	.ບ.# (if any)_	D-4563	_
3.	()Sole	( )Partner	rshio (	(x)Corporation
	Proprietorship	( )Associa	rship ation	( )Agency
١.	location of the committee			
•	Location of the operation	•		
	_MONONGAI	IA CLA	Y - BATTELLE	BLACKSVILLE
	Cour	nty	Mag. Dist.	Nearest Post Offi
	Lagadendo	יים ואני מחש	1.434.7	207 (21 224
	Long i cuai	90 10 00	Latitude	39 40' 30"
	Coal Seam to be Mined: PI	TTSBURGH COAL	SEAM	
).	Type of Operation: ( ) (	Jp-dip Mining	(× ) Do	wn-dip Mining
	Drainage Pattern			
	MIRACLE RUN	DUNKARD CE		MONONGAHELA
	Receiving Stream	Tributar	y of	Watershed
3.	Total Acres to be Disturbe	ed: <u>53</u>	Total	Bond: \$53,000.00
•	Insert the following attac	chments as suc	ceeding pages	to this form.
	(x)Legal Ad. (x)	Insurance	( )Othe	r (Snecify)
	(x)Legal Ad. (x) (Sample Copy)	Certificate	( ) ounc	. (Specify)
		TACHMENT 3		
		OR DAR USE ONL	·	
		את טאת טשב טאנ	. 1	
	( )PROOF OF PUBLICATION DATE REC.		( )BOND APPR	OVAL

DR-14 Revised 3 page 2 of	
10.	Performance Bond (\$10,000 Minimum)
	Complete Item "a" or "b"
	a. Full Permit Bond:
٠	Total Permit Area 53 X \$1,000.00/AC = \$53,000.00 Required Bond
	Type of Bond:
	(x) Surety Safeco  Bonding Company Bond Number
	( ) Collateral ( ) Cashiers Check # ( ) Certificate of Deposit # ( ) Other (Specify)
	( ) Escrow Account ( ) Self Bonding
	( ) Combination
<u> </u>	b. Incremental Permit Bond NA
	·
	Total Permit Area X \$1,000.00/AC = \$ 000.00  Acres Required Bond
	Bond is being posted for increment number as indicated on the proposal map. This increment consists of acres for which bond is posted in the amount of \$ 000.00
	Type of Bond:
	( ) Surety Bonding Company Bond Number
	( ) Collateral
٠.	( ) Cashiers Check #( ) Certificate of Deposit #
	( ) Escrow Account ( ) Self Bonding
	( ) Combination
•	Specify  **NOTE** Resubmit this page for each additional increment to be bonded under this permit.
11.	Filing Fee: \$ 500.00
	( ) Cashiers (x) Certified 20340 Check Check Check Number

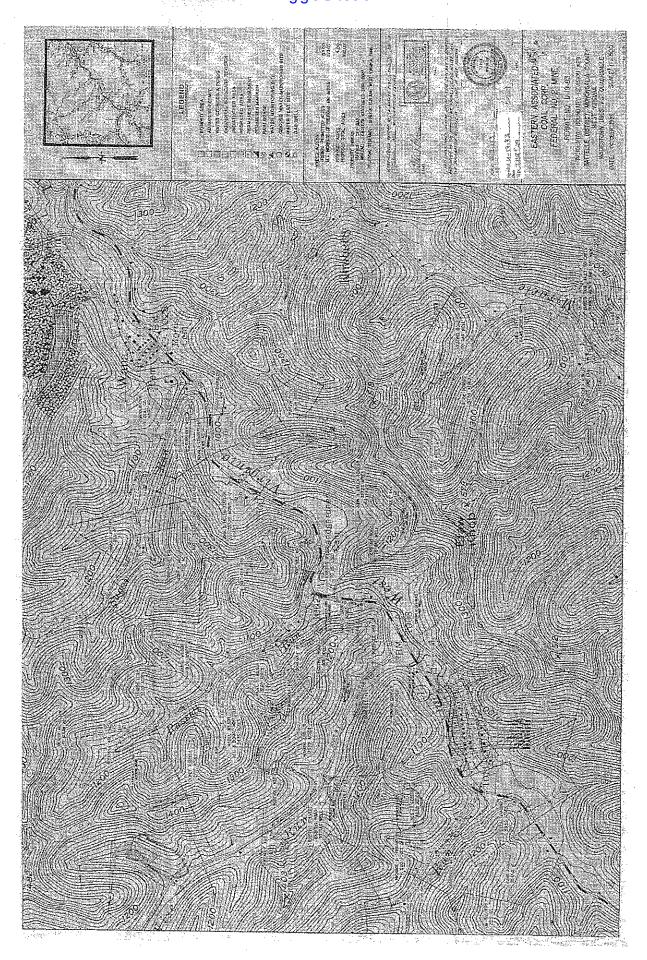
1	•	 1	.	b. Mineral		· · · · · · · · · · · · · · · · · · ·		a. Surface	Tr. Sauci of	13 Door of
				SEE ATTACHMENT 4				SEE ATTACHMENT 4	Name	-
									Street	
			-						Cfty	
•					,				State	
									Z1p	

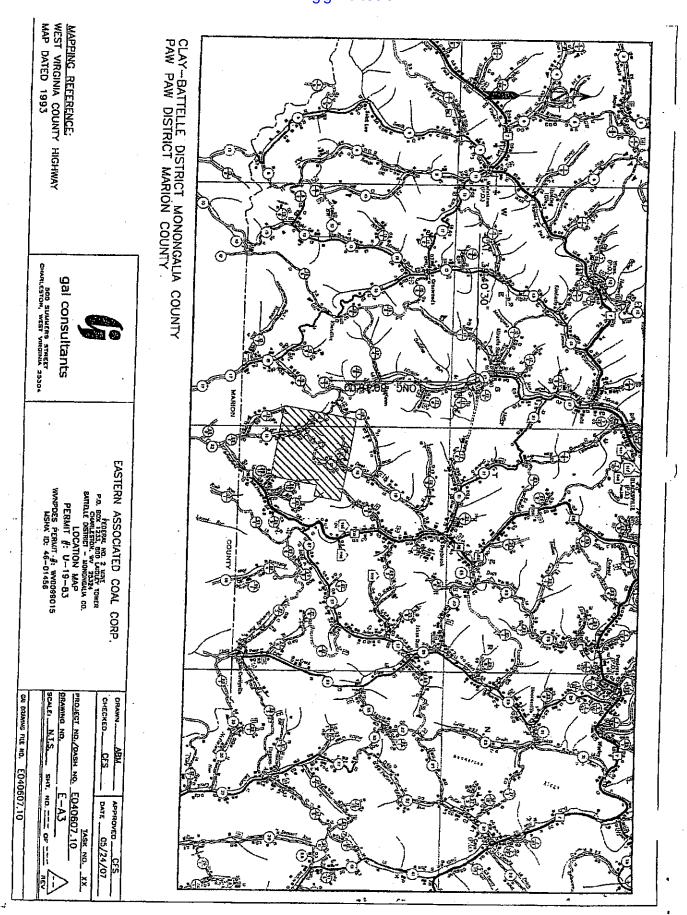
Revised 3 page 3 of


OMNEES OF RECORD OF PROPERTY TO BE MINED

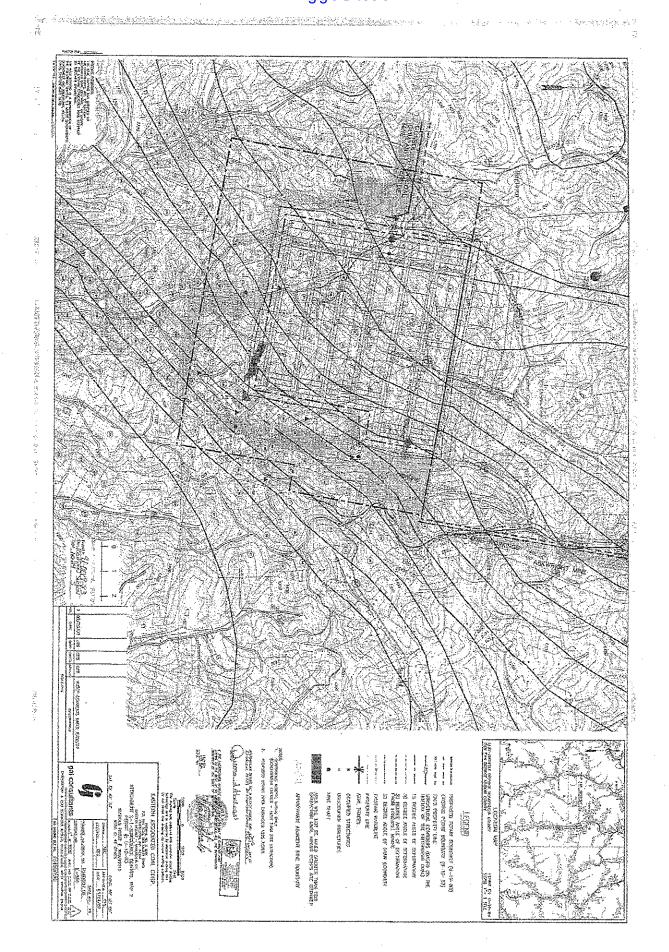
# CHNERS OF RECORD OF PROPERTY TO BE MINED DR-14 FEDERAL #2

NAME	<u>STREET</u>	<u>CITY</u>	STATE, ZIP	COURTHOUSE	RECORDED AT BOOK NO.
heeling Dollar avings and Trust	1315 Market St.	Wheeling	WV 26003	Monongalia	Deed Book (
astern Associated onl Corp.	Koppers Bldg.	Pittsburgh	PA 15219	Monongalia Monongalia	Deed Book (
neeling Dollar nvings and Trust	1315 Market St.	Wheeling	WV 26003	Monongalia	Deed Book 6










# CaSes te 21 21 5 0 20 2 D d 20 30 2 5 9 4 Hilled F 0 6 40 0 2 1 2 7 / 113 nte Erentle 0 6 40 0 2 1 2 7 1 0 3 1 2 4 2 3 8 : 4 19 air Exhibit iment P 1 2 2 4 6 1 6 1 3 3



P RESERVE	After an early a fine as from a fine and an early and a single and a s		and the second s	in the second	
Legal Advertisements   Legal Advertisements   Disasjo	中国的社会的企业。 电容性系统 化二十二十二十二十二十二十二十二十二十二十二十二十二十二十二十二十二十二十二十	44 4 4 4 4 4 4 4 4 4 4 4 4 4 4 4 4 4 4	Nan Sanrér Maka Sanrér Maka Handa Aditad Pulas Aditad Pulas Aditad Pulas Bartir Caspell Daki Hangd Jaki Cangga Jaki Cangga Jaki Hangd Jaki Cangga Jaki Hangd Jaki Cangga Jaki Hangd Jaki Ha	Egrad Cotavaya Belan Roggiri Belan Roggiri Finnas State Altri Sirak Altri Sira	Logal Advertisements
	स्वत्यस्य स्यत्यस्य स्वत्यस्यस्य स्वत्यस्य स्वत्यस्य स्वत्यस्यस्यस्यस्य स्वत्यस्यस्यस्यस्यस्यस्यस्यस्यस्यस्यस्यस्यस्	PULIDARY WAS	The District Control of the Control	Recei   Vissa Recei   Vissa Re	Legal Advettisements
Advertisemants.  19 Pupito Head to the dear 201 (2012) and to the dear 2012 (2012) and to the dear 2012 (2012) and to the dear 2012 (2012) and the dear 201	ARRESEESER 45 45 45 45 45 45 45 45 45 45 45 45 45	Tribute Will Better	Address, W. 1989.	## 1 1 1 1 1 1 1 1 1 1 1 1 1 1 1 1 1 1	Legal Advartisements
Dicomber 72  Dicomber 72  Dicomber 72  Dicomber 72  Dicomber 72  Dicomber 72  Dicomber 73  Dicomber 74  Dicom	स्वस्य द्वेद्वेद्वेद्वेद्वेद्वेद्वेद्वेद्वेद्वे	ANNEGRACIES DE	Land Clabelle Trad Clabelle Tr	Landing Swince  Jinding Swince	
Legal Advartisements  D3412  Titlisters sale of the day	\$\$\$ <b>\$</b>	COLUMN TO A STATE OF THE STATE	THE STATE OF THE S	185 LEGAL Advertisements  202 Cast Ave	ì
Legal Advertisements  Legal Advertisements  11442  TRUSTEE'S SARE OF VALUABLE REAL EXTAB  TRE underlieved shaketest treated by these of the shringly stated as has by the needed by the control of the shringly of citcher. 2000, and the recented by this legal of the control of the recented by the control of the shringly of the control of the recented by the control of the recented by the control of the recented by the control of the shringly of	525-5452 666-666-666-666-666-666-666-666-666-66	Secretary of the secret	See Control of the Co	19015 Legal Advertisements The New Countries We seast Legal Countries W	ν.' 1
Sets sight seems the many time to the many time time.  At 1806 is when the time were coming off to bleas a children her age, tamener eighther many time to the many time time time the many time time to the many time time to the many time time time time time time time time	Nomin 13 years. Vorgets was born in and left the country 128. She fired in Europe ing to he bright state, but years old and 10 years old and Adjantsian, she was an women, "but my works, soing on for oppressed soing on for oppressed to the soing on for oppressed to the soing of	ites-its profits of signature of the in a way suffered the in a way of the first of	wy serio wy	ients	† - -

MR-17-AD

Revised 10/06

# STATE OF WEST VIRGINIA DEPARTMENT OF ENVIRONMENTAL PROTECTION DIVISION OF MINING AND RECLAMATION

### RENEWAL ADVERTISEMENT

INSTRUCTIONS			
This advertisement is for a renewal application for a Chapter 22A, Article 3 permit.	Ad will be published once a week for four successive weeks with six full days between publications.		
Date of Publication:	Final Date of Publication:		

#### **ADVERTISEMENT**

Notice is hereby given that <u>Eastern Associated Coal LLC</u>, <u>P.O. Box 1233, 202</u>

<u>Laidley Tower</u>, 500 <u>Lee Street</u>, <u>Charleston</u>, <u>WV 25324</u> has a permit on file with the Department of Environmental Protection (DEP) for the surface mining of approximately <u>371.93</u> acres and has submitted an application to the DEP, <u>105 South Railroad Street</u>, <u>Philippi</u>, <u>WV 26416</u>, for renewal of Article 3 Permit Number <u>U001983</u> to <u>Deep Mine</u> in the <u>Pittsburgh</u> seam of coal.

The operation is discharging into unnamed tributary of Miracle Run, unnamed tributary of the Right Branch of Miracle Run, Right Branch of Miracle Run, Building Run, Thomas Run, and Honey Run, all of Miracle Run of Dunkard Creek; unnamed tributary of Wise Run, unnamed tributary of Shriver Run, unnamed tributary of Range Run, Sugar Run, Russell Run, Range Run, and Shriver Run, all of the West Virginia Fork of Dunkard Creek; unnamed tributary of Shriver Run, unnamed tributary of Days Run, Shriver Run, Building Run, and Days Run of Dunkard Creek of Monongahela River and is located 3.5 (miles), Southwest of Blacksville in Battelle District of Monongalia County, Longitude 80 ° 16 ' 14 " and Latitude 39 ° 40 ' 30 " (Coordinates from USGS Topographic Map).

MR-17-AD

Revised 10/06

Surface of the area associated herewith is owned by:

	T
NAMENAME	ADDRESS
See Attachment "A"	

<sup>\*</sup>and the mineral associated herewith is owned by:

NAME NAME	ADDRESS
Suncrest Resources, LLC	2550 East Stone Dr., Suite 200, Kingsport, TN 37660

Surface of the area within 100 feet of the permit area is owned by:

NAME	ADDRESS
See Attachment "B"	

<sup>\*</sup>and the mineral within 100 feet of the permit area is owned by:

NAME	ADDRESS
Suncrest Resources, LLC	2550 East Stone Dr., Suite 200, Kingsport, TN 37660
Consolidated Coal Company	P.O. Box 100, Osage, WV 26543

Written comments and/or requests for an informal conference of the permit renewal application shall identify the applicant and application number and will be received by the Permit Supervisor at the DEP address above until \_\_\_\_\_\_\_, or thirty (30) days from date of final publication. A copy of the application will be available for review until \_\_\_\_\_\_\_, or thirty (30) days from date of final publication in the DEP Regional Office located at the address above AND in the Monongalia County Clerk's Office during normal business hours.

DEP Telephone No. (304) 457-3219

Permit No. <u>U001983</u>

Include location map in accordance with 38-2-3.2(b)(2)

<sup>\*</sup>These items are to be completed only for operations involving mineral removal.

Correction # | Date: \(-\G=07

Eastern Associated Coal Corp Federal No. 2 Mine Permit Renewal U-19-83 Renewal Advertisement

# ATTACHMENT "A" (surface owners)

Code Assistante	
Eastern Associated Coal LLC	P.O. Box 1233, Charleston, WV 25324
Ike & Minnie Cook, c/o Norman Brookov	
John Fox, c/o Bonnie Humberson	Route 1, Fairview, WV 26570
Kelli Wilson	339 Blue Goose Road, Fairview, WV 26570
Alfred Fordyce	Route 2, Fairview, WV 26570
Frank E. & Rosina Toothman	Route 1, Box 25A, Fairview, WV 26570
Robert F. & Joyce M. Lunsford	Route 1, Fairview, WV 26570
Jason Shriver	1912 Crossroads RD, Fairview, WV 26570
Dale Gallagher	Route 1, Fairview, WV 26570
James and Joanna Robbins	Route 2, Fairview, WV 26570
Richard E. & Jackie S. Shriver	Route 1, Box 143, Fairview, WV 26570
Dennis Snyder	Route 1, Box 80, Blacksville, WV 26521
Kenneth (Ralph) King	Route 1, Fairview, WV 26570
Kent A, Leonhardt	616 Happy Lane, Fairmont, WV 26554
Edwin D. & Jane C. Michael	325 Baldwin Street, Morgantown, WV 26505
Sara J. Cole	Route 1, Fairview, WV 26570
Russell L. & Virginia Toothman	Route 1, Box 25A, Fairview, WV 26570
Leroy Barr	Route 2, Fairview, WV 26570
Robert Shuman	Morgantown, WV 26505
Richard Shriver	Route 1, Fairview, WV 26570
Janice Stiles	6510 Mason-Dixon Highway, Blacksville, WV
	26521
Dennis Snyder	P.O. Box 103, Pentress, WV 26544
William Conners	Route 1, Fairview, WV 26570
Naomi Tuttle estate, c/o Naomi Lemley	Route 7, Box 130, Fairmont, WV 26554
Brian, William & Kenneth Jr. Nicholson	P.O. Box 1, Normalville, PA 15469
Mary E. McClure	Wana, WV 26590
Gale Freeland	Wana, WV 26590
Bonnie Hostutler, Jackie Wilson, Larry	c/o Sharon Lemley, 2155 Mason Dixon
Wilson & Sharon Lemley	Highway, Core, WV 26541-7211
John Statler	Route1, Wadestown, WV 26589
Howard Shriver	70 Wise Run Road, Wadestown, WV 26590
John Wise	Box 8, Wana, WV 26590
Donald White	9050 Mason Dixon Highway, Wadestown, WV
	26589
Jesse Howard	Route 1, Box C-34, Fairview, WV 26570
Stella Tennant	HC 67, Box 24, Wadestown, WV 26589
Chester DeBerry	Route 1, Box 70, Fairview, WV 26570
Consolidated Natural Gas	Union National Center West, P.O. Box 2868,
	Clarksburg, WV 26302-2868
Douglas Sanders	HC 67, Box 4, Wadestown, WV 26589
David Sago	HC 67, Box 6, Wadestown, WV 26589
James Stiles	Route 1, Box C16, Fairview, WV 26570
Clyde Cottrell	c/o Hampton Cottrell, HC 67, Box 19, Wana,
·	WV 26590
Gary Conner	Rt. 2, Box 40, Fairview, WV 26570
Clark Stiles	605 Lakeview Drive, Parkersburg, WV 26101
Donzel Walls	P.O. Box 245, Blacksville, WV 26521
	1

	<u></u>
170 South Main Street, New Martinsville, WV	
1984 Daybrook Road, Fairview, WV 26570	Mary Lou Berane & Fannie Jarrett
1980 Daybrook Road, Fairview, WV 26570	Emma Michael
1978 Daybrook Road, Fairview, WV 26570	Michael Opyoke
122 Conner School Road, Fairview, WV 26570	Florence Trader
526 Musgrave Street, Clarksburg, WV 26301	Shirley Stieringer
126 Conner School Road, Fairview, WV 26570	Gary Copeland
R.R. 4, Box 162, Ligonier, PA 15658	Jimmy Rinehart
	Mark Gray
540 Upper Days Run Road, Fairview, WV 26570	101101=111101=
P.O. Box 813, Granville, WV 26534	Kevin Brewer
88 DeVine Road, Fairview, WV 26570	Douglas Lancaster
Septon   1   1   1   1   1   1   1   1   1	Joseph Tennant & Robert Berry
434Upper Days Run Road, Fairview, WV	Santadar Luanya
102 Blue Goose Road, Fairview, WV 26570	Gordon Properties
1476 Daybrook Road, Fairview, WV 26570	Bennie Wilson
2207 Daybrook Road, Fairview, WV 26570	Blendine Eddy etal
131 Shriver Run Road, Fairview, WV 26570	Carmel Brookover, Jr. Wilford DeVine
P.O. Box 55, Riggers, AR 72413	Camal Brookover Ir
88 Devine Road, Fairview, WV 26570	Robert Berry Karl Tennant
7 Shriver Run Road, Fairview, WV 26570	Everett Reeves
177 Blue Goose Road, Fairview, WV 26570	Ronnie Moore
19 Shriver Run Road, Fairview, WV 26570	Carl Moore
339 Blue Goose Road, Fairview, WV 26570	Carl Moore
259 Shriver Kun Koad, Fairview, WV 26570	Matt McClain
153 Blue Goose Road, Fairview, WV 26570	Angela Chisler
P.O. Box 86, Fairview, WV 26570	Valliam & Patricia Bunner
1149 Jakes Run Road, Fairview, WV 26570	Richard Francis
67 Smith Road, Morgantown, WV 26501	George Layne & Donna Gamble
8 Shriver Run, Fairview, WV 26570	Norman Brookover
Kt. 1, Box 9, Wadestown, WV 26589	Edward Brown
Kt. 1, Box 11, Wadestown, WV 26589	William Spears
601 Main Street, Follansbee, WV 26037	Albert Roupe
1891 Daybrook Rd., Fairview, WV 26570	Everett Barr
2905 Farm Run Road, Alexanderia, WV 22301	Inge Koch etals
Kt. 1 Box 67, Wadestown, WV 26589	Mary Jane Woodruff
33 Honey Run Road, Fairview, WV 26570	Vemon Toothman
Rt. 1, Box 6-A, Wadestown, WV 26589	Robert Myers
Rt.1, Box 58-A, Wadestown, WV 26589	Haskell Tennant
Kt. 1 Box 60-A, Wadestown, WV 26589	Thomas Walls
Rt. 1, Box C-6, Wadestown, WV 26589	Opal Howard
Rt. 1, Box 5-A, Wadestown, WV 26589	Betty Baird
Route 68, Pentress, WV 26524	Donzel Ammons
Rt. 1, Box C5, Fairview, WV 26570	Roy Chister
Rt. 1, Box 63J, Core, WV 26529	Richard Bartholomew
HC 67, Wadestown, WV 26589	Thomas Sanders Richard Badbelonow
HC 67, Box 4, Wadestown, WV 26589	Arthur Cowell Thomas Sanders
	Home O strike
1.	

ATTACHMENT "A" (surface owners)

Eastern Associated Coal Corp Federal Mo. 2 Mine Permit Renewal U-19-83 Renewal Advertisement

Correction # 1
Date: 11-16-07

Eastern Associated Coal Corp Federal No. 2 Mine Permit Renewal U-19-83 Renewal Advertisement

# ATTACHMENT "A" (surface owners)

Tracy Chisler	c/o Roddy Chisler, 347 Conner School Road, Fairview, WV 26570
Nickolas Zara	727 Upper Days Run Road, Fairview, WV 26570
Gerry Mayfield	35 Mackey Lane, Morgantown, WV 26508
Joseph Shumioff	256 Conner School Road, Fairview, WV 26570
Fred Mason	132 Blue Goose Road, Fairview, WV 26570
John Paul Fox etal	6536 Mason Dixon Highway, Blacksville, WV
	26531
Allen Moore	Box 219 Barrackville, WV 26559.
Jacob Moore	Route 2, Box 276-AA, Fairview, WV 26570
Barbara Shriver	70 Wise Run Road, Wadestown, WV 26590
Jackie Wilson	93 Russell Run Road, Wadestown, WV 26589
L. Douglas Tennant	279 Thomas Run Road, Blacksville, WV 26521
Franklin Chisler	1651 Days Run Road, Fairview, WV 26570
Ronald Ammons	Route 1, Box 66-A, Wadestown, WV 26589
Nova Sheets	Route 1, Box 58, Wadestown, WV 26589
Patty Ann Kassay	1991 Daybrook Road, Fairview, WV 26570
,	
The second secon	
	<del>-</del>
<u> </u>	
	<del> </del>
	*
<del></del>	

ATTACHMENT "A" (surface owners)

					• '	•		
		<u> </u>	80° 19' 42"	39°39'13"	Z∀	80° 20' 00"	38. 45. 10	Z
		<del> </del>	80° 19' 19''	380381411	YA	20° 20' 07"	38.41.18	<del></del>
		<del></del>	80° 20' 12"	38, 38, 34,	XA	"YE 'Y' 008	38. 41. 52	x
		<del>   </del>	16'61'08	38, 38, 32,	WA	100 .91 .08	390 41, 28,,	M
<del></del>			80° 14' 42"	380 101 1311	VA	t0 .61 .08	39° 41° 32"	
		<b> </b>	80. 50. 16	38, 40, 38,,	UA	80، 19، 12،،	39° 42' 00"	<u> </u>
<del></del>	<del></del>		.82 .61 .08	38° 38° 49°	TA	80, 30, 30,,	19.17.81	1
<del></del>	<u> </u>		.44 '61 °08	.99 .66 .66	SA	400 461 -08	39.41.45.	<u></u>
80. 13. 21			18, 30,,	38, 38, 48,,	ЯA	80, 18, 23,,	39.41.57"	S
	38. 40. 30	DAA	80° 18' 52"	38° 38' 57"	DA		300 441 523	ਮ ਮ
80° 14' 12"	28, 38, 42	9AA	80° 19° 20"	30° 40° 06"	qA	80° 18' 12"	38° 42' 08"	<del></del>
80° 13 45"	75 .82 .60	OAA	80. 13. 13	38° 40' 22"	OA	"75 '61 '08		<u> </u>
.gl .gl .gg	39° 38' 44"	NAA	80° 20' 24"	380 40.41"	NA	80. 16, 25,,	38. 45 . 55	<u> </u>
45, 33, 33,	38, 40, 50,,	MAA	80° 20' 12"	38. 40, 28.,	MA	"G1 'G1 '08	39° 42' 20"	N N
80. 14. 05	38° 38' 08"	JAA	80. 43. 52	380 40, 31	7∀	80, 20, 08,	38° 38° 20"	WW
461 121 008	38, 38, 25,,	AAK	80° 18' 22"	390 40, 09,,	VK VK	80. 14. 51	39° 42' 10"	7
80.12,14"	39° 40' 06"	LAA		39° 40' 30"	LA	80. 13. 00.	38. 41. 05	K
80, 13, 22,	39° 39' 38"	IAA	49, 49, 42n	38, 48, 28,,	1A		38. 40. 12	
80.12.05	38, 38, 55,,	HAA	80° 20' 14"	33. 40, 20.	HA	"7E '71 '08	380 441 4311	
.89 .13 28	38, 38, 43,,	9AA	80. 50. 13	33. 40. 22	ĐA HA	.00 '81 °08	39° 41' 00"	Н
80° 13' 02"	38, 38, 28,,	∃AA	"Gr '8r º08	390 401 4011		80° 18' 10"	39° 38' 10"	9
80° 13' 47"	39° 40' 05"	AAE	80, 18, 48,,	39. 41. 02.	₹A	80° 15' 30"	38, 23,	
80. 14. 58	38, 38, 33	DAA	180°18' 46"	390 411 0211	ЗA	80. 16. 33.,	38. 38. 43	3
"03 'Ar "08	38, 38, 38,,	DAA	80. 50. 15		GA	"IL'31 º08	.,12 .62 .62	a
07 .6L 008	39° 39' 03"	AAB	"15 '91 '08	39. 41, 46%		00 .91 .08	39° 40' 18"	3
80. 13. 05	38, 38, 28,,	AAA		39° 41' 22"	8A	80, 12, 20.,	39°40' 05"	8
LONGITUDE	EATITUDE	LOCATION	80. 18, 00	39° 40' 30"	AA	80.16, 32,,	380 40, 30,,	A
	,	- WOLLADO!	LONGITUDE	3GUTITA1	LOCATION	LONGITUDE	<b>30UTITA</b> J	MOLIAGOL

Eastern Associated Coal Corp Federal No. 2 Mine Permit Renewal U-19-83 Renewal Advertisement

### Exhibit B

Said Strata Mine Services, LLC, Invoices, denoting Purchase Order No. 611673-0755, dated March 13, 2012, and related Invoice Nos. SI13769, SI13770, SI13771, SI13830, SI13831 and SI14077 denoting the materials and labor provided, the date of the provision of such materials and labor, the contract price, payments thereon and amounts owed, affixed hereto.

PM #24 (204) 280-0580 (204) 240-3820 FROM: BRENDA TEDDER EAX NUHBER PLEASE DIRECT QUESTIONS TO THE PURCHASING CONTACT LISTED BELOW ORIGINAL BILL OF LADING OR SHIPPING RECEIPT AND COPY OF PREPAID CHARGE WITHOUT NOTICE TO SELLER AND WILL BE MODIFIED FROM TIME TO CHARGE WITHOUT NOTICE TO SELLER AND WILL BE MODIFIED FROM TIME TO CHARGE WITHOUT NOTICE TO SELLER AND WILL BE MODIFIED FROM TIME TO THE TO 00.000.0> SEND ORIGINAL BILL OF LADING OR SHIPPING RECEIPT AND COPY OF PREPAID THUCHA MATOT 1 OF 3944 END OF PURCHASE ORDER MATERIALS TO BE DELIVERED WEEK OF PLANKED INSTALLATION FOR WEEK OF PPRIL 2, 2012. \* REQUIRED, 03/26/2012 \*\*\* 90'T LN 1 EA UNIT PRICE DESCRIPTION YTITHAUP LINE DRIT TRANS HETHOD: SUPPLIER TRUCK EAX: 1-276-991-1025 .....AIV AIHS..... AY SEREI KICHTYNDZ FRI CHARGES: PREPAID BUT CHARGED TO STRATA MINE SERVICES, LLC 2YAG DE NI TSM TERMS: HUTUALLY DEFINED VENDOR ADDRESS: PHONE: (304) 449-1911 PHONE: (514) 275-5600 £2199-99199 PA SEB78-0144 ntines (a frameworks) and arabitest and executioners. **LYISAIEM** ٥ĸ ENSTERN ASSOCIATED COAL, LLC A SUBSIDIARY OF PATRIOT COAL CORPORATION PATRIOT COAL CORPORATION TO. BOX 66823 EASTERN ASSOCIATED COAL, LLC FEDERAL AS WAREHOUSE 1044 HIRACLE RUN ROAD 957673-0755 109 PURCHASE ORDER HUNBER 101 9IHZ INACICE 10: ORDER DATE: 03/13/15 PURCHASE ORDER PRINT DATE: 03/13/12 14:35



Strata Mine Services, LLC. a subsidiary of Strata Worldwide, LLC WORLDWIDE 8995 Roswell Road Sandy Springs, GA 30350

740,695,6880

INVOICE

Invoice Number: SI13769

Invoice Date: 06/29/12

Page: 1

To: Eastern Associated Coal, LLC (Federal) Patriot Coal Federal #2 Mine PO BOx 66823 St Louis, MO 63166-6823

Ship

To: Eastern Associated Coal, LLC Federal #2 Warehouse 1044 Miracle Run Road Fairview, WV 26670-0144

Del. Ticket # Ship Via

Ship Date

Due Date Terms

03/16/12 07/29/12 Net 30 Days Customer ID

PATRIOT COAL-FEDERAL

P.O. Number P.O. Date

611673-0755 03/16/12 Our Order No. SQ3527 Dan Conaway

SalesPerson Job#

J3392

tem/Description Quantity **Unit Price Total Price** PANELS-4X20 1,600 11.60 18,560.00 4'x20' Panels

Ameunt Subject to Select Tax Ameunt Exempt from Siles Tax & Silutotal Strate-Mine Senines, LLC U.S. Bank P.O. Bek 809010 Chicago, L. 60680-9010 18 560 00 18 560 00 Wire late SWIFT# BRBTUS33XXX Robing #091030522 Acc# 104790508576 Total ShibuSb 18.560.00 Mail to: 8995 Roswell Rd; Sandy Springs, GA 30350



Strata Mine Services, LLC. a subsidiary of Strata Worldwide, LLC 8995 Roswell Road Sandy Springs, GA 30350

740.695,6880

#### INVOICE

Invoice Number: SI13770

Invoice Date: 06/29/12

Page: 1

Bill

To: Eastern Associated Coal, LLC (Federal) Patriot Coal Federal #2 Mine PO BOx 66823 St Louis, MO 63166-6823

Ship

To: Eastern Associated Coal, LLC Federal #2 Warehouse 1044 Miracle Run Road Fairview, WV 26570-0144

Del. Ticket# Ship Via

Terms

Ship Date 03/16/12 Due Date 07/29/12

Net 30 Days

Customer ID

PATRIOT COAL-FEDERAL

P.O. Number P.O. Date Our Order No. SO3527

611673-0755 03/16/12

SalesPerson Dan Conaway Job#

**J3392** 

Item/Description Quantity Unit Price **Total Price** .BR-UG SUPER 24.5 41.6702 1,020.92 Underground Supervisor BR-UG-HOUR 84.5 35.88 3,031.86 Underground Hours BR-UG-HOUR 31.5 53.82 1,695.33 Underground Hours OT **BR-MOTEL** 11 105.00 1,155.00 Motel/Per Diem

Remit Amount Subject to Sales Tax Amount Excinpt from Sales Tax Strata Mine Services, LLC Wires/ACH: U.S. Bank R.O. Box 809010 Chicago, 1L 60680-9910 

Mail to: 8995 Roswell Rd, Sandy Springs, GA 38350



RATA

Strata Mine Services, LLC.

a subsidiary of Strata Worldwide, LLC

8995 Roswell Road

Sandy Springs, GA 30350

740.695.6880

INVOICE

Invoice Number: SI13771

Invoice Date: 06/29/12

Page: 1

Bill

To: Eastern Associated Coal, LLC (Federal)
Patriot Coal Federal #2 Mine
PO BOx 66823
St Louis, MO 63166-6823

Ship

To: Eastern Associated Coal, LLC Federal #2 Warehouse 1044 Miracle Run Road Fairview, WV 26570-0144

Del. Ticket # Ship Via

Ship Date 03/16/12
Due Date 07/29/12
Terms Net 30 Days

Customer ID

PATRIOT COAL-FEDERAL

P.O. Number 611673-0755
P.O. Date 03/16/12
Our Order No. SO3527
SalesPerson Job # J3392

tem/Description Quantity Unit Price Total Price
FREIGHT 2 900.00 1,800.00
FREIGHT

Remit Strate-Mine Services/ELSC Amount Exempt from Sales Tax: \$0.00.
Wines/AGH U.S. Benk Amount Exempt from Sales Tax: \$1,800.00.
P.C. Box 8090.10 Subtofal: 1,800.00.
Chicago: ILS 6680.90.10 Total Sales Tax: \$2,900.00.

[Wife Info: SWIFT # BRIGHES 33XXX Routing # 09.1000/02/22 Acc# 104790508575 Total in USD: 1,800.00.

[Procks: Mail to: 8995-Roswell Rd]: Sandy Springs 354.30350



740.695.6880

INVOICE

Invoice Number: SI13830

Invoice Date: 06/29/12

Page: 1

Bill

To: Eastern Associated Coal, LLC (Federal) Patriot Coal Federal #2 Mine PO BOx 66823 St Louis, MO 63166-6823

Ship

To: Eastern Associated Coal, LLC Federal #2 Warehouse 1044 Miracie Run Road Fairview, WV 26570-0144

Del. Ticket# Ship Via

Ship Date 03/16/12 Due Date 07/29/12 Terms Net 30 Days

**BILLABLE PRODUCTIONS SUPPLIES** 

Customer ID

PATRIOT COAL-FEDERAL

506,36

506.36

P.O. Number P.O. Date Our Order No. SO3527 SalesPerson

611673-0755 03/16/12 Dan Conaway

J3392

Job# tem/Description Quantity Unit Price Total Price BR-UG SUPER 40 41.67 1,666,80 Underground Supervisor BR-UG SUPER 5.5 62,51091 343.81 Underground Supervisor OT .BR-UG-HOUR 179.5 35.88 6,440,46 **Underground** Hours BR-UG-HOUR 30 53.82 1,614.60 Underground Hours OT **BR-MOTEL** 12 105.00 1,260.00 Motel/Per Diem 'UMP - GUNITE 200.00 00.008 **GUNITE PUMP** DJR-SUP

	Remit Strata:Wije:Services, ELC: Amount Subjective Sales Tax 0.00 Wines/ACH: U.S. Back: Amount Exempt Tropic Sales Tax 2.632.03
	NOMIN Streta:Wije:Services EEC Amount Subjectio Sales Tax 0.00
	U.S. Back Amount Exempting Sales Tax 2.632.03
	P.O. Box 809000 12 63203
	Francisco de la composition della composition de
Į	
	Chicago E6088 9010 Fotal Salas Tax: 0.00
	Wire lafo: SWIFF # BRBTUSSXXX Regulator# neargonage Agent to you specific Joseph USD: 12.632:03
	Wire lara SWIFT # 6R8TUS33XXX Rauting # 091000022 Acc# 104790508576

Mall to: 8996 Roswell Rd, Sandy Springs, GA 30350



740.695.6880

INVOICE

Invoice Number: \$113831

Invoice Date: 08/29/12

Page: 1

Bil)

To: Eastern Associated Coal, LLC (Federal) Patriot Coal Federal #2 Mine PO BOx 66823 St Louis, MO 63166-6823

Ship

To: Eastern Associated Coal, LLC Federal #2 Warehouse 1044 Miracle Run Road Fairview, WV 26570-0144

Del. Ticket # Ship Via

Terms

Ship Date Due Date

03/16/12 07/29/12 Net 30 Days Customer ID

**PATRIOT COAL-FEDERAL** 

P.O. Number 611673-0755 P.O. Date 03/16/12 Our Order No. SO3527 SalesPerson

Dan Conaway

Job#

J3392

tem/Description Quantity **Unit Price Total Price** FREIGHT 900.00 1 900.00 **FREIGHT** 

Remit Wires/ACH: U.S.:Bank U.S.:Bank  Remit Amount-Subject to Sales Tax: Amount-Remip/from Sales Tax:	
	G
,我们就是一个大大大大大大大大大大大大大大大大大大大大大大大大大大大大大大大大大大大大	The second secon
Strata Mine Services: LLC: Amount Subject to Sales raz:	ממים
,我们就是一个大型,我们就是一个大型,我们就是一个大型,我们就是一个大型,我们就是一个大型,我们就是一个大型,这个大型,我们就是一个大型,这个大型,这个大型,不	
。	
,我们就是一个一个一个一个一个一个一个一个一个一个一个一个一个一个一个一个一个一个一个	
U.S. Bank Amount Exempt from Sales Tax	900.00
,我们就是我们的人,我们是他是我们是我们的现在表面,我们就是我们的人,我们就是这个人,我们就是我们的人,我们就是我们的人,我们就是我们的人,我们就会这个人的人, 第一章	最大がない さんこうぎゃく ちゃんしょう
P Cr Box \$0 904 0 Sumofair	
	909.00
	A
Chicago II 60680 90 10 Tobal Salus Tax:	
Guicago II 60080 90 In	0.00
	V. V. U.
WireInfo. SVIIGT # BRBTUS33XXX Routing #10416000022 Act# 104780508876 Total in USD:	
	900.00
TO A CONTRACTOR OF THE PROPERTY OF THE PROPERT	
一大大学的大学的大学的大学的大学的大学的大学的大学的大学的大学的大学的大学的大学的	Contract and an arrangement
上上,只是这种的大型的大型,我们就是这种的人,就是这种的人,我们就是这个人的人,我们就是这个人的人,我们就是这个人的人,不是一个人的人,也是这个人的人,也不是一	TO BE SEED OF THE
	A
TO DECEMBE A STATE OF THE PROPERTY OF THE PROP	
Checks: Mail to: 8995 Roswell Pid Sandy Scales CA-Marc	Mark States and States and
上下的4.4.1.1.1.1.1.1.1.1.1.1.1.1.1.1.1.1.1.1	30.0°



740.695.6880

INVOICE

Invoice Number: SI14077

Invoice Date: 07/31/12

Page: 1

Bill

To: Eastern Associated Coal, LLC (Federal) Patriot Coal Federal #2 Mine PO BOx 66823 St Louis, MO 63166-6823

Ship

To: Eastern Associated Coal, LLC Federal #2 Warehouse 1044 Miracle Run Road Fairview, WV 26570-0144

Del. Ticket# Ship Via

Ship Date

03/16/12 Due Date 08/30/12 Terms Net 30 Days Customer ID P.O. Number

PATRIOT GOAL-FEDERAL 611673-0755

P.O. Date Our Order No. SO3527

03/16/12 Dan Conaway

SalesPerson Job#

J3392

tem/Description Quantity Unit Price **Total Price** FREIGHT 1 700.00 700.00 FREIGHT

Remit	
Strata Mine Services LLG.	Amount Subject to Sales Tex: // 0.00
Trees and the contract of the	Amount Subject to Sales Tax:
An A	nount Exempt from Seles Tax: 700.00
F.O. Box 809010	Subtotal:
Chicago, IL 60680;9010	Total Sales Tax:
Wire Info: SWIFT#: BRBTUS33XXX: Routing # 091000022 Acc#:1	nazoneno eza - stotalan USD 700.00
The state of the s	U418U0U0070
Checks: Mail to: 8995 Roswell Dr. Sandy Spering CA 2025	
Checks: Mail to: 8995 Roswell Rd, Sandy Springs, GA 30350	

10/04/2012 10:41

3043675448

MARION COUNTY CLERKY

PAGE 02/02

Instrument 201200014344 Book Page 15 106

## Notice of Mechanic's Lien

To: Wesbanco Bank, Inc., f/k/a
Wheeling Dollar Savings & Trust Co.
One Bank Plaza
Wheeling, WV 26003

Suncrest Resources, LLC 13905 MacCorkle Avenue, East One Carbon Center, Suite 100 Chesapeake, WV 25315

Patriot Coal Corporation 500 Lee Street, East, Suite 202 Charleston, WV 25301

Eastern Associated Coal, LLC 500 Lee Street, East, Suite 202 Charleston, WV 25301

201200014344
Filed for Record in
MARION COUNTY, NV
JANICE COSCO, COUNTY CLERK
10-04-2012 At 10:37 am.
MECH LIEN 42.00
Book 15 Pase 106 - 139

You will please take notice that the undersigned, Strata Mine Services, LLC, a subsidiary of Strata Worldwide, LLC, 67925 Bay Berry Drive, Saint Clairsville, Ohio 43950, a Georgia corporation, has furnished work and materials to you, by and through your agents, Eastern Associated Coal, LLC, a wholly owned subsidiary of Patriot Coal Corporation and/or Patriot Coal Corporation, for the following project; Eastern Associated Coal, LLC – Federal No. 2 Mine, Monongalia County and Marion County, West Virginia, and more particularly described in Exhibit A, attached hereto, and the said work and materials were of the nature and were furnished on the dates and in the quantities and at the price as shown in the following invoices, attached hereto as Exhibit B.

You are further notified that the undersigned has not been paid the sum of \$41,495.14, exclusive of finance charges, and that it claims a lien upon your interest in the said lots or tracts of land and upon the buildings, structures and improvements thereon, to secure the payment of said sum.

### Exhibit A

Please see Permit Details, attached hereto, setting forth the permit information issued to Eastern Associated Coal, LLC, formerly known as Eastern Associated Coal Corporation, and more particularly describing the Federal No. 2 Mine, in the Pittsburgh Coal Seam, Clay-Battle Managerial District, Monongalia County, West Virginia, and such mine and related facilities extending into the surface and Pittsburgh Coal Seam, Paw Paw District, Marion County, West Virginia, including Permit Details, U001983, providing the approximate latitude (39° 40'30") and longitude (80° 16'0" to 14") for the subject real property, as well as State of West Virginia Department of Natural Resources Application for Surface Effects of Underground Mining, attached hereto and incorporated herein, as well as Renewal Advertisement indicating the owners of said real property and mineral interests as well as a depiction of the area comprising Federal Mine No. 2.

0/2/12

Permit Details

### **Permit Details**

			(1)	Pern	nit			
				will				
PERMI			EASTER	N ASS	OCIATED	COAL, L	.LC	
DEP O			OMR					
PERMI			U001983	3				
ISSUE	DATE	·	02/02/83					
EXPIRA	ATION DATI	<u> </u>	02/02/13					
FACILIT	TY NAME		Federal #	2 Mine	<b>&gt;</b>			
	IAL ACRES		53					
DISTUR	RBED ACRE	S	350.0000	)	· -			
RECLA	IMED ACR	ES						
CURRE	NT ACRES		381.6					
			(1)Per	mit Sí	tatus			
OPEN/0	CLOSED		0		<del></del>	• • • • • • • • • • • • • • • • • • • •	<u> </u>	
STATUS	3		AM-A	ctive, I	Moving Coa	- <u>-</u>		
		(1)	Permit Ad					
	AC	CTIVITY	BEGIN DATE END DA			END DATE		
Longwal	I - Undergro	ound		02/02/	1983			
,			(72) Pern	nit Ac	tivities			
OFFICE	ACRES ADDED	ACRES DELETED	MILEST	ONE	DATE		COMMENT	
OMR	0	0	Revision		09/11/97	Permit	Revised-11	
OMR	4.95	0	Incidental Boundary Revision		09/17/97 Incidental Boundary Revision-34		tal Boundary	
OMR	1	2.3	Incidental Boundary Revision		10/08/97	Incidental Boundary Revision-32		
	<u> </u>		incidental Boundary Revision			Incidental Boundary Revision-35		
	0.34	0.34	Boundary		10/31/97			
OMR OMR	0.34 5.9	0.34	Boundary	_	10/31/97	Revision	n-35 al Boundary	

OMR	4.6	0	Boundary Revision	01/27/98	Incidental Boundary Revision-36
OMR	0	0	Renewal	02/02/98	Permit Renewed-1
OMR	4	0	Incidental Boundary Revision	04/20/98	Incidental Boundary Revision
OMR	2.75	0	Incidental Boundary Revision	04/20/98	Incidental Boundary Revision
OMR	7.35	0	Incidental Boundary Revision	09/17/98	Incidental Boundary Revision-39
OMR	4	4	Incidental Boundary Revision	11/09/98	Incidental Boundary Revision-40
OMR	0	0	Revision	11/30/98	Permit Revised-13
OMR	0	0	Revision	01/13/99	Permit Revised-15
OMR	17.6	0	Incidental Boundary Revision	02/24/99	Incidental Boundary Revision-41
OMR	4	0	Incidental Boundary Revision	04/12/99	Incidental Boundary Revision-42
OMR	0	0	Revision	06/08/99	Permit Revised-16
OMR	0	0	Permit Transfer	07/26/99	Transfer Ownership Only - Eastern Associated Coal
OMR	0	0	Revision	08/16/99	Permit Revised-14
OMR	10.25	0	Incidental Boundary Revision	09/14/99	Incidental Boundary Revision-43
OMR	0	0	Permit Transfer	09/20/99	Transfer Ownership Only - Eastern Associated Coal
OMR	0	0	Permit Transfer	09/22/99	Transfer Ownership Only - Eastern Associated Coal
OMR	4.95	0	Incidental Boundary Revision	04/17/00	Incidental Boundary Revision-44
OMR	3	0	Incidental Boundary Revision	04/18/00	Incidental Boundary Revision-45
OMR	2.75	0	Incidental Boundary Revision	11/16/00	Incidental Boundary Revision-47
OMR	2	0	Incidental Boundary Revision	11/20/00	Incidental Boundary Revision-48
	<del>i</del>		· · · · · · · · · · · · · · · · · · ·	-	

0/2/12

_		•			
OMR	OMR 0.3 0 Incidental Boundary 12/26 Revision		12/26/00	Incidental Boundary Revision-49	
OMR	0	0	Revision	01/16/01	Permit Revised-17
OMR	6	0	Incidental Boundary Revision	08/16/01	Incidental Boundary Revision-50
OMR	3	0	Incidental Boundary Revision	08/20/01	Incidental Boundary Revision-51
OMR	0.4	0	Incidental Boundary Revision	01/24/02	Incidental Boundary Revision-52
OMR	5	0	Incidental Boundary Revision	05/21/02	Incidental Boundary Revision-53
OMR	0	0	Renewal Letter	07/11/02	PRINTED RENEWAL LETTER
OMR	0	0	Revision	10/16/02	Permit Revised-18
OMR	17	0	Incidental Boundary Revision	12/26/02	Incidental Boundary Revision-55
OMR	0	0	Renewal	01/27/03	Permit Renewed-2
OMR	3	0	Incidental Boundary Revision	01/29/03	
OMR	0	0	Revision	02/10/03	Permit Revised-19
OMR	0.15	0.15	Incidental Boundary Revision	03/04/03	Incidental Boundary Revision-60
OMR	0.75	0	incidental Boundary Revision	04/08/03	Incidental Boundary Revision-56
OMR	3	0	Incidental Boundary Revision	04/08/03	Incidental Boundary Revision-57
OMR	4	0	Incidental Boundary Revision	04/21/03	Incidental Boundary Revision-58
OMR	4.65	0	Incidental Boundary Revision		Incidental Boundary Revision-59
OMR	4.85	0	Incidental Boundary Revision	08/21/03	Incidental Boundary Revision-61
OMR	17.59	0	Incidental Boundary Revision		Incidental Boundary Revision-62

## CaSaste2152150202 Dd2c3021594-HilledF08dD02127/113nteEerde08dD02127103124238:4191airE20loicuitment Pf-942666973

0/2/12

Permit Details

OMR	4.85	O O	Incidental Boundary Revision	01/07/04	Incidental Boundary Revision-63
OMR	0	0	Revision	02/03/04	Permit Revised-20
OMR	0	T <sub>a</sub>	Revision	<del></del>	Permit Rovised-21
OMR	9	0	Incidental Boundary Revision	09/16/04	fratelantal Classical
OMR	0	0	Revision	06/02/05	Permit Revised - 22
OMR	8.85	Q	Incidental Boundary Revision	09/29/05	Incidental Boundary Revision
OMR	3.89	O	incidental Boundary Revision	11/23/05	Incidental Boundary Revision
OMR	0	0	Revision	12/09/05	Permit Revised
OMR	2.56	2.56	Incidental Boundary Revision	02/22/06	Incidental Boundary Revision
OMR	0.33	0.76	Incidental Boundary Revision	04/19/06	Incidental Boundary Revision
OMR	14,43	0.	Incidental Boundary Revision	11/09/06	Incidental Boundary Revision
OMR	0	0	Permit Transfer	01/22/07	Transfer - Eastern Associated Coal, Llc
OMR	2.93	0	Incidental Boundary Revision	01/31/07	Incidental Boundary Revision
OMR	5	0	Incidental Boundary Revision	03/01/07	Incidental Boundary Revision
OMR	0	8.63	Incidental Boundary Revision	10/29/07	Incidental Boundary Revision
OMR	O	0	Renewal Letter	02/01/08	PRINTED RENEWAL LETTER
OMR	0	0	Renewal Letter	02/01/08	PRINTED RENEWAL LETTER
OMR	0	0	Renewal		Permit Renewed
OMR	<u>0</u>	0	Revision	03/25/08	Permit Revised
OMR	7.5	O	Incidental Boundary Revision	06/06/08	Incidental Boundary Revision
. Str. J. v.			inil dələğə etm2pərmir idətli		Transfer Ownership Only -

0/2/12

Permit Details

			Pern	nit Details.		4		
OMR	0	0	٠	Permit Tr	ansfer	07/23/08	Eastern Associa	ated Coal,
OMR	DMR 0 0		Permit Tran		ansfer	09/05/08	Transfer Ownership Only Eastern Associated Coa	
OMR	0.6	0.6		Incidental Boundary Revision		09/11/08	Incidental Bound Revision	dary
OMR	0	o	<del>,,,,,,,,,,,,,,,,,,,,,,,,,,,,,,,,,,,,,</del>	Permit Tr	ansfer	10/14/08	Transfer Owners Eastern Associa	
OMR	0	Ö		Revision		03/12/09	Permit Revised	
OMR	10.8	0:		Incidental Boundary Revision		03/24/09	Incidental Bound Revision	dary
OMR	О	o.		Renewal	Letter	07/12/12	emailed - lpsmith@patriot	coal.com
***				(2) L	and Us	165		
Postmii	ning Land L	lse		Indu	strial / C	ommercial		Acres:
Postmi	ning Land L	se		Hay	land or F	asture		Acres:
Permit 1	Variance	<del>- Wasanana</del>	Acrea	ige Limitat	/arianc  lon			***************************************
	Variance	*· <del>***********************************</del>	·	eam draina	······································	ol	<del>, , , , , , , , , , , , , , , , , , , </del>	
	Variance			······································	***************************************	comment f	ield)	***************************************
Permit '	Variance		·	m Relocati			· · · · · · · · · · · · · · · · · · ·	<del></del>
Permit '	Variance		Withi	n 100 feet	of a stre	am		
Permit '	Variance		Withi	thin 100 feet of public road right of way				
Permit '	Variance		Withi	n 300 feet	of an occ	cupied dwe	lling	**************************************
			···	(2) Co	unty/(	Žuad		
County:	Monongali	a			Quad:	BLACKSVI	LLE	
County	Monongali	a			Quad:	WADESTO	NW	
				(31) insp	ectabl	: Units	:	-
INSPEC	CTABLE UN	IIT COI	DE			TYPE		
ENTIRE						Surfaç	e Coal Mine	
011	2//#				***************************************	Water	Outfall	
001						Water	Outfall	
002						Water	Outfall	· · · · · · · · · · · · · · · · · · ·
003					**************************************	Water	Outfall	
003		004						

0/2/12 Permit Details

007		Water Outfall		
012		Water Outfall		
015		Water Outfall		
014		Water Outfall		
019		Water Outfall		
420		Water Outfall		
021		Water Outfall		
10		Water Outfall		
022		Water Outfall		
023		Water Outfall		
024		Water Outfall		
025		Water Outfall	·	
026		Water Outfall		
402		Water Outfall		
008		Water Outfall		
027		Water Outfall		
028		Water Outfall		
005		Water Outfall		
006		Water Outfall		
009		Water Outfall		
010		Water Outfall		
016		Water Outfall		
013		Water Outfall		
017		Water Outfall		
018		Water Outfall		
(1) Perm	nit Geogra	phy	···	
INSPECTABLE UNIT CODE:	ENTIRE	Show Ma		
MAGISTERIAL DIST:	BATTELLE	/ CLAY		
NEAREST POST OFFICE:	BLACKSVI			
LATITUDE:	000"			
LONGITUDE:	80° 16'0"			
COUNTY:	Monongalia			
USWRC WATERSHED:	Dunkard Cr	eek		

Click here to see Inspection Details

Click here to see Violation Details

. DR-14	
Revised 3-81 page 1 of 11 Page 1 of 1982	
124.	
SEP 20	
SEP SEP SEPERATE SEPE	3
DEPAR	TM
PATE O	- क



145E Federal #2 Mine

STATE OF WEST VIRGINIA
DEPARTMENT OF NATURAL RESOURCES

DATE SEPTEMBER 16, 1981

### Application for Surface Effects of Underground Mining

1	Pormit Analiansk mass			<del></del>
* •	remit Appricant EAST	ERN ASSOCIATED CO	DAL CORPORATION	(412) 288-8201
	KOPI	ERS BUILDING		Telephone No.
			Street or Post (	ffice
	PITI	SBURGH City	PENNSYLVANIA	15219
		City	State	Zip
2.	a. Name of Proposed		<del></del>	
	b. Department of Min	es I.D.# (if any	D-4563	_
3.	( )Sole Proprietorship	( )Partno ( )Assoc	ership ( iation (	x)Corporation )Agency
4.	Location of the opera	tion:		
	MON	ONGALIA CL	AY - BATTELLE	BLACKSVILLE Nearest Post Office
		oodiicy	rag. DISC.	nearest Post Utilce
	Long	itude 80" 16' 00'	<u>'</u> Latitude	39° 40' 30"
5.	Coal Seam to be Mined	PITTSBURGH COA	L SEAM	
6.	Type of Operation:	( ) Up-dip Mining	(* ) Do	wn-dip Mining
7.	Drainage Pattern			• •
	MIRACLE RUN	DUNKARD (	REEK	MONONGAHELA
	Receiving Stream	Tributa	ry of	Watershed
8.	Total Acres to be Dis	turbed:53	Total	Bond: <u>\$53,000.00</u>
9.	Insert the following			to this form.
	( <sup>x</sup> )Legal Ad. (Sample Copy)	(*)Insurance Certificate	( )Other	(Specify)
	ATTACHMENT 2	ATTACHMENT 3		
		FOR DNR USE ON	LŸ	
(	( )PROOF OF PUBLICATION DATE REC.	·	( )BOND APPRODATE REC.	DVAL

DR-14 Revised 3 page 2 of				
10.	Performance Bond	i (\$10,000 Minimum	1)	
	Complete Item "	a <sup>n</sup> or "b"	•	
	a. Full Permit	Bond:		
	Total Pen	nit Area 53 Acres	x \$1,000.00/	AC = \$ 53,000.00 Required Bond
	Type of Bo	ond:		
	(3	s) SuretyBonding	Safeco   Company	Bond Number
	(	) Collateral	( ) Cashiers Chec ( ) Certificate ( ( ) Other (Speci	ck # of Deposit # fy)
		) Escrow Account	( )	Self Bonding
	(	) Combination	Spec	ify
	b. Incremental	Permit Bond NA	·	· .
	Total Perm	it AreaAcres	X \$1,000.00/A	AC = \$ 000.00 Required Bond
	the propos	ing posted for in al map. This inc bond is posted in	rement consists of	as indicated on acres
	Type of Bo	nd:		
	(	) Surety Bonding	Company	Bond Number
	(	) Collateral		
		( ) Cashiers C! ( ) Certificate	neck # e of Deposit #	
	(	) Escrow Account	( ) s	elf Bonding
	(	) Combination		
•	**NOTE** Resubm this p	it this page for e ermit.	Speci each additional in	ry crement to be bonded under
11.	Filing Fee:		<u>\$</u>	500.00
	( ) Cashiers Check	( <sub>X</sub> ) Certified Check		0340 x Number

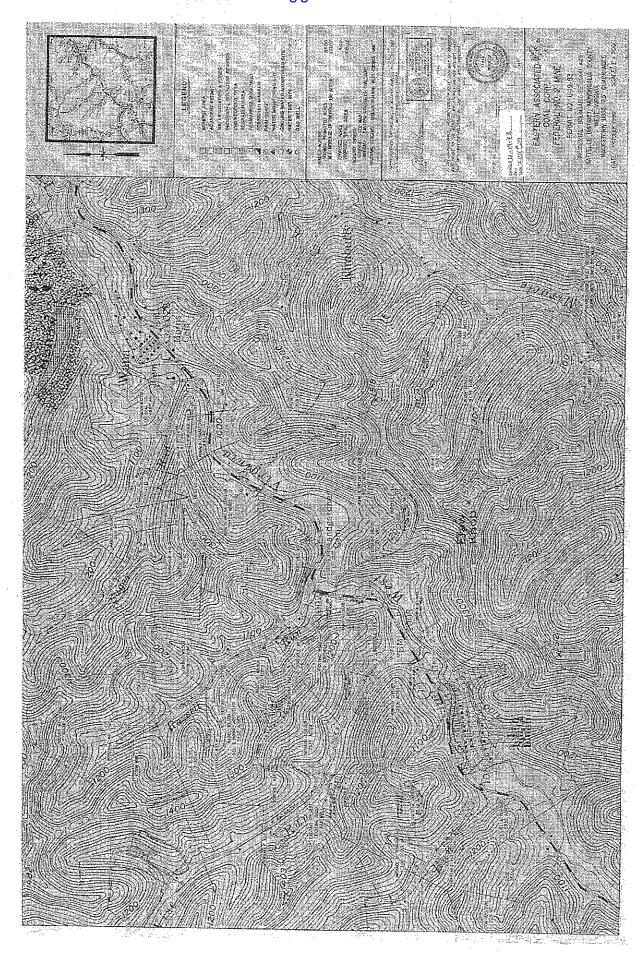
b. Mineral	12. Owner of r
SEE ATTACHMENT 4	12. Owner of record of the property to be mined:  Name  a. Surface SEE ATTACHMENT 4
	Street
	City
	State
	Z1p

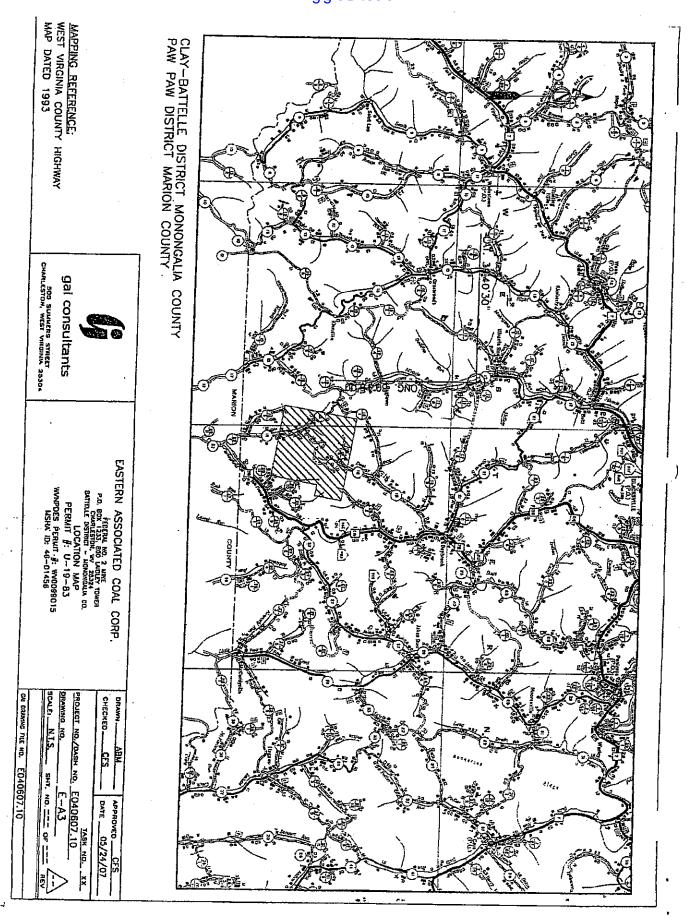
Revised page 3 o


OMNEES OF RECORD OF PROPERTY TO BE MINED

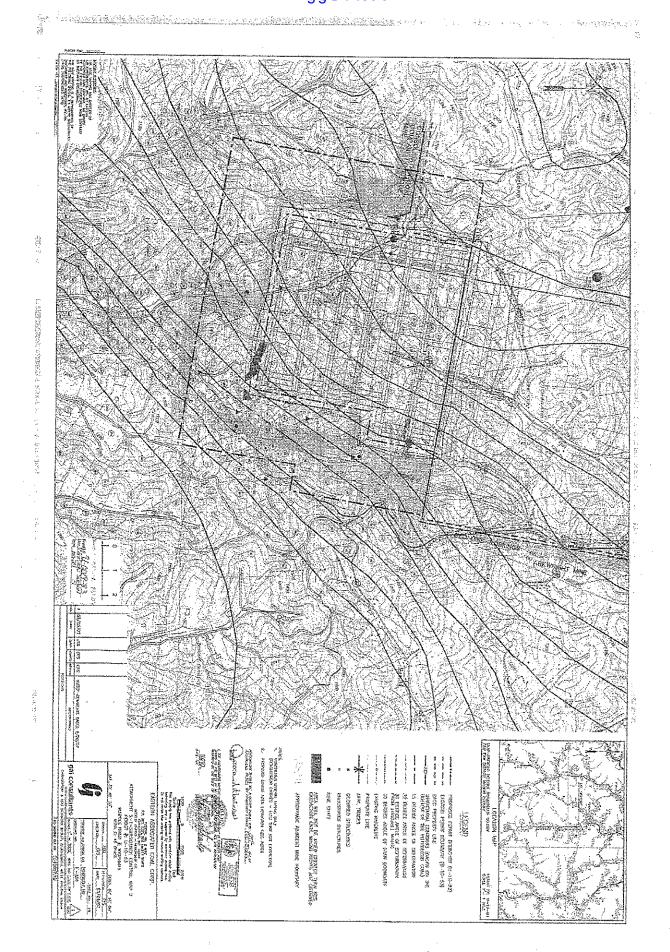
# CENERS OF RECORD OF PROPERTY TO BE MINED DR-14 FEDERAL #2

NAME	STREET	CITY	STATE, ZIP	COURTHOUSE	RECORDED AT BOOK NO.
heeling Dollar avings and Trust	1315 Market St.	Wheeling	WV 26003	Monongalia	Deed Book (
astern Associated onl Corp.	Koppers Bldg.	Pittsburgh	PA 15219	Monongalia Monongalia	Deed Book ( Deed Book )
eeling Dollar vings and Trust	1315 Market St.	Wheeling	WV 26003	Monongalia	Deed Book 6










## CaSes te 21 21 5 0 20 2 D d 20 30 2 5 9 4 Hilled F 0 6 40 0 2 1 2 7 / 113 nte Erente 0 6 40 0 2 1 2 7 1 0 3 1 2 4 2 3 8 : 4 1 1 air E 20 hich itement PP 5 4 80 f 0 6 9 3



Section of the sectio	the first where the representation to the property of the contraction
Chaster For Action of	ハイスはくは一切の 中のではてがし一年の中間ののから と思う言語を言う言語を言うできるというとととのコントリングです。
Logal Advertisements  13-33  13-33  13-33  13-34  13-35  13-35  13-36  1	Lugal Advertischen
	And Advertisements  Water Character  Wat
Legal Advertisements  December 27, 29  Vor Flickt derfore the Jahoty Commission  F. Docket 18. Cppa-ga-out the Jahoty Commission  Market National Commission  Market 18. Cppa-ga-out the Jahoty Cppa-ga-out the Jah	
Advertisements  December 23, 23  December 23, 23  Utfo december 24, 25  COMMISSION  LICATION FROM  RIGHTON AND  RES AND	Advertibilitienense
Legal Adverti	International Control of the Control
	Advantsements  2000  Advantsements  2000  Advantsements  2000  Advantsements  2000  Advantsements  2000  Advantsements  2000  Advantsements
Legal	स्वरं प्रमाणक वर्षा प्रकार के के किया है है । जिस्से के किया के किया है किया है किया है किया है किया है किया है स्वरं प्रमाणक के किया है किया
Legal Atterition  December 1980  Living 1980	Legal Advertisements Treatises, Sector Selving Sector Sector Selving Sector Sec
PACE OF THE PACE O	स्वर्गन्द्रवार्यस्य स्वर्थन्द्रस्य स्वर्थन्द्रस्य स्वर्धन्त्रस्य स्वर्थन्त्रस्य स्वर्थन्त्रस्य स्वर्थन्त्रस्य स्वर्थन्त्रस्य स्वर्थन्त्रस्य स्वर्थन्त्रस्य स्वर्थन्त्रस्य स्वर्थन्त्रस्य स्वर्धन्त्रस्य स्वर्धन्ति स्वर्धनि स्वर्यम्य स्वर्धनि स्वर्धनि स्वर्धनि स्वर्धनि स्वर्धनि स्वर्धनि स्वर्धनि स्वर्धनि स्वर्धनि स्वर्यम्य स्वर्धनि स्वर्धनि स्वर्यम्य स्वर्धनि स्वर्यम्यम्यम्यस्य स्वर्यम्यस्य स्वर्धनि स्वर्यम्यस्य स्वर्
Legal Advertisements  1842  TRUSTEES SALE OF  TR	
Well-sensents  The sale of the	Advertisements  See East A  Se
SALE OF VALUADIL & BROADENER SALE OF VALUADIL & BROADENER SALE OF VALUADIL & BROADENER SALE SALE OF VALUADIL & BROADENER SALE OF VALUADIL & BROADENER SALE SALE OF VALUADIL & BROADENER SALE OF VALUADIL & BROADENER SALE OF VALUADIL & BROADENER SALE OF VALUE SALE OF VALU	4647466288888888888888888
Advertisements  Decomber 20, 22  REAL ESYME When of the adverte when of the adverte when of the adverte when of the adverte when company when the adverte when	Legal Advertisaments  serving New 2843  serving New 2843  serving New 2843  serving New 2843  sout, Feldrew, W. 2859  sout, Fe
SEE SEE SEE SO	The state of the s
	Salar de la company de la comp
Sights of Willo most amother that the t	THURSDAY, BEC. 2  THURSDAY, BEC. 2  THURSDAY, BEC. 2  THURSDAY, BEC. 2  THURSDAY, WHILE  TH
Marcold wheels w	The state of the s
Rear-old Coal Sights on Na Try - Willo most armod the day they can or wheel of a cut, many and the dispensal or wheel of a cut, many and the dispensal of the count in way a head of they for Dayld and being him 12 year-old many being him to a way a head of the count in way a head of the coun	STATE  ST
•	The companies of the co

MR-17-AD

Revised 10/06

# STATE OF WEST VIRGINIA DEPARTMENT OF ENVIRONMENTAL PROTECTION DIVISION OF MINING AND RECLAMATION

### RENEWAL ADVERTISEMENT

INSTRUCTIONS		
This advertisement is for a renewal application for a Chapter 22A, Article 3 permit.	Ad will be published once a week for four successive weeks with six full days between publications.	
Date of Publication:	Final Date of Publication:	

#### **ADVERTISEMENT**

Notice is hereby given that <u>Eastern Associated Coal LLC</u>, P.O. Box 1233, 202

<u>Laidley Tower</u>, 500 Lee Street, Charleston, WV 25324 has a permit on file with the

Department of Environmental Protection (DEP) for the surface mining of approximately

371.93 acres and has submitted an application to the DEP, 105 South Railroad Street,

<u>Philippi</u>, WV 26416, for renewal of Article 3 Permit Number <u>U001983</u> to <u>Deep Mine</u> in

the <u>Pittsburgh</u> seam of coal.

The operation is discharging into unnamed tributary of Miracle Run, unnamed tributary of the Right Branch of Miracle Run, Right Branch of Miracle Run, Building Run, Thomas Run, and Honey Run, all of Miracle Run of Dunkard Creek; unnamed tributary of Wise Run, unnamed tributary of Shriver Run, unnamed tributary of Range Run, Sugar Run, Russell Run, Range Run, and Shriver Run, all of the West Virginia Fork of Dunkard Creek; unnamed tributary of Shriver Run, unnamed tributary of Days Run, Shriver Run, Building Run, and Days Run of Dunkard Creek of Monongahela River and is located 3.5 (miles), Southwest of Blacksville in Battelle District of Monongalia County, Longitude 80 ° 16 ' 14 " and Latitude 39 ° 40 ' 30 " (Coordinates from USGS Topographic Map).

MR-17-AD

Revised 10/06

Surface of the area associated herewith is owned by:

NAME	ADDRESS
See Attachment "A"	

<sup>\*</sup>and the mineral associated herewith is owned by:

Suncrest Resources, LLC	2550 East Stone Dr., Suite 200, Kingsport, TN 37660
NAME	ADDRESS

Surface of the area within 100 feet of the permit area is owned by:

NAME	ADDRESS
See Attachment "B"	

<sup>\*</sup>and the mineral within 100 feet of the permit area is owned by:

NAME	ADDRESS
Suncrest Resources, LLC	2550 East Stone Dr., Suite 200, Kingsport, TN 37660
Consolidated Coal Company	P.O. Box 100, Osage, WV 26543

Written comments and/or requests for an informal conference of the permit renewal application shall identify the applicant and application number and will be received by the Permit Supervisor at the DEP address above until \_\_\_\_\_\_, or thirty (30) days from date of final publication. A copy of the application will be available for review until \_\_\_\_\_\_, or thirty (30) days from date of final publication in the DEP Regional Office located at the address above AND in the Monongalia County Clerk's Office during normal business hours.

DEP Telephone No. (304) 457-3219

Permit No. <u>U001983</u>

Include location map in accordance with 38-2-3.2(b)(2)

<sup>\*</sup>These items are to be completed only for operations involving mineral removal.

Correction # Date: 11-16-07

Eastern Associated Coal Corp Federal No. 2 Mine Permit Renewal U-19-83 Renewal Advertisement

## ATTACHMENT "A" (surface owners)

Cadam Assacidado	
Eastern Associated Coal LLC	P.O. Box 1233, Charleston, WV 25324
Ike & Minnie Cook, c/o Norman Brookov	er   Route 2, Fairview, WV 26570
John Fox, c/o Bonnie Humberson	Route 1, Fairview, WV 26570
Kelli Wilson	339 Blue Goose Road, Fairview, WV 26570
Alfred Fordyce	Route 2, Fairview, WV 26570
Frank E. & Rosina Toothman	Route 1, Box 25A, Fairview, WV 26570
Robert F. & Joyce M. Lunsford	Route 1, Fairview, WV 26570
Jason Shriver	1912 Crossroads RD, Fairview, WV 26570
Dale Gallagher	Route 1, Fairview, WV 26570
James and Joanna Robbins	Route 2, Fairview, WV 26570
Richard E. & Jackie S. Shriver	Route 1, Box 143, Fairview, WV 26570
Dennis Snyder	Route 1, Box 80, Blacksville, WV 26521
Kenneth (Ralph) King	Route 1, Fairview, WV 26570
Kent A, Leonhardt	616 Happy Lane, Fairmont, WV 26554
Edwin D. & Jane C. Michael	325 Baldwin Street, Morgantown, WV 26505
Sara J. Cole	Route 1, Fairview, WV 26570
Russell L. & Virginia Toothman	Route 1, Box 25A, Fairview, WV 26570
Leroy Barr	Route 2, Fairview, WV 26570
Robert Shuman	Morgantown, WV 26505
Richard Shriver	Route 1, Fairview, WV 26570
Janice Stiles	6510 Mason-Dixon Highway, Blacksville, WV
	26521
Dennis Snyder	P.O. Box 103, Pentress, WV 26544
William Conners	Route 1, Fairview, WV 26570
Naomi Tuttle estate, c/o Naomi Lemley	Route 7, Box 130, Fairmont, WV 26554
Brian, William & Kenneth Jr. Nicholson	P.O. Box 1, Normalville, PA 15469
Mary E. McClure	Wana, WV 26590
Gale Freeland	Wana, WV 26590
Bonnie Hostutler, Jackie Wilson, Larry	c/o Sharon Lemley, 2155 Mason Dixon
Wilson & Sharon Lemley	Highway, Core, WV 26541-7211
John Statler	Route1, Wadestown, WV 26589
Howard Shriver	70 Wise Run Road, Wadestown, WV 26590
John Wise	Box 8, Wana, WV 26590
Donald White	9050 Mason Dixon Highway, Wadestown WV
Joseph Lawrence	26589
Jesse Howard	Route 1, Box C-34, Fairview, WV 26570
Stella Tennant	HC 67, Box 24, Wadestown WV 26589
Chester DeBerry	Route 1, Box 70, Fairview WV 26570
Consolidated Natural Gas	Union National Center West, P.O. Box 2868
Douglas Card	Clarksburg, WV 26302-2868
Douglas Sanders	HC 67, Box 4, Wadestown, WV 26589
David Sago	HC 67, Box 6, Wadestown, WV 26589
James Stiles	Route 1, Box C16, Fairview, WV 26570
Clyde Cottrell	c/o Hampton Cottrell, HC 67, Box 19, Wana
Con/Conner	WV 26590
Gary Conner	Rt. 2, Box 40, Fairview, WV 26570
Clark Stiles	605 Lakeview Drive, Parkersburg, WV 26101
Donzel Walls	P.O. Box 245, Blacksville, WV 26521

	·
Select Manual Ma	
170 South Main Street, New Martinsville, WV	Mary Lou Berane & Fannie Jarrett
1984 Daybrook Road, Fairview, WV 26570	mma Michael
1980 Daybrook Road, Fairview, WV 26570	Nichael Opyoke
1978 Daybrook Road, Fairview, WV 26570	-lorence Trader
122 Conner School Road, Fairview, WV 26570	Shirley Stieringer
526 Musgrave Street, Clarksburg, WV 26301	Gary Copeland
126 Conner School Road, Fairview, WV 26570	Jimmy Rinehart
R.R. 4, Box 162, Ligonier, PA 15658	Mark Gray
540 Upper Days Run Road, Fairview, WV	
P.O. Box 813, Granville, WV 26534	Kevin Brewer
88 DeVine Road, Fairview, WV 26570	Douglas Lancaster
88 Device Foliation MA 96576	Joseph Tennant & Robert Berry
434Upper Days Run Road, Fairview, WV	oonoder
102 Blue Goose Road, Fairview, WV 26570	Gordon Properties
1476 Daybrook Road, Fairview, WV 26570	Bennie Wilson
2207 Daybrook Road, Fairview, WV 26570	Blendine Eddy etal
131 Shriver Run Road, Fairview, WV 26570	Wilford DeVine
P.O. Box 55, Riggers, AR 72413	Carmel Brookover, Jr.
88 Devine Road, Fairview, WV 26570	Kan Tennant
7 Shriver Run Road, Fairview, WV 26570	Robert Berry
177 Blue Goose Road, Fairview, WV 26570	Everett Reeves
19 Shriver Run Road, Fairview, WV 26570	Ronnie Moore
339 Blue Goose Road, Fairview, WV 26570	Carl Moore
259 Shriver Run Road, Fairview, WV 26570	nosilW ndoL
153 Blue Goose Road, Fairview, WV 26570	Angela Chisler Matt McClain
P.O. Box 86, Fairview, WV 26570	William & Patricia Bunner
1149 Jakes Run Road, Fairview, WV 26570	Richard Francis
67 Smith Road, Morgantown, WV 26501	George Layne & Donna Gamble
8 Shriver Run, Fairview, WV 26570	Norman Brookover
Rt. 1, Box 9, Wadestown, WV 26589	Edward Brown
Rt. 1, Box 11, Wadestown, WV 26589	William Spears
601 Main Street, Follansbee, WV 26037	Albert Roupe
1891 Daybrook Rd., Fairview, WV 26570	Everett Barr
2905 Farm Run Road, Alexanderia, WV 22301	Inge Koch etals
Rt. 1 Box 67, Wadestown, WV 26589	Mary Jane Woodruff
33 Honey Run Road, Fairview, WV 26570	Vernon Toothman
Rt. 1, Box 6-A, Wadestown, WV 26589	Robert Myers
Rt.1, Box 58-A, Wadestown, WV 26589	Haskell Tennant
Rf. 1 Box 60-A, Wadestown, WV 26589	Thomas Walls Haskell Tepport
Rt. 1, Box C-6, Wadestown, WV 26589	
Rt. 1, Box 5-A, Wadestown, WV 26589	Betty Baird Opal Howard
Route 68, Pentress, WV 26524	
Rf. 1, Box C5, Fairview, WV 26570	SommA lesino
Rt. 1, Box 63J, Core, WV 26529	Roy Chisler
HC 67, Wadestown, WV 26589	Thomas Sanders Richard Bartholomew
HC 67, Box 4, Wadestown, WV 26589	
	Mar Cowell

ATTACHMENT "A" (surface owners)

Eastern Associated Coal Corp Federal No. 2 Mine Permit Renewal U-19-83 Renewal Advertisement

Correction # | Date: 11-16-07

Eastern Associated Coal Corp Federal No. 2 Mine Permit Renewal U-19-83 Renewal Advertisement

## ATTACHMENT "A" (surface owners)

Tracy Chisler	c/o Roddy Chisler, 347 Conner School Road, Fairview, WV 26570
Nickolas Zara	727 Upper Days Run Road, Fairview, WV 26570
Gerry Mayfield	35 Mackey Lane, Morgantown, WV 26508
Joseph Shumioff	256 Conner School Road, Fairview, WV 26570
Fred Mason	132 Blue Goose Road, Fairview, WV 26570
John Paul Fox etal	6536 Mason Dixon Highway, Blacksville, WV 26531
Allen Moore	Box 219 Barrackville, WV 26559.
Jacob Moore	Route 2, Box 276-AA, Fairview, WV 26570
Barbara Shriver	70 Wise Run Road, Wadestown, WV 26590
Jackie Wilson	93 Russell Run Road, Wadestown, WV 26589
L. Douglas Tennant	279 Thomas Run Road, Blacksville, WV 26521
Franklin Chisler	1651 Days Run Road, Fairview, WV 26570
Ronald Ammons	Route 1, Box 66-A, Wadestown, WV 26589
Nova Sheets	Route 1, Box 58, Wadestown, WV 26589
Patty Ann Kassay	1991 Daybrook Road, Fairview, WV 26570
,	
······································	
	-
<u> </u>	
,	
<del> </del>	

4		-	74 01 00					
<del></del>	<del>- · · · · · · · · · · · · · · · · · · ·</del>		80° 19' 42"	39° 39' 13"	Z∀	80° 20' 00"	38. 45. 18	Z
			461 461 008	39° 39' 14"	YA	80° 20' 07"	38. 41. 18	7
			80° 20' 12"	38, 38, 31,	XA	"TE 'Th °08	38° 41' 25"	X
			16' 19' 31'	38, 38, 32,	WA	80° 16' 00"	39° 41° 56"	M
			.80.14.45	380 40. 13	VA	10 .61 .08	39.41.35	^
	<del></del>		80. 20. 16	38° 40' 36"	UA	90، و1، و1،	380 45, 00,,	n
			.82 .61 .08	38° 38' 48"	TA	80° 20' 30"	39.41.21	
			80° 19' 44"	38° 38° 56°	S¥	400 461 a08	380 41, 480	S
80. 13, 51			80° 18' 30"	39° 39' 18"	ЭΑ	80, 18, 23,,	39° 41' 57"	<u>ਬ</u>
	39. 40, 30,,	DAA	.25 .81 .08	.49 .6E .6E	DΑ	· · · · · · · · · · · · · · · · · · ·		
80. 14. 15"	38, 38, 42,,	qAA	80° 19' 20"	39° 40° 06°	ЧA	.21 .81 .08	38° 42' 08"	
80° 13 45"	175 .86 .66	OAA	180° 19' 13"	38° 40' 22"	OA	80° 19° 37"	380 45 , 55.	<u> </u>
80° 13' 15"	28° 38° 44"	NAA	80° 20' 24"	380 40.44"	NA	80. 16, 25"	38. 45. 50	0
80. 15, 33	38, 40, 50,,	MAA	80° 20° 12"	39° 40' 58"	MA	80° 15' 15"	28, 38, 50,,	N
80° 14' 02"	28. 38. 08	JAA	80° 19' 25"	39- 40, 31,,	JA	80° 20' 08"	380 45, 10,	<u> </u>
461 41 008	38° 38' 52"	XAA	80° 18' 22"	36° 40° 09"	AK	80° 14' 21"	380 41, 05,,	<del></del>
"pt '21 -08	38° 40° 06"	LAA	80ء باط، کار،	380 40, 30,,	LA	80° 13' 00"		K
.99 .13, 22.	38, 38, 38,	1AA	.91 .61 .08	39, 48, 28,,	IA	80° 17' 37"	390 401 421	
.20 .21 .08	38, 38, 55,,	HAA	80. 50. 14	38, 40, 26,,	HA	400 48 t oOB	38. 41. 43	
.89°13'58"	36, 38, 43,,	DAA	80. 30, 13.,	39° 40' 55"	ĐA 110	80° 18' 10"	39° 41' 00"	н
80° 13' 02"	38, 38, 28,	∃AA	.GL .8L .08	390 401 4011	∃A SA		39° 38' 10"	ອ
∠⊅ '£1 °08	38, 40, 02,,	AAE	80° 19' 49"	39.41.02		80. 12, 30	38, 38, 23,,	
80° 14' 26"	38, 38, 33,,	<b>QAA</b>	.95 .81 .08	39, 41, 48,	AE AE	80, 16, 23,,	38° 38° 43°°	
80° 14' 50"	38, 38, 38,,	DAA	80. 30. 15	390 41, 18,	ďΑ	80° 16' 11"	19 .62 .62	<u> </u>
.07 .6L .08	36, 36, 03,,	8AA	80° 19' 31"		⊃∀	100 '91 '08	380 40, 1811	
80° 13' 02"	39, 38, 28,,	AAA	80° 16' 00"	38. 41. 55	8A	.02 :51 .08	30.07°E	8
LONGITUDE	BOUTITAL	LOCATION		38° 40' 30"	AA	.96, 91, 08	38. 40, 30	A
	,	1.4011.4001	LONGITUDE	BOUTITAL	LOCATION	LONGITUDE	<b>30UTITA</b> J	LOCATION

ATTACHMENT "A" (surface owners)

Eastern Associated Coal Corp Federal Mo. 2 Mine Permit Renewal U-19-83 Renewal Advertisement

### Exhibit B

Said Strata Mine Services, LLC, Invoices, denoting Purchase Order No. 611673-0755, dated March 13, 2012, and related Invoice Nos. SI13769, SI13770, SI13771, SI13830, SI13831 and SI14077 denoting the materials and labor provided, the date of the provision of such materials and labor, the contract price, payments thereon and amounts owed, affixed hereto.

(204) 280-0580 (204) 240-1820 FRON: BRENDA TEDDER FAX HUMBER TELEPHONE PLEASE DIRECT QUESTIONS TO THE PURCHASING CONTACT LISTED BELOW CARBIENT BILL.

ORIGINAL BILL.

PREIGHT BILL.

THIS PURCHASE ORDER IS SUBJECT TO THE TERMS AND CONDITIONS SET THIS PURCHASE ORDER IS SUBJECT TO THE TERMS AND CONDITIONS SET THIS PURCHASE ORDER IS SUBJECT TO THE TERMS AND CONDITIONS SET THIS PURCHASE ORDER IS SUBJECT TO THE TERMS AND CONDITIONS SET THIS PURCHASE ORDER IS SUBJECT TO SELLER AND WILL BE MODIFIED FROM TIME TO THE TERMS AND WILL BE MODIFIED FROM TIME TO THE TERMS AND WILL BE MODIFIED FROM TIME TO THE TERMS AND WILL BE MODIFIED FROM TIME TO THE TERMS AND 00.000.00 PRETENT AND COP SHIPPING RECEIPT AND COPY OF PREPAID
\* SEND ORIGINAL DILL OF LADING OR SHIPPING RECEIPT AND COPY OF PREPAID
\* SEND ORIGINAL DILL
\* SEND ORIG INUGHA JATOT 40 I PAGE ЕНД ОК РОВСНАЅЕ ОВДЕВ HARCH 26, 2012. PLANNED INSTALLATION FOR WEEK OF APRIL 2, 2012. \* REQUIRED: 03/26/2012 \*\*\* HYTERIYFR TO BE DEFINERED MEEK OF 40,000 SERVICE ≈85867 SERVICE ONSITE DVERCAST CONSTRUCTION CABOR AND MATERIALS TO CONSTRUCT (2) EA. DVERCASTS FOR 17-LEFT VEHTLATION AS PER X 00'1 A3 [ NT CHESTO UNIT PRICE DESCRIBLION YTITHAUP LINU BUIT TRANS HETHOD: SUPPLIER TRUCK FAX: 1-276-991-1025 .........AIV 91H2...... AY SCREI EXI CHARGES: PREPAID BUT CHARGED TO RICHLANDS PO BOX 785 SERVICES, LLC MET IN 30 DAYS TERNS: HUTUALLY DEFINED VENDOR ADDRESS: PHONE: (304) 449-1911 PHONE: (514) 275-5600 £2366-6823 PV 26570-0144 THE NUMBER WAS MAKEN ON MY INVOCES, SALPHIN MOTORS, FALLS OF LANGUALISTICS OF PARTICIPATED SALPHING. FAIRVIEW EASTERN ASSOCIATED COAL, LLC A SUBSIDIARY OF PATRIOT COAL CORPORATION PACE SORVERS OF SORVERS 9510-219119 104 EASTERN ASSOCIATED COAL, LLC FEDERAL #2 WAREHOUSE 1044 HIRACLE RUN ROAD PURCHASE ORDER HUNBER INADICE 10: ORDER DATE: 03/13/12 PURCHASE ORDER PRINT DATE: 03/13/12 14:35



740.695.6880

INVOICE

Invoice Number: SI13769

Invoice Date: 06/29/12

Page: 1

Bill

To: Eastern Associated Coal, LLC (Federal)
Patriot Coal Federal #2 Mine
PO BOx 66823

St Louis, MO 63166-6823

Ship

To: Eastern Associated Coal, LLC Federal #2 Warehouse 1044 Miracle Run Road Fairview, WV 26570-0144

Del. Ticket#

Ship Via

Ship Date Due Date

Terms

03/16/12 07/29/12 Net 30 Days Customer ID

PATRIOT COAL-FEDERAL

P.O. Number P.O. Date Our Order No.

611673-0755 03/16/12 SO3527 Dan Conaway

SalesPerson Job #

J3392

tem/Description Quantity Unit Price Total Price
PANELS- 4X20 1,600 11.60 18,560.00
4'x20' Panels

Remit Strita Mine Services: LLC Amount Subject to Sales Tax GRO WinesIACH: U.S. Bank Bank Bandunt Exempt from Sales Tax; 18,560,00 Suntofal: 18566,00 Suntofal: 18566,00 Total Sales Tax; 18,560,00 Unicago IL: 60680-9010 Total Sales Tax; 18,560,00 Unicago IL: 60680-9010 Total Sales Tax; 18,560,00 Unicago IL: 60680-9010 SWIFT # BRBTUS33XXX, Robing #091006022; Accid: 104790502576; Total In: USD: 18560,00 Checks: Mail to: 8995-Roswell Rd; Sandy Springs, GA 30350



740.695,6880

INVOICE

Invoice Number: SI13770

Invoice Date: 06/29/12

Page: 1

To: Eastern Associated Coal, LLC (Federal) Patriot Coal Federal #2 Mine PO BOx 66823 St Louis, MO 63166-6823

Ship

To: Eastern Associated Coal, LLC Federal #2 Warehouse 1044 Miracle Run Road Fairview, WV 26570-0144

Del. Ticket #

Ship Via

Ship Date Due Date Terms

03/16/12 07/29/12 Net 30 Days

Customer ID P.O. Number PATRIOT COAL-FEDERAL

P.O. Date

611673-0755 03/16/12

Our Order No. SO3527 SalesPerson

Dan Conaway

Job#

J3392

Item/Description	Quantity	Unit Price	Total Price
LBR-UG SUPER Underground Supervisor	24.5	41.6702	1,020.92
LBR-UG-HOUR Underground Hours	84.5	35.88	3,031.86
LBR-UG-HOUR Underground Hours OT	31.5	53.82	1,695.33
LBR-MOTEL Motel/Per Diem	11	105.00	1,155.00

	<u>La companyone</u>
	Remit Wires/ACH: U.S. Bank  Remit Wires/ACH: U.S. Bank  Remit  Amount Subject to Sales Tax  B 903 H  B 903 H
	Isemit Strata-Mine Services LLC Amount Subject to Sales Tax 0.00
	U.S. Bank Amount Exempt from Sales Tax: 6 903 44
- 1	P.Q. Box 809010 Suptotal: 690510
ı	Chicago II 60880-9010
	Chicago, IL 60880-9910 Total Sales Tax: 0100
	Wire Info. SWIFT # BRBTUS33XXX. Routing # 091000022: Acc# 104790508576;
	INTERNATIONAL PROPERTY OF A PROPERTY OF THE PR
	时间,我们还是这种的,但是一个人,我们还是这个人的,我们就是这个人的,我们就是这个人的,我们就是这个人的,我们就是这个人的,我们就是这种的人的,我们就是一个人的
- 1	● TOTAL SECTION AND THE SECTION AND THE SECTION AND A SECTION AND A SECTION AND AND AND AND AND AND AND AND AND AN

Mail to: 8995 Roswell Rd, Sandy Springs, GA 38350



740.695.6880

INVOICE

Invoice Number: SI13771

Invoice Date: 08/29/12

Page: 1

To: Eastern Associated Coal, LLC (Federal) Patriot Coal Federal #2 Mine PO BOx 66823

St Louis, MO 63166-6823

Ship

To: Eastern Associated Coal, LLC Federal #2 Warehouse 1044 Miracle Run Road Fairview, WV 26570-0144

Del. Ticket # Ship Via

Ship Date 03/16/12 **Due Date** 07/29/12 Terms Net 30 Days Customer ID

PATRIOT COAL-FEDERAL

P.O. Number P.O. Date Our Order No. SO3527 SalesPerson

611673-0755 03/16/12 Dan Conaway

Job# J3392

tem/Description Quantity **Unit Price Total Price** REIGHT 2 900.00 1,800.00 FREIGHT

Remit Wires/ACH: Amount Subject to Sales Tax Amount Exempt from Sales Tax Strata Mine Services ILC U.S. Bank P.C. Box 809010 Chicago: IL 60880-9010 Subtotal: Total Sales Tax: Total in USD: Wife liffo; SWIFT # BRBTHIS33XXX Routing # 091000022 Acc# 104790508576 Mail to: 8995 Roswell Rd, Sandy Springs, GA 30350



740.695.6880

### INVOICE

Invoice Number: SI13830

Invoice Date: 06/29/12

Page: 1

Biii

To: Eastern Associated Coal, LLC (Federal) Patriot Coal Federal #2 Mine PO BOx 66823 St Louis, MO 63166-6823

Ship

To: Eastern Associated Coal, LLC Federal #2 Warehouse 1044 Miracle Run Road Fairview, WV 26570-0144

Del. Ticket# Ship Via

Ship Date 03/16/12 Due Date 07/29/12 Terms Net 30 Days Customer ID PATRIOT COAL-FEDERAL P.O. Number

611673-0755 03/16/12 Our Order No. SO3527

SalesPerson Dan Conaway

Job#

P.O. Date

J3392

tem/Description	Quantity	Unit Price	Total Price
BR-UG SUPER Underground Supervisor	40	41.67	1,686.80
BR-UG SUPER Underground Supervisor OT	5.5	62.51091	343.81
BR-UG-HOUR Underground Hours	179,5	35.88	6,440,46
BR-UG-HOUR Underground Hours OT	30	53.82	1,614.60
BR-MOTEL Motel/Per Diem	12	105.00	1,260.00
PUMP - GUNITE GUNITÉ PUMP	4	200.00	800.00
JR-SUP BILLABLE PRODUCTIONS SUPPLIES	1	506.36	506.36

	Remit Strata:Mine:Services: LEC Amount Subject to Sales Tax 6.00 Wines/ACH: U.S. Bank Amount Exempt from Sales Tax 2.632.03	
		۰
	Strata: Mine Services EDC Amount Subjected Sales Tax 0.00	1
		ľ
	Wines/ACH: U.S. Bank Amount Exemptation Sales Text 2 532 03	٠
	上,这一个大多数,我们就是一个大多数,我们就是一个大多数,我们就是一个大多数,一个大多数数数数数数数数数数数数数数数数数数数数数数数数数数数数数数数数数数数数	
	上,我们是一个时间,我们就是一个人,我们就是一个人的,我们就是一个人的,我们就是一个人的,我们就是一个人的,我们就是一个人的,我们就是一个人的,我们就是一个人的	
	P.O. Box 8090 (C) 2 63203	ì
4	Chicago Potesti outri	•
	Chicago (L66680 9010 Fotal Sales Tax: 0.00	
	Wife later SWIFF # BRBT 1933XXX Routhout 0030000000000000000000000000000000000	•
	Wire ling SWIFT # BRBTUS33XXX Routing # 091000022 Acc# 104790508576 Jiofalin USD: 12,632.03	
		٠
	【数据:数据数据数据数据数据数据数据数据数据数据数据数据数据数据数据数据数据数据	ė

Mail to: 8995 Roswell Rd; Sandy Springs, CA 30350



740.695.6880

INVOICE

Invoice Number: SI13831

Invoice Date: 06/29/12

Page: 1

Bill

To: Eastern Associated Coal, LLC (Federal)
Patriot Coal Federal #2 Mine
PO BOx 66823
St Louis, MO 63166-6823

Ship

To: Eastern Associated Coal, LLC Federal #2 Warehouse 1044 Miracle Run Road Fairview, WV 26570-0144

Del. Ticket # Ship Via

Ship Date 03/16/12
Due Date 07/29/12
Terms Net 30 Days

Customer ID

**PATRIOT COAL-FEDERAL** 

P.O. Number P.O. Date Our Order No. SalesPerson

611673-0755 03/16/12 SO3527 Dan Conaway

Job # J33

J3392

Item/Description Quantity Unit Price Total Price
FREIGHT 1 900.00 900.00

Remit
Wines/AGH: Strata Mine: Services; the Amount Subject to Sales Tax: 0:00
Wines/AGH: U.S.-Raink Amount Exempt / from Sales Tax: 990.00
中 P. G. Box \$0:0010 Subrotal: 909.00
Chicago II E5688 9010 Total Sales Tax: 0:60
Wines Info: Syther # BRBTUS33XXX Routing # 8816036822 Acad 1047603588576 Total Infusio: 900.00

Checks: Mail to: 8995 Roswell Rd. Sandy Springs, GA 30350



740.695.6880

INVOICE

Invoice Number: SI14077

Invoice Date: 07/31/12

Page: 1

Bill

To: Eastern Associated Coal, LLC (Federal) Patriot Coal Federal #2 Mine PO BOx 66823 St Louis, MO 63166-6823

Ship

To: Eastern Associated Coal, LLC Federal #2 Warehouse 1044 Miracle Run Road Fairview, WV 26570-0144

Del. Ticket#

Ship Via

Ship Date Due Date

Terms

03/16/12 08/30/12 Net 30 Days Customer ID.

PATRIOT COAL-FEDERAL

P.O. Number P.O. Date

611673-0755 03/16/12 Our Order No. SO3527

SalesPerson Dan Conaway

Job#

J3392

item/Description Quantity Unit Price **Total Price** FREIGHT 700.00 700.00 FREIGHT

	Remit
	**************************************
	Wires/ACH: U.S. Bank Amount Exempt from Sales Tax: 700,00
	P.O. Box 809010 Subtotal: 700.00
	Chicago IL 60680 90 n
-	
	Wire:Info: SWIFT #::BRBTUS33XXX: Routing # 091000022 Acc# 104790508576
	ESSAN SERVERIUS ANNO ESTADO DE LOS CARACIOS DE LA COMPANA DE LA COMPANA DE LA COMPANA DE LA COMPANA DE LA COMP
Ų	
ď	Checks: Mall to: 8995 Roswell Rd. Sandy Springs CA 20020
	Checks: Mall to: 8996 Roswell Rd, Sandy Springs: GA 30350
	Displaying the contract of the