### IN THE UNITED STATES BANKRUPTCY COURT FOR THE EASTERN DISTRICT OF MISSOURI EASTERN DIVISION

In re:

Case No. 12-51502 (Jointly Administered) Chapter 11

PATRIOT COAL CORPORATION, et al.,

**Debtors.** 

### STRATA MINE SERVICES, LLC'S NOTICE OF PERFECTION OF MECHANICS' AND MATERIALMENS' LIENS

**NOTICE IS HEREBY GIVEN** that before the date of filing of the Petitions in these jointly-administered cases, Strata Mine Services, LLC, a subsidiary of Strata Worldwide, LLC ("<u>Claimant</u>"), furnished work and materials to Patriot Coal Corporation, Eastern Associated Coal, LLC, Gateway Eagle Coal Company, LLC, and/or other affiliates or subsidiaries of Patriot Coal Corporation (the "<u>Debtors</u>") for use in, *inter alia*, the erection, construction and/or improvement of real property and related facilities known as "Eastern Associated Coal, LLC – Federal No. 2 Mine, Monongalia County and Marion County, West Virginia" and more particularly described in Exhibit 1, attached hereto (the "<u>Property</u>"), for which Claimant has not been paid totaling \$41,495.14, exclusive of finance and other charges (the "<u>Debt</u>").

**NOTICE IS FURTHER GIVEN** that, to secure payment of the Debt, Claimant asserts mechanics' and materialmens' liens (the "Liens") against the Debtors' interest in the Property, including lots and tracts of land and upon the buildings, structure, and improvements thereon and proceeds, products, offspring, rents, and profits of such Property, pursuant to W. Va. Code § 38-2-1, *et seq.* (the "West Virginia Mechanics' Lien Law").

# Case 12-51502 Doc 2994 Filed 02/27/13 Entered 02/27/13 14:38:49 Main Document Pg 2 of 4

**NOTICE IS FURTHER GIVEN** that Claimant recorded a Notice of Mechanics' Lien in the county or counties in which the work was performed within one hundred days of the service dates pursuant to the West Virginia Mechanics' Lien Law.

**NOTICE IS FURTHER GIVEN** of the perfection of the Liens in the Property, including lots and tracts of land and upon the buildings, structure, and improvements thereon and proceeds, products, offspring, rents, and profits of such Property. A true and correct copy of the Claimant's recorded Notice(s) of Mechanics Lien and claim are attached hereto as Exhibit "1."

**NOTICE IS FURTHER GIVEN** that Claimant has a right to assert the Liens and intends to assert and enforce the Liens. This Notice is being filed and served pursuant to 11 U.S.C. § 546(b)(2) in lieu of commencement of a suit in chancery pursuant to the West Virginia Mechanics' Lien Law.

Date: February 27, 2013

Respectfully submitted,

## POLSINELLI SHUGHART PC

/<u>s/ Sherry K. Dreisewerd</u> Sherry K. Dreisewerd (MO47908) <u>sdreisewerd@polsinelli.com</u> Matthew S. Layfield (MO57540) <u>mlayfield@polsinelli.com</u> 100 South Fourth Street, Suite 1000 St. Louis, Missouri 63102 (314) 889-8000 Fax No. (314) 231-1776

Attorneys for Strata Mine Services, LLC, a subsidiary of Strata Worldwide, LLC

### **CERTIFICATE OF SERVICE**

The undersigned hereby certifies that a true and correct copy of the Strata Mine Services, LLC's Notice of Perfection of Mechanics' and Materialmens' Liens was served electronically through the Court's ECF system on all registered users on February 27, 2013:

Office of the U.S. Trustee 111 South 10<sup>th</sup> Street, Suite 6353 St. Louis, Missouri 63102

Patriot Coal Corporation 12312 Olive Blvd., Suite 400 St. Louis, MO 63141 ATTN: Marguerite O'Connell Reclamation Claims

Curtis, Mallet-Prevost, Colt & Mosle LLP 101 Park Avenue New York, NY 10178 ATTN: S. Reisman M. Cohen Conflicts Counsel for Debtors

Patriot Coal Corporation c/o GCG, Inc. 190 S. LaSalle Street, Suite 1520 Chicago, IL 60603 ATTN: Elizabeth Vrato *Claims and Noticing Agent for Debtors* 

Davis Polk & Wardwell LLP 450 Lexington Avenue New York, NY 10017 ATTN: Brian M. Resnick Marshall S. Huebner Davis Polk Counsel for Debtor

Marcia Goldstein Joseph Smolinsky Weil Gotshal & Manges LLP 767 Fifth Avenue New York, NY 10153 *Counsel for Administrative Agents for Proposed Postpetition Lenders* 

Margot B. Schonholtz

Ana Alfonso Jeffrey Goldfarb Willkie Farr & Gallagher LLP 787 Seventh Avenue New York, NY 10019 *Counsel for Administrative Agents for Proposed Postpetition Lenders* 

Thomas Moers Mayer Adam C. Rogoff Gregory G. Plotko Bradley O'Neill Kramer Levin Naftalis & Frankel LLP 1177 Avenue of the Americas New York, NY 10036 *Counsel for Official Committee of Unsecured Creditors* 

/s/ Rebecca M. O'Brien

F

EXHIBIT 1

DAVID M GRUNAU

#### Filed 02/27/13 Entered 02/27/13 14:38:49 Exhibit Pg 2 of 69

.

03:19:43 p.m. 10-04-2012

2/4

NUMENT & ASSOCIATES FLLC FD BOX 11178 CHARLESTON, UD 25339Carve L. Blanev MCMONGALIA County 02:30:34 PM Instrument No 474683 Date Recorded 10/04/2012 Ducument Type NEC Pages Recorded 33 Recording Fee \$33.00 Additional \$9.00

# Notice of Mechanic's Lien

To: Wesbanco Bank, Inc., f/k/a Wheeling Dollar Savings & Trust Co. One Bank Plaza Wheeling, WV 26003

> Suncrest Resources, LLC 13905 MacCorkle Avenue, East One Carbon Center, Suite 100 Chesapeake, WV 25315

Patriot Coal Corporation 500 Lee Street, East, Suite 202 Charleston, WV 25301

Eastern Associated Coal, LLC 500 Lee Street, East, Suite 202 Charleston, WV 25301

You will please take notice that the undersigned, Strata Mine Services, LLC, a subsidiary of Strata Worldwide, LLC, 67925 Bay Berry Drive, Saint Clairsville, Ohio 43950, a Georgia corporation, has furnished work and materials to you, by and through your agents, Eastern Associated Coal, LLC, a wholly owned subsidiary of Patriot Coal Corporation and/or Patriot Coal Corporation, for the following project; Eastern Associated Coal, LLC – Federal No. 2 Mine, Monongalia County and Marion County, West Virginia, and more particularly described in Exhibit A, attached hereto, and the said work and materials were of the nature and were furnished on the dates and in the quantities and at the price as shown in the following invoices, attached hereto as Exhibit B.

You are further notified that the undersigned has not been paid the sum of \$41,495.14, exclusive of finance charges, and that it claims a lien upon your interest in the said lots or tracts of land and upon the buildings, structures and improvements thereon, to secure the payment of said sum.

-304 291 6266

DAVID M GRUNAU

304 291 6266

Filed 02/27/13 Entered 02/27/13 14:38:49 Pg 3 of 69

03:20:00 p.m.

10-04-2012

Exhibit

#### STRATA MINE SERVICES, LLC

By:

Gerry Sutton, Accounting Asst., Finance Department, Strata Mine Services, LLC

State of Ohio,

County of Belmont;

Accounting Assistant, Finance Department for Strate Mine Services, LLC. Ms. Gerry Sutton, being first duly sworn, upon her oath says that the statements in the foregoing Notice of Mechanic's Lien contained herein are true, as she verily believes.



NANCY ELAINE EVERLY **Notary Public** in and for the State of Ohio My Commission Expires May 13, 2017

111/V Gerry Sutton

Accounting Assistant, Finance Department, Strata Mine Services, LLC

Taken, subscribed and swom to before me this  $2^{-\alpha}$  day of October, 2012.

Mainey Claime Luclin My commission expires: 1/1/2 13, 2017

Prepared by Shawn R. Romano, Esquie 230 Capito 1 St., St. 200 Charleston, WV 25301

3/4

# Exhibit A

Please see Permit Details, attached hereto, setting forth the permit information issued to Eastern Associated Coal, LLC, formerly known as Eastern Associated Coal Corporation, and more particularly describing the Federal No. 2 Mine, in the Pittsburgh Coal Seam, Clay-Battle Managerial District, Monongalia County, West Virginia, and such mine and related facilities extending into the surface and Pittsburgh Coal Seam, Paw Paw District, Marion County, West Virginia, including Permit Details, U001983, providing the approximate latitude (39° 40'30") and longitude (80° 16'0" to 14") for the subject real property, as well as State of West Virginia Department of Natural Resources Application for Surface Effects of Underground Mining, attached hereto and incorporated herein, as well as Renewal Advertisement indicating the owners of said real property and mineral interests as well as a depiction of the area comprising Federal Mine No. 2. Permit Details

# **Permit Details**

(1) Permit								
PERM		• • • • • • • • • • • • • • • • • • • •	FA	EASTERN ASSOCIATED COAL, LLC				
DEP O							COAL, L	
PERM				01983		·		
ISSUE	DATE			02/83				
EXPIRA	TION DATE	<u> </u>		02/13				<u> </u>
FACILIT	Y NAME				2 Mine			
ORIGIN	AL ACRES		53					
DISTUR	BED ACRE	ES	350	.0000	)		· · · · · ·	
RECLA	MED ACRE	ES	1					
CURRE	NT ACRES		381	.6			·····	·····
(1)Permit Status								
OPEN/C	LOSED		<u> </u>	0			<u> </u>	
STATUS	3				ctive. A	loving Coa		<u> </u>
		(1)	Perm			s Allow		· · · ·
	AC	TIVITY		BEGIN DATE END DATE				
Longwal	I - Undergro	ound		02/02/1983				
			(72)	2) Permit Activities				
OFFICE	ACRES ADDED	ACRES DELETED	м	LEST	ONE	DATE	COMMENT	
OMR	0	0	Revis	lon		09/11/97	Permit Revised-11	
OMR	4.95	0	Incide Boun Revis	dary		09/17/97	Incidental Boundary Revision-34	
OMR	1	2.3	Incidental Boundary Revision		10/08/97	Incidental Boundary Revision-32		
OMR	0.34	0.34	Incida Boun Revis	dary		10/31/97	Incidental Boundary Revision-35	
OMR	5.9	0	Incide Boun Revis	dary		11/10/97	Incident Revision	al Boundary n-33
OMR	0	0	Revis	ion		12/10/97	Permit I	Revised-12
			Incide	ental				

Rps://apps.dep.wv.gov/WebApp/\_dep/search/Permits/OMR/Permit\_details.cfm?permit\_id=U001983&d...

0/2/12

OMR	4.6	0	Boundary Revision	01/27/98	Incidental Boundary Revision-36
OMR	0	0	Renewal	02/02/98	Permit Renewed-1
OMR	4	0	Incidental Boundary Revision	04/20/98	Incidental Boundary Revision
OMR	2,75	0	Incidental Boundary Revision	04/20/98	Incidental Boundary Revision
OMR	7.35	0	Incidental Boundary Revision	09/17/98	Incidental Boundary Revision-39
OMR	4	4	Incidental Boundary Revision	11/09/98	Incidental Boundary Revision-40
OMR	0	0	Revision	11/30/98	Permit Revised-13
OMR	0	0	Revision	01/13/99	Permit Revised-15
OMR	17.6	0	Incidental Boundary Revision	02/24/99	Incidental Boundary Revision-41
OMR	4	0	Incidental Boundary Revision	04/1 <b>2/</b> 99	Incidental Boundary Revision-42
OMR	0	0	Revision	06/08/99	Permit Revised-16
OMR	0	0	Permit Transfer	07/26/99	Transfer Ownership Only - Eastern Associated Coal
OMR	0	0	Revision	08/16/99	Permit Revised-14
OMR	10.25	0	Incidental Boundary Revision	09/14/99	Incidental Boundary Revision-43
OMR	0	0	Permit Transfer	09/20/99	Transfer Ownership Only - Eastern Associated Coal
OMR	0	0	Permit Transfer	09/22/99	Transfer Ownership Only - Eastern Associated Coal
OMR	4.95	0	Incidental Boundary Revision	04/17/00	Incidental Boundary Revision-44
OMR	3	0	Incidental Boundary Revision	04/18/00	Incidental Boundary Revision-45
OMR	2.75	0	Incidental Boundary Revision	11/16/00	Incidental Boundary Revision-47
OMR	2	0	Incidental Boundary Revision	11/20/00	Incidental Boundary Revision-48
	<del> </del>				

ttps://apps.dep.wv.gov/WebApp/\_dep/search/Permits/OMR/Permit\_details.cfm?permit\_id=U001983&d...

2/6

0/2/12

			Permit Details	_	
OMR	0.3	0	Incidental Boundary Revision	12/26/00	Incidental Boundary Revision-49
OMR	0	0	Revision	01/16/01	Permit Revised-17
OMR	6	0	Incidental Boundary Revision	08/16/01	Incidental Boundary Revision-50
OMR	3	0	Incidental Boundary Revision	08/20/01	Incidental Boundary Revision-51
OMR	0.4	0	incidental Boundary Revision	01/24/02	Incidental Boundary Revision-52
OMR	5	0	Incidental Boundary Revision	05/21/02	Incidental Boundary Revision-53
OMR	0	0	Renewal Letter	07/11/02	PRINTED RENEWAL LETTER
OMR	0	0	Revision	10/16/02	Permit Revised-18
OMR	17	0	Incidental Boundary Revision	12/26/02	Incidental Boundary Revision-55
OMR	0	0	Renewal	01/27/03	Permit Renewed-2
OMR	з	0	Incidental Boundary Revision	01/29/03	Incidental Boundary Revision-54
OMR	0	0	Revision	02/10/03	Permit Revised-19
OMR	0.15	0.15	Incidental Boundary Revision	03/04/03	Incidental Boundary Revision-60
OMR	0.75	0	Incidental Boundary Revision	04/08/03	Incidental Boundary Revision-56
OMR	3	0	Incidental Boundary Revision		Incidental Boundary Revision-57
OMR	4	0	Incidental Boundary Revision	04/21/03	Incidental Boundary Revision-58
OMR	4.65	0	Incidental Boundary Revision	07/11/03	Incidental Boundary Revision-59
OMR	4.85	0	Incidental Boundary Revision		ncidental Boundary Revision-61
OMR	17.59	0	Incidental Boundary Revision		ncidental Boundary Revision-62

ltps://apps.dep.wv.gov/WebApp/\_dep/search/Permits/OMR/Permit\_details.cfm?permit\_id=U001983&d...

3/6

OMR

OMR

OMR

4.85

0

0

Permit Details

0/2/12

Incidental Incidental Boundary 0 01/07/04 Boundary **Revision-63** Revision 0 Revision 02/03/04 Permit Revised-20 Ũ **Revision** 08/24/04 Permit Revised-21 Incidental 09/16/04 Incidental Boundary 0 Boundary

OMR	9	0	Revision	09/16/04	Incidental Boundary Revision-64
OMR	Ó	0	Revision	06/02/05	Permit Revised - 22
OMR	8.85	0	Incidental Boundary Revision	09/29/05	Incidental Boundary Revision
OMR -	3.89	0	Incidental Boundary Revision	Boundary 11/23/05 Incidental Bounda	
OMR	0	0	Revision	12/09/05	Permit Revised
OMR	2.56	2.56	Incidențal Boundary Revision	Boundary 02/22/06 Incidental Bound	
OMR	0.33	0.76	Incidental Boundary Revisión	Boundary 04/19/06 Incidental Bound	
OMR	14,43.	0	Incidental Boundary Revision	Boundary 11/09/06 Incidental Bounda	
OMR	0	0	Permit Transfer	01/22/07	Transfer - Eästem Associated Coal, Llc
OMR	2.93	0	Incidental Boundary Revision	01/31/07	İncidental Boundary Revision
OMR	5	0	Incidental Boundary Revision	03/01/07	Incidental Boundary Revision
OMR	0	8.63	Incidental Boundary Revision	10/29/07	Incidental Boundary Revision
OMR	o	0	Renewal Letter	02/01/08	PRINTED RENEWAL LETTER
OMR	0	0	Renewal Letter	02/01/08	PRINTED RENEWAL LETTER
OMR	0 .	0	Renewal	02/11/08	Permit Renewed
OMR	0	D	Revision	03/25/08	Permit Revised
OMR	7.5	0	Incidental Boundary Revision	06/06/08	Incidental Boundary Revision
	1			1	T

https://apps.dep.wr.gov/WebApp/\_dep/search/Permits/OMR/Permit\_details.cfm?permit\_id=U001983&d...

4/6

Transfer Ownership Only -

# Case 12-51502 Doc 2994-1 Filed 02/27/13 Entered 02/27/13 14:38:49 Exhibit Pg 9 of 69

0/2/12

	•		Permit Deta			<b>.</b>		
OMR	0	D	Perr	nit Tra	nsfer	07/23/08	Eastem Associ	ated Coal,
OMR	o	0	Perr	Permit Transfer		09/05/08	Transfer Ownership Only Eastern Associated Coa	
OMR	0.6	0,6	Bou	lental ndary sion		09/11/08	Incidental Boun Revision	dary
OMR	0	o	Реп	nit Tra	insfer	10/14/08	Transfer Owner Eastern Associ	
OMR	0	Ø	Revi	sion		03/12/09	Permit Revised	
OMR	10.8	0:	Bou	lental ndary sîon	<u></u>	03/24/09	Incidental Boun Revision	dary
ÓMR	0	0.	Ren	ewal L	etter	07/12/12	emailed - lpsmith@patrio	tcoal.com
			Ę	(2) La	ind U:	3- <b>5</b> -3	and and a second se	
Postmir	ning Land I	Use		Indus	strial / C	ommercial		Acres:
Postmir	ning Land I	Üse		Hayla	and or F	asture		Acres:
				(7) V	arianc	:05		
Permit '	Variance	÷	Acreage L	ímitati	on		······································	
Permit '	Variance		In-stream	m drainage control				
Permit '	Variance		Other (plea	ase ex	plain in	comment f	ĩeld)	
Permit '	Variance		Stream Re	locati	òn.			
Permit '	Variance		Within 100	) feet c	of a stre	am		
Permit '	Variance		Within 100	) feet c	of public	road right	ofway	
Permit '	Variance		Permit Variance Within 300 f			····		
				) feet c	of an oc		lling	
					of an oc Inty / (	cupied dwe	lling	
County:	: Mononga	lia			inty / (	cupied dwe		
	: Mononga : Mononga				inty / ( Quad:	cupied dwe Quad	nanasaina na n	steraan ting (ultike) (katalog (ultike)
			5	) Cou	Inty / I Quad: Quad:	cupied dwe Quad BLACKSV	nanasaina na n	
County:		lia	(2) (2) (31)	) Cou	Inty / I Quad: Quad:	cupied dwe Quad BLACKSV WADESTC	nanasaina na n	
County:	: Mononga CTABLE U	lia	(2) (2) (31)	) Cou	Inty / I Quad: Quad:	cupied dwe Quad BLACKSV WADESTO & Units TYPE	nanasaina na n	
County:	: Mononga CTABLE U	lia	(2) (2) (31)	) Cou	Inty / I Quad: Quad:	cupied dwe Quad BLACKSV WADESTC & Units TYPE Surfac	ILLE DWN	
County: INSPE( ENTIRE	: Mononga CTABLE U	lia	(2) (2) (31)	) Cou	Inty / I Quad: Quad:	cupied dwe Quad BLACKSV WADESTC Is Units TYPE Surfac Water	ILLE WWN :e Coal Mine	
County: INSPEC ENTIRE 011	: Mononga CTABLE U	lia	(2) (2) (31)	) Cou	Inty / I Quad: Quad:	cupied dwe Quad BLACKSV WADESTO 9 Units TYPE Surfac Water Water	ILLE DWN e Coal Mine Outfall	
County: INSPEC ENTIRE 011 001	: Mononga CTABLE U	lia	(2) (2) (31)	) Cou	Inty / I Quad: Quad:	cupied dwe Quad BLACKSV WADESTC & Units TYPE Surfac Water Water Water	ILLE DWN e Coal Mine Outfall Outfall	

itps://apps.dep.wv.gov/WebApp/\_dep/search/Permits/OMR/Permit\_details.cfm?permit\_id=U001983&d...

5/6

0/2/12

Permit Details				
007		Water Outfall		
012		Water Outfall		
015		Water Outfall		
014		Water Outfall		
019	-	Water Outfall		
420		Water Outfall		
021		Water Outfall		
10		Water Outfall		
022	_	Water Outfall		
023		Water Outfall		
024		Water Outfall		
025		Water Outfall		
026		Water Outfall		
402		Water Outfall		
008		Water Outfall		
027		Water Outfall		
028		Water Outfall		
005		Water Outfall		
006		Water Outfall		
009		Water Outfall		
010		Water Outfall		
016		Water Outfall		
013		Water Outfall		
017		Water Outfall		
018		Water Outfall		
(1) Perm	it Geograp	ohy		
INSPECTABLE UNIT CODE:	ENTIRE		Show Map	
MAGISTERIAL DIST:	BATTELLE	CLAY		
NEAREST POST OFFICE:	BLACKSVIL	.LE		
LATITUDE:	39° 40'30,00	.0000"		
LONGITUDE:	80° 16'0"			
COUNTY:	Monongalia	lia		
USWRC WATERSHED:	Dunkard Cre			
SCS WATERSHED:	reek			

Click here to see Inspection Details

Click here to see Violation Details

ttps://apps.dep.wv.gov/WebApp/\_dep/search/Permits/OMR/Permit\_details.cfm?permit\_id=U001983&d...

6/6

# Case 12-51502 Doc 2994-1 Filed 02/27/13 Entered 02/27/13 14:38:49 Exhibit Pg 11 of 69


L4 <sup>.</sup>		A STATE		145E
ised 3-	81 RETWIN			
≥ 1 of ₹	DIE C12 14 1982		9	Federal #2 Mine
	SEP 20 DOL	410M		
	SEP 20 10	Ca 24 STATE OF WEST V		
	RECLACIANLA	DEPARTMENT OF NATUR	AL RESOURCES	
		DATE SEPTEMBER 16,	<b>19</b> <u>81</u>	
	Application	for Surface Effects	of Underground 1	Mining
	<b>N</b> . <b>1 N N N</b>			
1.	Permit Applicant	EASTERN ASSOCIATED C	OAL CORPORATION	(412) 288-82
		KOPPERS BUILDING		Telephone N
		PITTSBURGH	Street or Post PENNSYLVANIA	
		City	State	<u> </u>
2.	a. Name of Prop	cosed Mine FEDERAL NO	). 2 MINE	•
		of Mines I.D.# (if any	<u> </u>	
3.	( )Sole Proprietorshi	()Partr	nership	(x)Corporation
			iation	()Agency
4.	Location of the	operation:		
		MONONGALIA CI	LAY - BATTELLE	BLACKSVILLE
		County	Mag. Dist.	Nearest Post Off
		Longitude 80" 16' 00	)" Latitud	le_39° 40' 30"
5.	Coal Seam to be	Mined: PITTSBURGH CO.	AL SEAM	•
6.	· Type of Operatio	on: () Up-dip Minin		own din Nicis-
_			ש (א פי	wwwaip mining
7.	Drainage Pattern	1		
	MIRACLE RUN	DUNKARD		MONONGAHELA
	Receiving Str		ary of	Watershed
8.	Total Acres to b	e Disturbed: <u>53</u>	Total	Bond: <u>\$53,000.00</u>
	Insert the follo	wing attachments as s	ucceeding pages	to this form.
. 9.		(*)Insurance		
. 9.	(X)iecal Ad		( )UEN	er (Specify)
9.	( <sup>x</sup> )Legal Ad. (Sample Copy)	Certificate	l de la constante de	
. 9.		Certificate ATTACHMENT 3		
9.	(Sample Copy)	•		
9.	(Sample Copy)	ATTACHMENT 3 FOR DNR USE 0		90V41

N

-	· · ·	
DR-14	·	
Revised 3 page 2 of		
10.	Postamana Pard (\$10.000 History)	
10.	Performance Bond (\$10,000 Minimum)	
	Complete Item "a" or "b"	
	a. Full Permit Bond:	
	Total Permit Area <u>53</u> X \$1,000.00/AC = <u>\$ 53,000.00</u> Acres Required Bond	
	Type of Bond:	
	(x) Surety Safeco Bonding Company Bond Number	
	<pre>( ) Collateral ( ) Cashiers Check #</pre>	
	() Escrow Account () Self Bonding	
	() Combination	
	Specify	
	b. Incremental Permit Bond NA	
• .	Total Permit AreaX \$1,000.00/AC = <u>\$    000.00</u> Acres Required Bond	
	Bond is being posted for increment numberas indicated the proposal map. This increment consists ofacre for which bond is posted in the amount of <u>\$000.00</u>	
	Type of Bond:	
	() Surety	•
	Bonding Company Bond Number	-
	( ) Collateral	
	<pre>( ) Cashiers Check # ( ) Certificate of Deposit #</pre>	
	() Escrow Account () Self Bonding	
	( ) Combination	
Č.	Specify **NOTE** Resubmit this page for each additional increment to be bonded unce this permit.	ier
- 11.	Filing Fee:	
	() Cashiers ( <sub>X</sub> ) Certified <u>20340</u> Check Check Check Number	

. .,

# Filed 02/27/13 Entered 02/27/13 14:38:49 Pg 13 of 69



Exhibit

# OWNERS OF RECORD OF PROPERTY TO BE MINED

ATTACHMENT 4

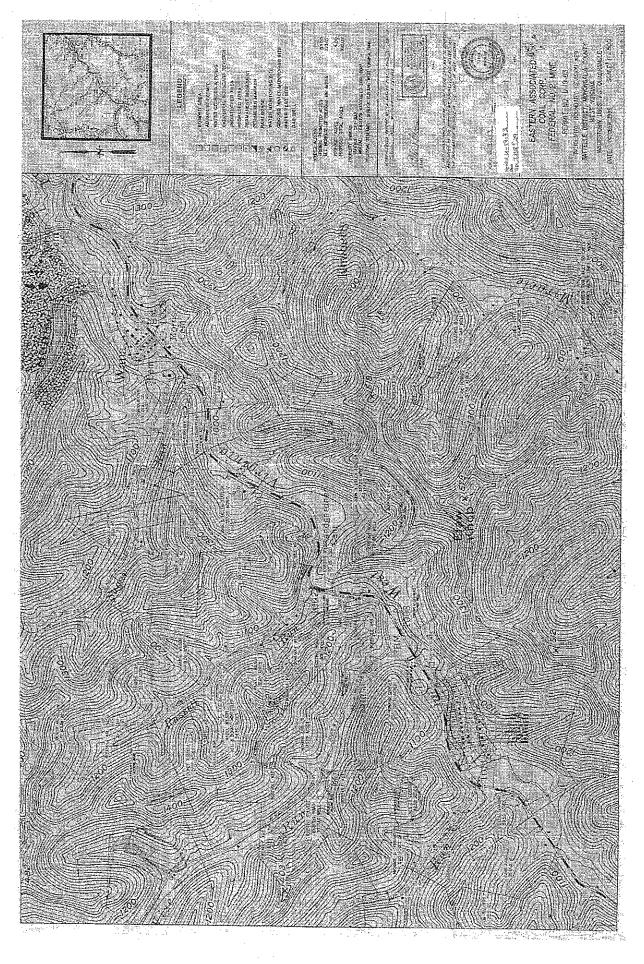
Case 12-51502 Doc 2994-1 Filed 02/27/13 Entered 02/27/13 14:38:49 Exhibit Pg 15 of 69

### CIMERS OF RECORD OF PROPERTY TO BE MINED DR-14 FEDERAL #2

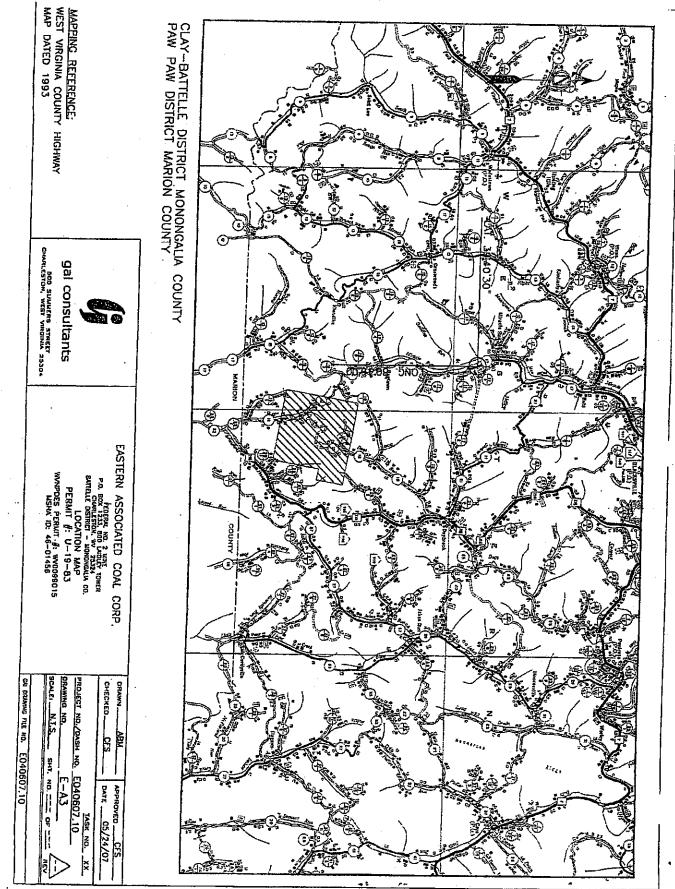
٢

NAME	<u>STREET</u>	<u>CITY</u>	<u>STATE, ZIP</u>	<u>COURTHOUSE</u>	ECORDED AT BOOK NO.
heeling Dollar avings and Trust astern Associated onl Corp.	1315 Market St. Koppers Bldg.	Wheeling Pittsburgh	WV 26003 PA 15219	Monongalia Monongalia Monongalia	Deed Book ( Deed Book ( Deed Book 7
eeling Dollar wings and Trust	1315 Market St.	Wheeling	₩V 26003	Monongalia	Deed Book 6
•					

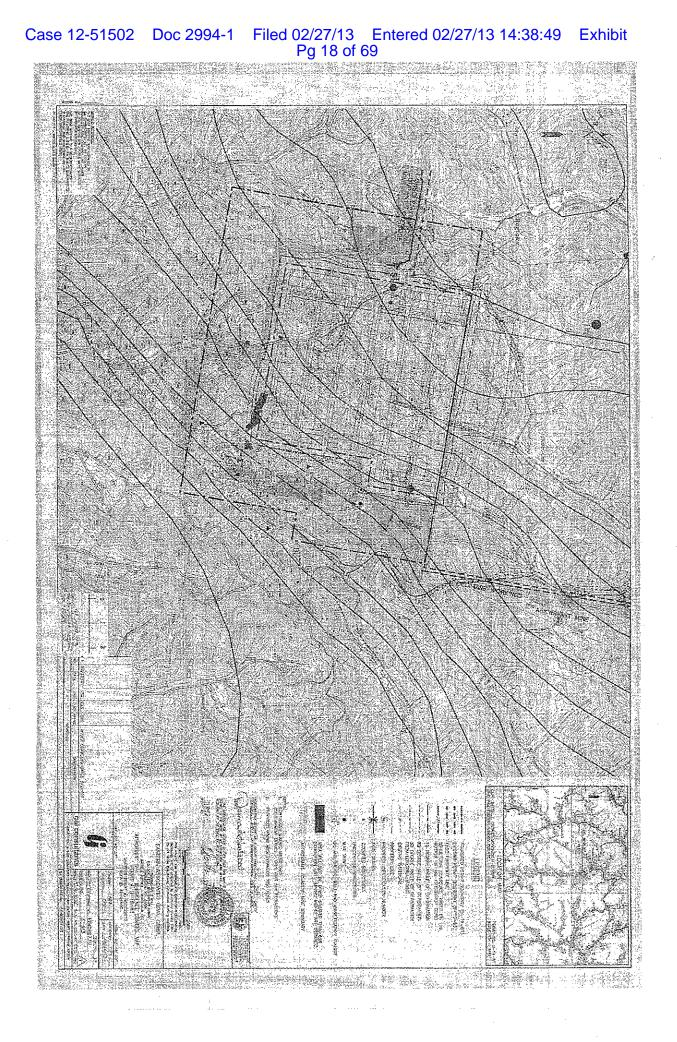
# Case 12-51502 Doc 2994-1 Filed 02/27/13 Entered 02/27/13 14:38:49 Exhibit Pg 16 of 69

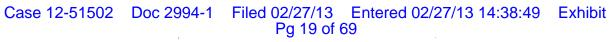


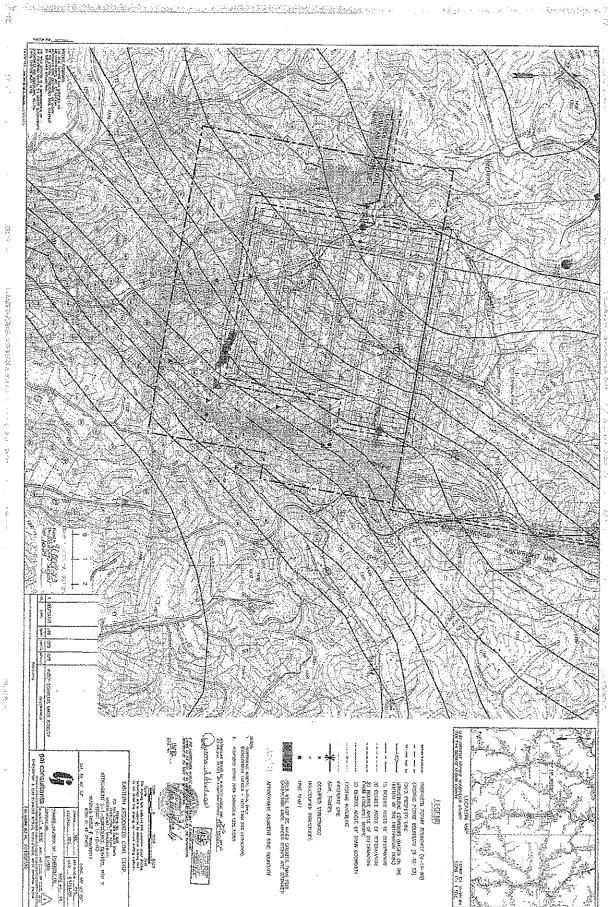
994-1 Filed 02/27/13 Entered 02/27/13 14:38:49 Exhibit Pg 17 of 69




.








# Case 12-51502 Doc 2994-1 Filed 02/27/13 Entered 02/27/13 14:38:49 Exhibit Pg 20 of 69



. . .



### Case 12-51502 Doc 2994-1 Filed 02/27/13 Entered 02/27/13 14:38:49 Exhibit Pg 22 of 69

MR-17-AD

۱

Revised 10/06

#### STATE OF WEST VIRGINIA DEPARTMENT OF ENVIRONMENTAL PROTECTION DIVISION OF MINING AND RECLAMATION

# RENEWAL ADVERTISEMENT

#### **INSTRUCTIONS**

This advertisement is for a renewal application for a Chapter 22A, Article 3 permit.

Ad will be published once a week for four successive weeks with six full days between publications.

Date of Publication:

Final Date of Publication:

#### **ADVERTISEMENT**

Notice is hereby given that <u>Eastern Associated Coal LLC, P.O. Box 1233, 202</u> <u>Laidley Tower, 500 Lee Street, Charleston, WV 25324</u> has a permit on file with the Department of Environmental Protection (DEP) for the surface mining of approximately <u>371.93</u> acres and has submitted an application to the DEP, <u>105 South Railroad Street</u>, <u>Philippi, WV 26416</u>, for renewal of Article 3 Permit Number <u>U001983</u> to <u>Deep Mine</u> in the <u>Pittsburgh</u> seam of coal.

The operation is discharging into <u>unnamed tributary of Miracle Run, unnamed</u> <u>tributary of the Right Branch of Miracle Run, Right Branch of Miracle Run,</u> <u>Building Run, Thomas Run, and Honey Run, all of Miracle Run of Dunkard Creek;</u> <u>unnamed tributary of Wise Run, unnamed tributary of Shriver Run, unnamed</u> <u>tributary of Range Run, Sugar Run, Russell Run, Range Run, and Shriver Run, all</u> <u>of the West Virginia Fork of Dunkard Creek; unnamed tributary of Shriver Run, all</u> <u>of the West Virginia Fork of Dunkard Creek; unnamed tributary of Shriver Run, all</u> <u>unnamed tributary of Days Run, Shriver Run, Building Run, and Days Run of</u> <u>Dunkard Creek</u> of <u>Monongahela River</u> and is located <u>3.5</u> (miles), <u>Southwest</u> of <u>Blacksville</u> in <u>Battelle</u> District of <u>Monongalia</u> County, Longitude <u>80 ° 16 ' 14</u> " and Latitude <u>39 ° 40 ' 30</u> " (Coordinates from USGS Topographic Map).

Page 1 of 3

MR-17-AD

)

Revised 10/06

Surface of the area associated herewith is owned by:

NAME	ADDRESS
See Attachment "A"	

\*and the mineral associated herewith is owned by:

· ·	
NAME	ADDRESS
Suncrest Resources, LLC	2550 East Stone Dr., Suite 200, Kingsport, TN 37660

Surface of the area within 100 feet of the permit area is owned by:

NAME	ADDRESS
See Attachment "B"	· · · · · · · · · · · · · · · · · · ·

\*and the mineral within 100 feet of the permit area is owned by:

NAME	ADDRESS
Suncrest Resources, LLC	2550 East Stone Dr., Suite 200, Kingsport, TN 37660
Consolidated Coal Company	P.O. Box 100, Osage, WV 26543

Written comments and/or requests for an informal conference of the permit renewal application shall identify the applicant and application number and will be received by the Permit Supervisor at the DEP address above until \_\_\_\_\_\_\_, or thirty (30) days from date of <u>final publication</u>. A copy of the application will be available for review until \_\_\_\_\_\_, or thirty (30) days from date of final publication in the DEP Regional Office located at the address above AND in the <u>Monongalia</u> County Clerk's Office during normal business hours.

DEP Telephone No. (304) 457-3219 Pen

Permit No. U001983

\*These items are to be completed only for operations involving mineral removal.

Include location map in accordance with 38-2-3.2(b)(2)

Page 2 of 3

)

)

· . . .

# Filed 02/27/13 Entered 02/27/13 14:38:49 Exhibit Pg 24 of 69

Correction #\_\_\_\_ Date:\_\_\_\_\_\_\_

### Eastern Associated Coal Corp Federal No. 2 Mine Permit Renewal U-19-83 Renewal Advertisement

#### ATTACHMENT "A" (surface owners)

Eastern Associated Coal LLC	D.O. Boy 1922 Charlester MULOFOOA
Ike & Minnie Cook, c/o Norman Brookov	P.O. Box 1233, Charleston, WV 25324
John Fox, c/o Bonnie Humberson	
Kelli Wilson	Route 1, Fairview, WV 26570
Alfred Fordyce	339 Blue Goose Road, Fairview, WV 26570
	Route 2, Fairview, WV 26570
Frank E. & Rosina Toothman	Route 1, Box 25A, Fairview, WV 26570
Robert F. & Joyce M. Lunsford	Route 1, Fairview, WV 26570
Jason Shriver	1912 Crossroads RD, Fairview, WV 26570
Dale Gallagher	Route 1, Fairview, WV 26570
James and Joanna Robbins	Route 2, Fairview, WV 26570
Richard E. & Jackie S. Shriver	Route 1, Box 143, Fairview, WV 26570
Dennis Snyder	Route 1, Box 80, Blacksville, WV 26521
Kenneth (Ralph) King	Route 1, Fairview, WV 26570
Kent A, Leonhardt	616 Happy Lane, Fairmont, WV 26554
Edwin D. & Jane C. Michael	325 Baldwin Street, Morgantown, WV 26505
Sara J. Cole	Route 1, Fairview, WV 26570
Russell L. & Virginia Toothman	Route 1, Box 25A, Fairview, WV 26570
Leroy Barr	Route 2, Fairview, WV 26570
Robert Shuman	Morgantown, WV 26505
Richard Shriver	Route 1, Fairview, WV 26570
Janice Stiles	6510 Mason-Dixon Highway, Blacksville, WV
	26521
Dennis Snyder	P.O. Box 103, Pentress, WV 26544
William Conners	Route 1, Fairview, WV 26570
Naomi Tuttle estate, c/o Naomi Lemley	Route 7, Box 130, Fairmont, WV 26554
Brian, William & Kenneth Jr. Nicholson	P.O. Box 1, Normalville, PA 15469
Mary E. McClure	Wana, WV 26590
Gale Freeland	Wana, WV 26590
Bonnie Hostutler, Jackie Wilson, Larry	c/o Sharon Lemley, 2155 Mason Dixon
Wilson & Sharon Lemley	Highway, Core, WV 26541-7211
John Statler	Route1, Wadestown, WV 26589
Howard Shriver	70 Wise Run Road, Wadestown, WV 26590
John Wise	Box 8, Wana, WV 26590
Donald White	9050 Macon Divon Highway Wedestern 184
	9050 Mason Dixon Highway, Wadestown, WV 26589
Jesse Howard	
Stella Tennant	Route 1, Box C-34, Fairview, WV 26570
Chester DeBerry	HC 67, Box 24, Wadestown, WV 26589
Consolidated Natural Gas	Route 1, Box 70, Fairview, WV 26570
	Union National Center West, P.O. Box 2868,
Douglas Sanders	Clarksburg, WV 26302-2868
David Sago	HC 67, Box 4, Wadestown, WV 26589
ames Stiles	HC 67, Box 6, Wadestown, WV 26589
Ziyde Cottrell	Route 1, Box C16, Fairview, WV 26570
	c/o Hampton Cottrell, HC 67, Box 19, Wana,
Bary Conner	WV 26590
Clark Stiles	Rt. 2, Box 40, Fairview, WV 26570
	605 Lakeview Drive, Parkersburg, WV 26101
Donzel Walls	P.O. Box 245, Blacksville, WV 26521

Filed 02/27/13 Entered 02/27/13 14:38:49 Exhibit Pg 25 of 69

(

	·
	-
170 South Main Street, New Martinsville, WV	Mary Lou Berane & Fannie Jarrett
1984 Daybrook Road, Fairview, WV 26570	Emma Michael
1980 Daybrook Road, Fairview, WV 26570	Michael Opyoke
1978 Daybrook Road, Fairview, WV 26570	Florence Trader
122 Conner School Road, Fairview, WV 26570	Shirley Stieringer
526 Musgrave Street, Clarksburg, WV 26301	Gary Copeland
126 Conner School Road, Fairview, WV 26570	Jimmy Rinehart
R.R. 4, Box 162, Ligonier, PA 15658	Mark Gray
540 Upper Days Run Road, Fairview, WV	Kevin Brewer
P.O. Box 813, Granville, WV 26534	Douglas Lancaster
88 DeVine Road, Fairview, WV 26570	Joseph Tennant & Robert Berry
434Upper Days Run Road, Fairview, WV	Gordon Properties
102 Blue Goose Road, Fairview, WV 26570	Bennie Wilson
1476 Daybrook Road, Fairview, WV 26570	Blendine Eddy etal
2207 Daybrook Road, Fairview, WV 26570	Wilford DeVine
131 Shriver Run Road, Fairview, WV 26570	Carmel Brookover, Jr.
P.O. Box 55, Riggers, AR 72413	Karl Tennant
88 Devine Road, Fairview, WV 26570	Robert Berry
7 Shriver Run Road, Fairview, WV 26570	Everett Reeves
177 Blue Goose Road, Fairview, WV 26570	Ronnie Moore
19 Shriver Run Road, Fairview, WV 26570	Carl Moore
339 Blue Goose Road, Fairview, WV 26570	nosliw ndol
259 Shriver Run Road, Fairview, WV 26570	Matt McClain
153 Blue Goose Road, Fairview, WV 26570	Angela Chisler
P.O. Box 86, Fairview, WV 26570	William & Patricia Bunner
1149 Jakes Run Road, Fairview, WV 26570	KICUSTO FTRANCIS
67 Smith Road, Morgantown, WV 26501	George Layne & Donna Gamble
8 Shriver Run, Fairview, WV 26570	Norman Brookover
Rt. 1, Box 9, Wadestown, WV 26589	Edward Brown
Rt. 1, Box 11, Wadestown, WV 26589	William Spears
601 Main Street, Follansbee, WV 26037	Albert Roupe
1891 Daybrook Rd., Fairview, WV 26570	Everett Barr
2905 Fam Run Road, Alexanderia, WV 22301	Inge Koch etals
Rt. 1 Box 67, Wadestown, WV 26589	ThubooW ansl VisM
33 Honey Run Road, Fairview, WV 26570	Vernon Toothman
Rt. 1, Box 6-A, Wadestown, WV 26589	Robert Myers
Rt.1, Box 58-A, Wadestown, WV 26589	Haskell Tennant
Rt. 1 Box 60-A, Wadestown, WV 26589	slisW ssmort
Rt. 1, Box C-6, Wadestown, WV 26589	Opal Howard
6823S VW , mwotsebsW , A-2 xog , h .19	Betty Baird
Route 68, Pentress, WV 26524	Donzel Ammons
Rt. 1, Box C5, Fairview, WV 26570	Roy Chisler
Rt. 1, Box 63J, Core, WV 26529	Richard Bartholomew
HC 67, Wadestown, WV 26589	Thomas Sanders
HC 67, Box 4, Wadestown, WV 26589	

(sufface owners) ATTACHMENT "A"



Eastern Associated Coal Corp Federal No. 2 Mine Permit Renewal U-19-83 Renewal Advertisement

ł

)

----

ļ

•• --

# Filed 02/27/13 Entered 02/27/13 14:38:49 Exhibit Pg 26 of 69

Correction # 1 Date: 11-16-07

Eastern Associated Coal Corp Federal No. 2 Mine Permit Renewal U-19-83 Renewal Advertisement

### ATTACHMENT "A" (surface owners)

Tracy Chisler	c/o Roddy Chisler, 347 Conner School Road, Fairview, WV 26570
Nickolas Zara	727 Upper Days Run Road, Fairview, WV 26570
Gerry Mayfield	35 Mackey Lane, Morgantown, WV 26508
Joseph Shumioff	256 Conner School Road, Fairview, WV 26570
Fred Mason	132 Blue Goose Road, Fairview, WV 26570
John Paul Fox etal	6536 Mason Dixon Highway, Blacksville, WV 26531
Alien Moore	Box 219 Barrackville, WV 26559.
Jacob Moore	Route 2, Box 276-AA, Fairview, WV 26570
Barbara Shriver	70 Wise Run Road, Wadestown, WV 26590
Jackie Wilson	93 Russell Run Road, Wadestown, WV 26589 279 Thomas Run Road, Blacksville, WV 26521
L. Douglas Tennant	279 Thomas Run Road, Blacksville, WV 26521
Franklin Chisler	1651 Days Run Road, Fairview, WV 26570
Ronald Ammons	Route 1, Box 66-A, Wadestown, WV 26589
Nova Sheets	Route 1, Box 58, Wadestown, WV 26589
Patty Ann Kassay	1991 Daybrook Road, Fairview, WV 26570
······································	
	······································

Eastern Associated Coal Corp Federal No. 2 Mine Permit Renewal U-19-83 Renewal Advertisement

## "A" TNEMHOATTA (sufface owners)

		<u> </u>		33° 33' 13''	Z∀	80° 20' 00 <sup>H</sup>	01 74 00	
			80c 181 18m	30° 39' 14"	YA 7		38. 45. 18.	<u> </u>
			80° 20' 12"	30a 30. 31 alm	XV	80. 50. 01.	380 41, 18.	<u> </u>
			80. 10, 31,	33e 33i 32i		800 11, 31 <u>1</u>	380 41, 52.	<u> </u>
	·		80. 14, 45.		<u>WA</u>	80° 16' 00"	380 41, 28	M
			80. 50, 16.	380 401 4311	VA	10 16L 08	330 41, 35"	٨
				33. 40, 38.		121 191 08	380 45, 00	n
		<u>┼╌───</u> ───┥	80. 13. 58.	330 331 431	TA TA	80° 20' 30"	33. 41. 24	1
	·	┠┈─────		330 331 2911	SV	80a 13a 00a	30. 41. 42.	S
80. 13. 31.	38. 40. 30		80. 18, 30.	38- 38, 48.	<u>я</u>	806 18, 23	230 44. PLu	<u> </u>
80. 14. 15.		<u>DAA</u>	80° 18' 52"	30° 39' 57'	DA			· •
80° 13 45"	38, 38, 42 <u></u>		80° 19' 20"	190 i07 o66	d∀	80° 18' 12"	380 45, 08.	
80° 13' 15"	33° 38' 54"	OAA	80. 13, 13,	38° 40' 22"	OA	42E .61 .08	380 45 . 55.	d
	33° 38' 44"	NAA	80° 20' 24"	11.07 off	NA	80. 19. 25.	33° 42' 20"	<u> </u>
80. 15, 33.	38. 40, 50,	MAA	80. 50. 15.	380 40, 28.	MA	80. 12. 12.	38. 33. 50.	N
800 14, 051	33 <u>o 33</u> , 0 <u>3</u> 1	AAL	80. 18. 52.	330 VO. 31.	<u></u>	80, 20, 08.		<u></u>
461 171 008	38, 38, 25,,	AAK	80° 18' 22"	30. 40, 06	<b>V</b> K	80. 14. 54.	36. 45, 10,	7
80. 12, 14"	38. 40, 06.	LAA	14. 92 at a 24	300 40, 301		800 13, 00	38- 41, 05.	<u> </u>
80° 13' 55"	33. 33. 38.	IAA	80. 16, 12.	38. 48. 28.	IA I		330 40, 12.	<u>1</u>
80° 15' 02"	38. 38. 35. 55.	HAA	80. 50. 14.	33. 10, 29.			380 44, 43.	<u> </u>
<u>80° 13' 58"</u>	38. 38. 43.	AAG	80. 50. 13.	330 40. 22.	HA	800 18, 001	38- 41, 00.	<u> </u>
80° 13' 02"	38, 38, 28,	FAA	80. 18. 12.	330 401 401	<u> 9</u> A	800 18, 1011	38° 38' 10"	อ
80. 13, 41.	38. 40. 02.	AAE	80, 18, 48,	the second s	₹A	80. 12, 30,,	38, 231	4
800 14, Sen	38, 38, 33.	QAA	80° 18' 46"	330 411 02.	3A	80° 16' 23"	38° 38' 43"	а
800 141 2011	38. 38, 38,	AAC A		330 41, 49.	QA	all .91 .08	23° 33' 51"	a
1.07.61.08	33. 33, 03.		80. 50. 15.	330 41, 19.	VC	00 .91 .08	181 .07 .6E	2
80. 13. 05.	380 381 281	844	80. 13. 31.	38. 41, 55.	84	80° 15' 50"	39.40, 02.	8
LONGITUDI	the second s	AAA	<b>80° 16' 00''</b>	38° 40' 30"	AA .	80.18, 32.	380 40, 30	A
	LATITUDE	LOCATION	LONGITUDE	<b>JOUTITAL</b>	LOCATION	LONGITUDE	<b>JOUTITAJ</b>	<b>LOCATION</b>
							V	

01 00

71 61 00

Case 12-51502 Doc 2994-1

ł

Filed 02/27/13 Entered 02/27/13 14:38:49 Exhibit Pg 27 of 69

# Exhibit B

Said Strata Mine Services, LLC, Invoices, denoting Purchase Order No. 611673-0755, dated March 13, 2012, and related Invoice Nos. SI13769, SI13770, SI13771, SI13830, SI13831 and SI14077 denoting the materials and labor provided, the date of the provision of such materials and labor, the contract price, payments thereon and amounts owed, affixed hereto.

# Case 12-51502 Doc 2994-1 Filed 02/27/13 Entered 02/27/13 14:38:49 Exhibit Pg 29 of 69

					:
( =====		•••		•	
		· · · · · ·			. :
4) 280-0580	• • • • • • • • • • • • • • • • •	(204) 240-7820		A TEDDER	CN398 1K097
FAX NUNBER		TELEPHO		AMAR	
UM	ITE OUTSEL TOATED	O THE PURCHASING C	C SNOILSEND	ASE DIRECT	37d
	ED FROM TIME TO	VAD MICE BE KODIEI	10 SELLER	HOUT NOTICE	LINE.
00.000,0>	I TEO OUOTETOU	IN THE TERMS AND THE T	1 1396905 5	T NJATNA JOW	2020 - 0721 - 1 - 2
THUCHA LATOT	UIABER WITH	PING PRESENCE ORDER	Ne of shire of the c	ICT OL TVDI Nyr Inaoic	STICTION STICT
7 OL J	39A9				
	•				
-	·	· .	,		
		н. С. С. С			
		•			
•					
		· .			
		•			•
		••			
	<b>75</b> 8	RURCHASE ORDER	O UNE XXX	e	
		02\56\5015 ***	<pre>KEGNISED' KEGNISED' K</pre>		
-		TALLATION FOR WEEK	SNI DENNAJA	1	
	( OF	D BE DEFINEBED MEEN	A STAIRELS T		
	AEG SA NOIT	19371838 1337214 98	PROPOSAL #2		
90'T	NOTTON ARCTIC	TTE DVERCAST CONSTRUCTION	SNG FOIANTS		
· · · · · · · · · · · · · · · · · · ·		Z 98	SEX JOINNES		T N J EV
ONIT PRICE		DESCRIPTION		QIANTITY ORDERED	LING ONIT
		L			
47NG1 93179	IGUS TOONTEN SNAAT	1	52	01-166-922-	I IXA1
	EQB:				
AID BUT CHARGED TO	FRT CHARGES: PREP	54943	ΨA		RICHLA
•	NET IN 30	]	วาา (รสว)	1.183 MINE ZEBAI	ATANTS KOB 09
16 Efiked	TERMS: NUTUALLY D				
<u> </u>		1 1161-699 (902) (3N(		0099-5/2	HONE: (214)
alifetta and strated in the statest	2f		EZ89-9	99129 0N	SINO7 '15
5520-529779	1 60't	A MIRACLE RUN ROAD	Hi.er	NOITARO9903	ES838 X06 .0.9
		STERN ASSOCIATED CO	문희		I INWINTERAC WI
ABRNUN ABORD JEAH		STERN ASSOCIATED CO	N 11	, JADD 03TAJ	EASTERN ASSOC

#### Filed 02/27/13 Entered 02/27/13 14:38:49 Exhibit Pg 30 of 69



Strata Mine Services, LLC. a subsidiary of Strata Worldwide, LLC WORLDWIDE 8995 Roswell Road Sandy Springs, GA 30350

740.695.6880

Bi∥

To: Eastern Associated Coal, LLC (Federal) Patriot Coal Federal #2 Mine PO BOx 66823 St Louis, MO 63166-6823

INVOICE

Invoice Number: SI13769

Invoice Date: 06/29/12

Page: 1

Ship

To: Eastern Associated Coal, LLC Federal #2 Warehouse 1044 Miracle Run Road Fairview, WV 26670-0144

Quantity

1,600

Alterini Subjectio Selec Tas Aniount Exemptorion Sules Tax... Sumotal:

Del. Ticket # Ship Via Ship Date 03/16/12 Due Date 07/29/12 Terms Net 30 Days	Customer ID P.O. Number P.O. Date Our Order No. SalesPerson Job #	PATRIOT COAL-FEDERAL 611673-0755 03/16/12 SO3527 Dan Conaway J3392
---	--	---

Wire lote SWIFT# BRBTUS33XXX Rooting#091606022 Act#164790508576 Total Stick Into Sp

Mail to: 6995 Roswell Rd, Sandy Springs, GA 30350

#### tem/Description

PANELS-4X20 4'x20' Panels

Remit Wijestach:

Checks:

State Mine Services, LLC UIS Bank P.O. Boc 800010 Chicago (L-60680-8010

**Unit Price** 

11.60

**Total Price** 

18,560.00

0.00 18,560,00 18,560,00

18:560.00

#### Filed 02/27/13 Entered 02/27/13 14:38:49 Exhibit Pg 31 of 69



One Trates A

Strata Mine Services, LLC. a subsidiary of Strata Worldwide, LLC 8995 Roswell Road Sandy Springs, GA 30350

740.695.6880

周訊

To: Eastern Associated Coal, LLC (Federal) Patriot Coal Federal #2 Mine PO BOx 66823 St Louis, MO 63166-6823

INVOICE

Invoice Number: SI13770

Invoice Date: 05/29/12

Page: 1

Ship

To: Eastern Associated Coal, LLC Federal #2 Warehouse 1044 Miracle Run Road Fairview, WV 26570-0144

Amount Subject to Sales Tax: Amount Election From Sales Tax:

Subtotal: Total Sales Tax:

6.903

Ship Via Ship Date 03/16/12 Due Date 07/29/12 Terms Net 30 Days	Customer ID P.O. Number P.O. Date Our Order No. SalesPerson Job #	PATRIOT COAL-FEDERAL 611673-0755 03/16/12 SO3527 Dan Conaway J3392	
--	--	---	--

Item/Description	Quantity	Unit Price	Total Price
LBR-UG SUPER Underground Supervisor	24.5	41.6702	1,020.92
LBR-UG-HOUR Underground Hours	84.5	35.88	3,031.86
LBR-UG-HOUR Underground Hours OT	31.5	53.82	1,695.33
LBR-MOTEL Motel/Per Diem	11	105.00	1,155.00

and the second

. . .

Remit Strata Mine Services, H.C. Wires/ACH: U.S. Bank P.O. Box 809010 Chicago, 1L 60680-9910 Wire Info: SWIFT #. BRBTUS33XXX: Routing #.091000822; Acc# 104790508576. Total m USD Mail to: 8995 Roswall Rd, Sandy Springs, GA 30350 Checks:

Filed 02/27/13 Entered 02/27/13 14:38:49 Exhibit Pg 32 of 69



Strata Mine Services, LLC. a subsidiary of Strata Worldwide, LLC WORLDWIDE 8995 Roswell Road Sandy Springs, GA 30350

#### 740.695.6880

剧制

Remit

Checks.

Strate Mine Services LLC

To: Eastern Associated Coal, LLC (Federal) Patriot Coal Federal #2 Mine PO BOx 66823 St Louis, MO 63166-6823

# **INVOICE**

Invoice Number: SI13771

Invoice Date: 08/29/12

Page: 1

Ship

To: Eastern Associated Coal, LLC Federal #2 Warehouse 1044 Miracle Run Road Fairview, WV 26570-0144

Amount Subject to Sales Tax Amount Exempt from Sales Tax Subtofal: Total Sales Tax

1570

800.00 800.00

Del. Ticket #		Customer ID	PATRIOT COAL-FEDERAL
Ship Via			611673-0755
Ship Date	03/16/12		
Due Date		P.O. Date	03/16/12
	07/29/12	Our Order No.	SO3527
Terms	Net 30 Days	SalesPerson	Dan Conaway
		Job #	J3392

tem/Description	· .	Quantity	Unit Price	Total Price
FREIGHT FREIGHT		2	900.00	1,809.00

Wines/ACH: Strata-Mine Services LLC Wines/ACH: U-S. Bank P.O. Box 809010 Chicago, ILS65880-9010 XVire Info: SWIET # BRBTUS33XXX: Routing # 091000922 Accts 104799508576 Total in USD:

Mail to: 8995 Roswoll Rd, Sandy Springs GA 30350

------

#### Filed 02/27/13 Entered 02/27/13 14:38:49 Exhibit Pg 33 of 69



Strata Mine Services, LLC. a subsidiary of Strata Worldwide, LLC 8995 Roswell Road Sandy Springs, GA 30350

## INVOICE

Invoice Number: SI13830

Invoice Date: 06/29/12

Page: 1

Ship

To: Eastern Associated Coal, LLC Federal #2 Warehouse 1044 Miracle Run Road Fairview, WV 26570-0144

Amount Subjectio Sales Tax Amount Exemptition Sales Tax

. .

Subtolar

Total Sales Tax Total in USD:

2 632 03

2,632,03

0.00 12,632.03

Del. Ticket # Ship Via Ship Date Due Date Terms	03/16/12 07/29/12 Net 30 Days		· · · ·	P.O. Number P.O. Date Our Order No.	PATRIOT COAL-FEDERAL 611673-0755 03/16/12 SO3527 Dan Consway J3392	
---	-------------------------------------	--	---------	---	---	--

tem/Description	Quantity	Unit Price	Total Price
LBR-UG SUPER Underground Supervisor	40	41.67	1,666.80
BR-UG SUPER Underground Supervisor OT	5.5	62.51091	343.81
BR-UG-HOUR Underground Hours	179.5	35.88	6,440.46
BR-UG-HOUR Underground Hours OT	30	53.82	1,614.60
BR-MOTEL Motel/Per Diem	12	105.00	1,260.00
PUMP - GUNITE GUNITE PUMP	4	200.00	800.008
UR-SUP BILLABLE PRODUCTIONS SUPPLIES	1	506.36	50 <b>6.36</b>

Remit Strata-Mine Services/LEC Amount Subj Wines/ACH: U.S. Back Amount Exempt P.O. Box/809010 Chicage-(E)64680-9010 Wire/Info\_SVIET# BRBTUS33XXX\_Routing# 091060022; Acc# 104790508576

Mall to: 8996 Reswell Rd, Sandy Springs, GA 30350

B扪

Remit

Checks:

To: Eastern Associated Coal, LLC (Federal) Patriot Coal Federal #2 Mine PO BOx 66823 St Louis, MO 63166-6823

740.695.6880

#### Filed 02/27/13 Entered 02/27/13 14:38:49 Exhibit Pg 34 of 69

WORLDWIDE

Strata Mine Services, LLC. a subsidiary of Strata Worldwide, LLC 8995 Roswell Road Sandy Springs, GA 30350

Mail to: 8995 Roswell Rd. Sandy Springs, GA 30350

740.695.6880

Bill

To: Eastern Associated Coal, LLC (Federal) Patriot Coal Federal #2 Mine PO BOx 66823 St Louis, MO 63166-6823

INVOICE

Invoice Number: SI13831

Invoice Date: 06/29/12

1 ÷

÷

Page: 1

**Unit Price** 

**Total Price** 

Ship

To: Eastern Associated Coal, LLC Federal #2 Warehouse 1044 Miracle Run Road Fairview, WV 26570-0144


Quantity

Del. Incket # Ship Via Ship Date Due Date Terms	03/16/12 07/29/12 Net 30 Days	Customer II P.O. Numbe P.O. Date Our Order N SatesPersor Job #	er 611673-0755 03/16/12 lo. SO3527
		JUD # ·	J3392

tem	/Des	crip	tion
-----	------	------	------

FREIGHT FREIGHT

Checks.



#### Filed 02/27/13 Entered 02/27/13 14:38:49 Exhibit Pg 35 of 69



Strata Mine Services, LLC. a subsidiary of Strata Worldwide, LLC 8995 Roswell Road Sandy Springs, GA 30350

740.695.6880

Bill

To: Eastern Associated Coal, LLC (Federal) Patriot Coal Federal #2 Mine PO BOx 66823 St Louis, MO 63166-6823 INVOICE

Invoice Number: SI14077

Invoice Date: 07/31/12

Page: 1

0.00

700.00

700.00

700.00

0.00

Ship

To: Eastern Associated Coal, LLC Federal #2 Warehouse 1044 Miracle Run Road Fairview, WV 26570-0144

Del. Ticket # Ship Via Ship Date 03/16/12 Due Date 08/30/12 Terms Net 30 Days	Customer ID PATRIOT COAL-FEDERAL P.O. Number 611673-0755 P.O. Date 03/16/12 Our Order No. SO3527 SalesPerson Dan Conaway Job # J3392
---	---

tem/Description	Quantity	*******	Unit Price	Total Price	
FREIGHT	1		700.00	700,00	

Remit Strata Mine Services, LLC. Amount Subject to Sales Tax: Wires/ACH, U.S. Bank Amount Exempt from Sales Tax: P.O. Box 809010 Subtofal. Chicago, IL 60680,9010 Total Sales Tax: Wire Info: SWIFT #: BRBTUSS3XXX Routing # 091000022 Acc# 104790508576 Total in USD:

Checks: Mail to: 8995 Roswell Rd, Sandy Springs; GA 30350

#### Filed 02/27/13 Entered 02/27/13 14:38:49 Pg 36 of 69

MARION COUNTY CLERKY

Instrument 201200014344 Exhibit

PAGE 02/02 Book Page 15 106

10/04/2012 10:41

3043675448

## Notice of Mechanic's Lien

To: Wesbanco Bank, Inc., f/k/a Wheeling Dollar Savings & Trust Co. One Bank Piaza Wheeling, WV 26003

> Suncrest Resources, LLC 13905 MacCorkle Avenue, East One Carbon Center, Suite 100 Chesapeake, WV 25315

Patriot Coal Corporation 500 Lee Street, East, Suite 202 Charleston, WV 25301

Eastern Associated Coal, LLC 500 Lee Street, East, Suite 202 Charleston, WV 25301 201200014344 Filed for Record in MARION COUNTY, WV JANICE COSCO, COUNTY CLERK 10-04-2012 At 10:37 gm. MECH LIEN 42.00 Book 15 Page 106 - 139

You will please take notice that the undersigned, Strata Mine Services, LLC, a subsidiary of Strata Worldwide, LLC, 67925 Bay Berry Drive, Saint Clairsville, Ohio 43950, a Georgia corporation, has furnished work and materials to you, by and through your agents, Eastern Associated Coal, LLC, a wholly owned subsidiary of Patriot Coal Corporation and/or Patriot Coal Corporation, for the following project; Eastern Associated Coal, LLC – Federal No. 2 Mine, Monongalia County and Marion County, West Virginia, and more particularly described in Exhibit A, attached hereto, and the said work and materials were of the nature and were furnished on the dates and in the quantities and at the price as shown in the following invoices, attached hereto as Exhibit B.

You are further notified that the undersigned has not been paid the sum of \$41,495.14, exclusive of finance charges, and that it claims a lien upon your interest in the said lots or tracts of land and upon the buildings, structures and improvements thereon, to secure the payment of said sum.

#### Filed 02/27/13 Entered 02/27/13 14:38:49 Exhibit Pg 37 of 69

## STRATA MINE SERVICES, LLC

By:

Aurie Quite

Gerry Sutton, Accounting Asst., Finance Department, Strata Mine Services, LLC

State of Ohio,

County of Belmont;

Ms. Gerry Sutton, being first duly sworn, upon her oath says that the statements in the foregoing Notice of Mechanic's Lien contained herein are true, as she verily believes.

Gerry Sutton

Accounting Assistant, Finance Department, Strata Mine Services, LLC

Taken, subscribed and sworn to before me this 2nd day of October, 2012.

My commission expires: 1/1/14 and

## Exhibit A

Please see Permit Details, attached hereto, setting forth the permit information issued to Eastern Associated Coal, LLC, formerly known as Eastern Associated Coal Corporation, and more particularly describing the Federal No. 2 Mine, in the Pittsburgh Coal Seam, Clay-Battle Managerial District, Monongalia County, West Virginia, and such mine and related facilities extending into the surface and Pittsburgh Coal Seam, Paw Paw District, Marion County, West Virginia, including Permit Details, U001983, providing the approximate latitude (39° 40'30") and longitude (80° 16'0" to 14") for the subject real property, as well as State of West Virginia Department of Natural Resources Application for Surface Effects of Underground Mining, attached hereto and incorporated herein, as well as Renewal Advertisement indicating the owners of said real property and mineral interests as well as a depiction of the area comprising Federal Mine No. 2. Permit Details

## **Permit Details**

			(1)	Perm	eit.		
PERM	ITTEE		EASTER	N ASS	OCIATED		
DEP O	FFICE		OMR				
PERM	IT ID		U001983				
ISSUE	DATE		02/02/83		······································		
EXPIR	ATION DATI		02/02/13				
FACILI	TY NAME		Federal #	2 Mine			
ORIGIN	AL ACRES	;	53		<u> </u>		
DISTUR	RBED ACRE	ES	350.0000	)			
RECLA	IMED ACR	ES					
CURRE	ENT ACRES		381.6				·
			(1)Per	mit St	atus		
OPEN/	CLOSED		0				
STATU	S		AM-A		Noving Coa	<u> </u>	
		(1)	Permit Ac				
	A(	TIVITY		E	BEGIN DA	TE	END DATE
Longwai	il - Undergro	ound		02/02/	1983		
			(72) Pern	nit Act	ivities		
OFFICE	ACRES ADDED	ACRES DELETED	MILEST			COMMENT	
				QINE	DATE		COMMENT
OMR	0	0	Revision		DATE 09/11/97	Permit	COMMENT Revised-11
	0 4.95	<u> </u>					Revised-11 al Boundary
OMR		0	Revision Incidental Boundary		09/11/97	Incident Revisior	Revised-11 al Boundary n-34 al Boundary
OMR OMR	4.95	0 0	Revision Incidental Boundary Revision Incidental Boundary		09/11/97 09/17/97	Incident Revisior Incident Revisior	Revised-11 al Boundary h-34 al Boundary h-32 al Boundary
	4.95 1	0 0 2.3	Revision Incidental Boundary Revision Incidental Boundary Revision Incidental Boundary		09/11/97 09/17/97 10/08/97	Incident Revision Incident Revision Incident Revision	Revised-11 al Boundary n-34 al Boundary n-32 al Boundary r-35 al Boundary

ttps://apps.dep.wv.gov/WebApp/\_dep/search/Permits/OMR/Permit\_details.cfm?permit\_id=U001983&d...

1/6

## I-1 Filed 02/27/13 Entered 02/27/13 14:38:49 Exhibit Pg 40 of 69

OMR	4.6	D	Boundary Revision	01/27/98	Incidental Boundary Revision-36
OMR	0	0	Renewal	02/02/98	Permit Renewed-1
OMR	4	0	Incidental Boundary Revision	04/20/98	Incidental Boundary Revision
OMR	2.75	0	Incidental Boundary Revision	04/20/98	Incidental Boundary Revision
OMR	7.35	0	Incidental Boundary Revision	09/17/98	Incidental Boundary Revision-39
OMR	4	4	Incidental Boundary Revision	11/09/98	Incidental Boundary Revision-40
OMR	0	0	Revision	11/30/98	Permit Revised-13
OMR	0	0	Revision	01/13/99	Permit Revised-15
OMR	17.6	0	Incidental Boundary Revision	02/24/99	Incidental Boundary Revision-41
OMR	4	0	Incidental Boundary Revision	04/12/99	Incidental Boundary Revision-42
OMR	0	0	Revision	06/08/99	Permit Revised-16
OMR	0	0	Permit Transfer	07/26/99	Transfer Ownership Only - Eastern Associated Coal
OMR	0	0	Revision	08/16/99	Permit Revised-14
OMR	10.25	0	Incidental Boundary Revision	09/14/99	Incidental Boundary Revision-43
OMR	0	0	Permit Transfer	09/20/99	Transfer Ownership Only - Eastern Associated Coal
OMR	0	0	Permit Transfer	09/22/99	Transfer Ownership Only - Eastern Associated Coal
OMR	4.95	0	Incidental Boundary Revision	04/17/00	Incidental Boundary Revision-44
OMR	3	0	Incidental Boundary Revision	04/18/00	Incidental Boundary Revision-45
OMR	2.75	0	Incidental Boundary Revision	11/16/00	Incidental Boundary Revision-47
OMR	2	0	Incidental Boundary Revision	11/20/00	Incidental Boundary Revision-48

ttps://apps.dep.wv.gov/WebApp/\_dep/search/Permits/OMR/Permit\_details.cfm?permit\_id=U001983&d...

2/6

# -1 Filed 02/27/13 Entered 02/27/13 14:38:49 Exhibit Pg 41 of 69

0/2/12

		•	Permit Details		
OMR	0.3	Û	Incidental Boundary Revision	12/26/00	Incidental Boundary Revision-49
OMR	0	0	Revision	01/16/01	Permit Revised-17
OMR	6	0	Incidental Boundary Revision	08/16/01	Incidental Boundary Revision-50
OMR	3	0	Incidental Boundary Revision	08/20/01	Incidental Boundary Revision-51
OMR	0.4	0	Incidental Boundary Revision	01/24/02	Incidental Boundary Revision-52
OMR	5	0	Incidental Boundary Revision	05/21/02	Incidental Boundary Revision-53
OMR	0	0	Renewal Letter	07/11/02	PRINTED RENEWAL LETTER
OMR	0	0	Revision	10/16/02	Permit Revised-18
OMR	17	0	Incidental Boundary Revision	12/26/02	Incidental Boundary Revision-55
OMR	0	0	Renewal	01/27/03	Permit Renewed-2
OMR	3	0	Incidental Boundary Revision	01/29/03	Incidental Boundary Revision-54
OMR	0	0	Revision	02/10/03	Permit Revised-19
OMR	0.15	0.15	Incidental Boundary Revision	03/04/03	Incidental Boundary Revision-60
OMR	0.75	0	incidental Boundary Revision	04/08/03	Incidental Boundary Revision-56
OMR	3	0	Incidental Boundary Revision	04/08/03	Incidental Boundary Revision-57
OMR	4	D	Incidental Boundary Revision	04/21/03	Incidental Boundary Revision-58
OMR	4.65	0	Incidental Boundary Revision		Incidental Boundary Revision-59
OMR	4.85	0	Incidental Boundary Revision		incidental Boundary Revision-61
OMR	17.59	0	Incidental Boundary Revision	11/04/03	ncidental Boundary Revision-62

ttps://apps.dep.wv.gov/WebApp/\_dep/search/Permits/OMR/Permit\_details.cfm?permit\_id=U001983&d...

0/2/12

Formit Details Incidental Incidental Boundary OMR 4.85 Ò. Boundary 01/07/04 Revision-63 Revision OMR Û 0 Revision 02/03/04 Permit Revised-20 OMR Ó Ũ Revision 08/24/04 Permit Rovised-21 Incidental Incidental Boundary OMR 9 0 Boundary 09/16/04 Revision-64 Revision OMR 0 0 Revision 06/02/05 Permit Revised - 22 Incidental Incidental Boundary OMR 8.85 0 Boundary 09/29/05 Revision Revision Incidental OMR Incidental Boundary 3.89 Q Boundary 11/23/05 Revision Revision OMR Ò 0 Revision 12/09/05 Permit Revised Incidental Incidental Boundary OMR 2.562.56 Boundary 02/22/06 Revision Revision Incidental OMR Incidental Boundary 0.33 0.76 Boundary 04/19/06 Revision Revision Incidental Incidental Boundary OMR 0 14,43 Boundary 11/09/08 Revision Revision Transfer - Eastern OMR 0 0 Permit Transfer 01/22/07 Associated Coal, Llc Incidental Incidental Boundary OMR 2.93 Ũ Boundary 01/31/07 Revision Revision Incidental Incidental Boundary 5 OMR Ö Boundary 03/01/07 Revision Revision Incidental Incidental Boundary OMR 0 8.63 Boundary 10/29/07 Revision Revision PRINTED RENEWAL 0 OMR Ũ Renewal Letter 02/01/08 LETTER PRINTED RENEWAL OMR 0 0 **Renewal** Letter 02/01/08 LETTER 0 OMR 0 Renewal 02/11/08 Permit Renewed OMR 0 D Revision 03/25/08 Permit Revised Incidental Incidental Boundary OMR 7.5 0 Boundary 06/06/08 Revision Revision Transfer Ownership Only -

ttps://apps.dep.wv.gov/WebApp/\_dep/search/Permits/OMR/Permit\_details.cfm?permit\_id=U0019838d...

0/2/12

# Filed 02/27/13 Entered 02/27/13 14:38:49 Exhibit Pg 43 of 69

OMR	10	lo	Permit Deta	nit Transfer	07/23/08	Eastern Associ	ated Coal
		ľ			01720700	Lasten rassoci	
OMR	o	0	Perr	nit Transfer	09/05/08	Transfer Owners Eastem Associ	
OMR	0.6	0.6	Bou	Incidental Boundary Revision		Incidental Boundary Revision	
OMR	o	a	Perr	Permit Transfer 10/1-		Transfer Ownership Only - Eastern Associated Coal,	
OMR	0	Ő	Revi	sion	03/12/09	Permit Revised	
OMR	10.8	0:	1 .	lental ndary sion	03/24/09	Incidental Boundary Revision	
OMR	0	0	Ren	ewal Letter	07/12/12	emailed - lpsmith@patriot	coal.com
				2) Land U:	165		
Postmi	ning Land	Use		Industrial / C	ommercial		Acres:
	ning Land			Hayland or F			Acres:
				(7) Varianc			
Permit	Variance		Acreage Li	mitation			
Permit	Variance		In-stream d	Irainage conti	10	······································	
Permit	Variance		Other (plea	ise explain in	comment f	ield)	
Permit	Variance		Stream Re	location		1	<del>, , , , , , , , , , , , , , , , , , , </del>
	Varianco		Mithin 100	feet of a stre	am		
Permit	vananue.		ANJTHIE LOO	IVUL OF CLOUD			
	Variance			feet of public	road right	of way	
Permit			Within 100				
Permit	Variance		Within 100 Within 300	feet of public	cupied dwe		
Permit Permit	Variance	1/3	Within 100 Within 300	feet of public feet of an oc County / {	cupied dwe	ling	
Permit Permit County:	Variance Variance		Within 100 Within 300	feet of public feet of an oc County / ( Quad:	cupied dwe Guad	llîng LLE	
Permit Permit County:	Variance Variance		Within 100 Within 300 (2)	feet of public feet of an oc County / ( Quad:	cupied dwe Quad BLACKSVI WADESTC	llîng LLE	
Permit Permit County: County:	Variance Variance	lia	Within 100 Within 300 (2)	feet of public feet of an oc County / ( Quad: Quad:	cupied dwe Quad BLACKSVI WADESTC	llîng LLE	
Permit Permit County: County:	Variance Variance : Mononga : Mononga CTABLE U	lia	Within 100 Within 300 (2)	feet of public feet of an oc County / ( Quad: Quad:	cupied dwe Quad BLACKSVI WADESTC & Units TYPE	llîng LLE	
Permit Permit County: County:	Variance Variance : Mononga : Mononga CTABLE U	lia	Within 100 Within 300 (2)	feet of public feet of an oc County / ( Quad: Quad:	cupied dwe Quad BLACKSVI WADESTC e Units TYPE Surfac	llîng LLE WN	
Permit Permit County: County: INSPEC	Variance Variance : Mononga : Mononga CTABLE U	lia	Within 100 Within 300 (2)	feet of public feet of an oc County / ( Quad: Quad:	cupied dwe Quad BLACKSVI WADESTC e Units TYPE Surfaç Water	lling LLE WN e Coal Mine	
Permit Permit County: County: INSPEC ENTIRE 011	Variance Variance : Mononga : Mononga CTABLE U	lia	Within 100 Within 300 (2)	feet of public feet of an oc County / ( Quad: Quad:	cupied dwe Quad BLACKSVI WADESTC e Umits TYPE Surfac Water Water	lling LLE WN e Coal Mine Outfall	
Permit Permit County: County: INSPEC ENTIRE 011 001	Variance Variance : Mononga : Mononga CTABLE U	lia	Within 100 Within 300 (2)	feet of public feet of an oc County / ( Quad: Quad:	cupied dwe Quad BLACKSVI WADESTC e Units TYPE Surfac Water Water Water	lling LLE WN e Coal Mine Outfall Outfall	

ttps://apps.dep.wv.gov/WebApp/\_dep/search/Permits/OMR/Permit\_details.cfm?permit\_id=U001983&d...

5/6

0/2/12

Permit Details

(1) Per INSPECTABLE UNIT CODE: MAGISTERIAL DIST: NEAREST POST OFFICE: LATITUDE:	ENTIRE BATTELLE BLACKSV 39° 40'30.0	ILLE	<u>Show Map</u>
INSPECTABLE UNIT CODE: MAGISTERIAL DIST:	ENTIRE BATTELLE	/ CLAY	<u>Show Map</u>
INSPECTABLE UNIT CODE:	ENTIRE		Show Map
	rmit Geogra	aphy	
018		Water Outfall	
017		Water Outfall	
013		Water Outfall	
016		Water Outfall	··
010		Water Outfall	
009		Water Outfall	
006		Water Outfall	
005		Water Outfall	
028		Water Outfall	
027		Water Outfall	
402		Water Outfall Water Outfall	
402	<u></u> ,	Water Outfall	
025		Water Outfall	
025	······	Water Outfall	
023	·····	Water Outfall	
022	<u> </u>	Water Outfall	
10		Water Outfall	
021	• • • • • • • • • • • • • • • • • • •	Water Outfall	
420		Water Outfall	
019		Water Outfail	
014		Water Outfall	· · · · ·
015		Water Outfail	
012		Water Outfall	······································
		Water Outfall	

Click here to see Inspection Details

Click here to see Violation Details

ttps://apps.dep.wv.gov/WebApp/\_dep/search/Permits/OMR/Permit\_details.cfm?permit\_id=U001983&d...

Ň

Case 12-51502 Doc 2994-1 Filed 02/27/13 Entered 02/27/13 14:38:49 Exhibit Pg 45 of 69

14 <sup>.</sup> ised 3-	81	m	S OF WEST DIES		145E
e 1 of	11 - ( ( ) = ) ( ( ) = )	- ALLA			Federal #2 Mine
	in the second	DEPARTMEN	te of west virginu T of natural re		
	RECE JAN	DATE SEPTER	MBER 16, 19		
	Application	<u>for Surface</u>	Effects of Und	derground Mi	ning
1.	Permit Applicar	nt EASTERN ASS	SOCIATED COAL C	ORPORATION	<u>(412) 288-8</u> Telephone
		KOPPERS BUI			-
		PITTSBURGH		et or Post O NSYLVANIA	
		City		State	<u> </u>
2.	b. Department		# (if any)4	563	
3.	( )Sole Proprietorsh	ip	( )Partnershi ( )Associatio	p (z n (	)Corporation )Agency
4.	Location of the	operation:			
		MONONGALIA		BATTELLE	BLACKSVILLE
		MONONGALIA County		BATTELLE ag. Dist.	BLACKSVILLE Nearest Post Of
		County	M	ag. Dist.	Nearest Post Of
5.	Coal Seam to be	County	7 M 80" 16' 00"	ag. Dist. Latitude_	Nearest Post Of
5.		County Longitude Mined: PITT	BO" 16' 00" SBURGH COAL SEA	ag. Dist. Latitude_ M	Nearest Post Of 39° 40' 30"
б.		County Longitude Mined: PITT on: () Up-	BO" 16' 00" SBURGH COAL SEA	ag. Dist. Latitude_ M	Nearest Post Of 39° 40' 30"
б.	Type of Operati	County Longitude Mined: PITT on: ()Up- n	BO" 16' 00" SBURGH COAL SEA	ag. Dist. Latitude_ M (* ) Dow	Nearest Post Of 39° 40' 30"
б.	Type of Operati Drainage Patter MIRACLE RUN	County Longitude Mined: <u>PITT</u> on: ()Up- n ream	BO" 16' 00" SBURGH COAL SEA dip Mining DUNKARD CREEK Tributary o	ag. Dist. Latitude_ MM (* ) Dow	Nearest Post Of 39° 40' 30" n-dip Mining MONONGAHELA
6. 7.	Type of Operati Drainage Patter MIRACLE RUN Receiving St	County Longitude Mined: <u>PITT</u> on: ( ) Up- n ream be Disturbed:	BO" 16' 00" SBURGH COAL SEA dip Mining DUNKARD CREEK Tributary o	ag. Dist. Latitude_ M(* ) Dow f Total B	Nearest Post Of 39° 40' 30" n-dip Mining <u>MONONGAHELA</u> Watershed ond: <u>\$53,000.00</u>
6. 7. 8.	Type of Operati Drainage Patter <u>MIRACLE RUN</u> Receiving St Total Acres to 1	County Longitude Mined: <u>PITT</u> on: ( ) Up- n ream be Disturbed: owing attachm (*)In	BO" 16' 00" SBURGH COAL SEA dip Mining DUNKARD CREEK Tributary o	ag. Dist. Latitude_ M (* ) Dow f Total B ding pages t	Nearest Post Of 39° 40' 30" n-dip Mining <u>MONONGAHELA</u> Watershed ond: <u>\$53,000.00</u>
6. 7. 8.	Type of Operati Drainage Patter MIRACLE RUN Receiving St Total Acres to I Insert the follo (*)Legal Ad.	County Longitude Mined: <u>PITT</u> on: () Up- n ream be Disturbed: owing attachm (*) In Ce	BO" 16' 00" SBURGH COAL SEA dip Mining DUNKARD CREEK Tributary o 53 ents as succeed Surance	ag. Dist. Latitude_ M (* ) Dow f Total B ding pages t	Nearest Post Of <u>39° 40' 30"</u> m-dip Mining <u>MONONGAHELA</u> <u>Watershed</u> ond: <u>\$53,000.00</u> o this form.
6. 7. 8.	Type of Operati Drainage Patter MIRACLE RUN Receiving St Total Acres to I Insert the foll ( <sup>x</sup> )Legal Ad. (Sample Copy	County Longitude Mined: <u>PITT</u> on: () Up- n ream be Disturbed: cwing attachm (*) In Ce ATTAC	BO" 16' 00" SBURGH COAL SEA dip Mining DUNKARD CREEK Tributary o 53 ents as succeen surance rtificate	ag. Dist. Latitude_ M (* ) Dow f Total B ding pages t	Nearest Post Of <u>39° 40' 30"</u> m-dip Mining <u>MONONGAHELA</u> <u>Watershed</u> ond: <u>\$53,000.00</u> o this form.

•	•			
DR-14 Revised ( page 2 o				
10.	Performance Bond	/\$10.000 Mi-i	_ <b>\</b>	
10,			n)	
	Complete Item "a"			
	a. Full Permit 8	lond :		
· ·	Total Permi	t Area <u>53</u> Acres	X \$1,000.00/AC	= <u>\$ 53,000.00</u> Required Bond
	Type of Bon	d:		
	(x)	SuretyBonding	Safeco ] Company	Bond Number
	( )	Collateral	<pre>( ) Cashiers Check ( ) Certificate of ( ) Other (Specify</pre>	# Deposit # )
	()	Escrow Account		lf Bonding
	()	Combination		
	L		Specif	y
	b. Incremental P	ermit Bond NA	A .	
	Total Permi	t Area Acres	X \$1,000.00/AC	= <u>\$    000.00</u> Required Bond
	the proposa	I map. This inc	crement number rement consists of the amount of \$	as indicated on acres
	Type of Bond	d:		
	()	Surety	• • • · · ·	•
		Surety Bonding	Company	Bond Number
	()	Collateral		
		( ) Cashiers C ( ) Certificat	heck # e of Deposit #	
	()	Escrow Account	( ) Sel	f Bonding
	()	Combination		
۲	**NOTE** Resubmit this per	this page for mit.	Specify each additional incr	ement to be bonded under
11.	Filing Fee:		\$	500.00
	( ) Cashiers Check	( <sub>X</sub> ) Certified Check	t203	• *

# Case 12-51502 Doc 2994-1 Filed 02/27/13 Entered 02/27/13 14:38:49 Exhibit Pg 47 of 69

-	12. Owner of record of the property to be mined: Name	a. <u>Surface</u> SEE AT				b. Mineral SEE ATT				
	e property to be mined: Name	SEE ATTACHMENT 4		and a second		SEE ATTACHMENT 4				
	Street	•								
	City				•					
	State									
Revised 3-8 page 3 of 1	210									

11 11

## OWNERS OF RECORD OF PROPERTY TO BE MINED

ATTACHMENT 4


Filed 02/27/13 Entered 02/27/13 14:38:49 Exhibit Pg 49 of 69

### CENERS OF RECORD OF PROPERTY TO BE MINED DR-14 FEDERAL #2

r,

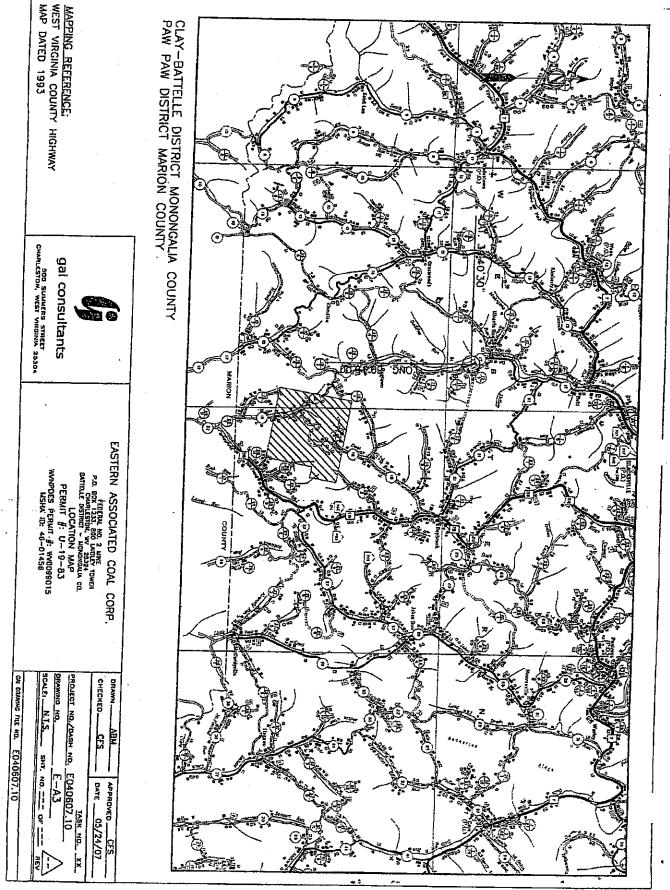
NAME	STREET	<u>CITY</u>	<u>STATE, ZIP</u>	COURTHOUSE	RECORDED AT BOOK NO.
heeling Dollar avings and Trust astern Associated pal Corp.	1315 Market St. Koppers Bldg.	Wheeling Pittsburgh	WV 26003 PA 15219	Monongalia Monongalia Monongalia	Deed Book ( Deed Book ( Deed Book 7
celing Dollar vings and Trust	1315 Market St.	Wheeling	WV 26003	Monongalia	Deed Book 6
	· · · ·		• •		
•					


# Case 12-51502 Doc 2994-1 Filed 02/27/13 Entered 02/27/13 14:38:49 Exhibit Pg 50 of 69



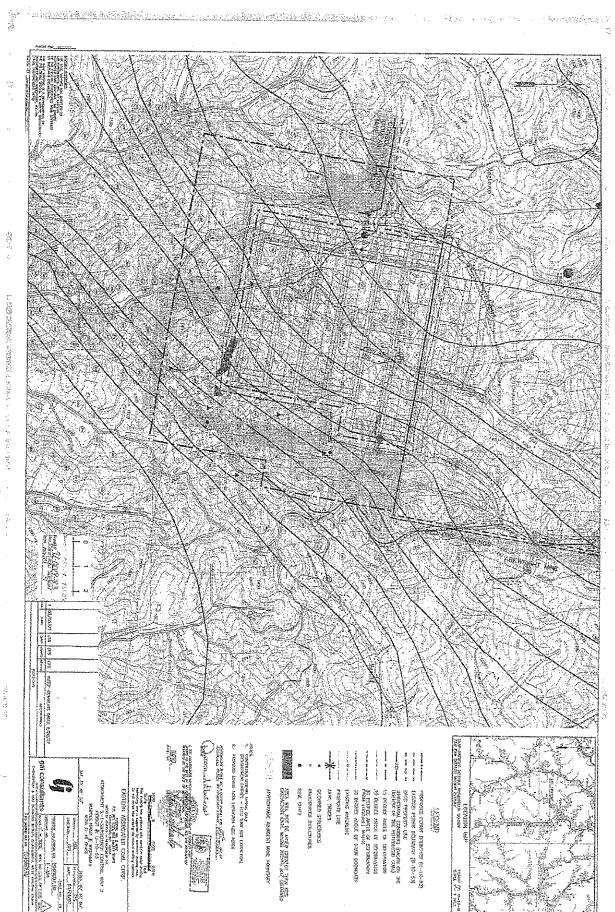
.

aetti (




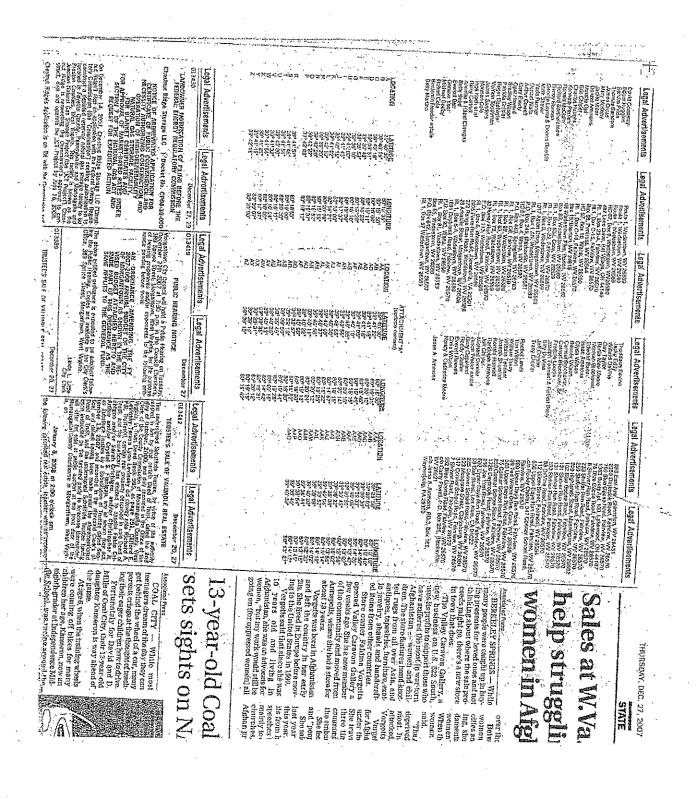


# Case 12-51502 Doc 2994-1 Filed 02/27/13 Entered 02/27/13 14:38:49 Exhibit Pg 53 of 69



#### Case 12-51502 Doc 2994-1 Filed 02/27/13 Entered 02/27/13 14:38:49 Exhibit Pg 54 of 69





#### Filed 02/27/13 Entered 02/27/13 14:38:49 Exhibit Pg 56 of 69

MR-17-AD

Revised 10/06

#### STATE OF WEST VIRGINIA DEPARTMENT OF ENVIRONMENTAL PROTECTION DIVISION OF MINING AND RECLAMATION

## RENEWAL ADVERTISEMENT

#### **INSTRUCTIONS**

This advertisement is for a renewal application for a Chapter 22A, Article 3 permit.

Ad will be published once a week for four successive weeks with six full days between publications.

Date of Publication:

)

Final Date of Publication:

#### <u>ADVERTISEMENT</u>

Notice is hereby given that <u>Eastern Associated Coal LLC, P.O. Box 1233, 202</u> <u>Laidley Tower, 500 Lee Street, Charleston, WV 25324</u> has a permit on file with the Department of Environmental Protection (DEP) for the surface mining of approximately <u>371.93</u> acres and has submitted an application to the DEP, <u>105 South Railroad Street</u>, <u>Philippi, WV 26416</u>, for renewal of Article 3 Permit Number <u>U001983</u> to <u>Deep Mine</u> in the <u>Pittsburgh</u> seam of coal.

The operation is discharging into <u>unnamed tributary of Miracle Run, unnamed</u> <u>tributary of the Right Branch of Miracle Run, Right Branch of Miracle Run,</u> <u>Building Run, Thomas Run, and Honey Run, all of Miracle Run of Dunkard Creek:</u> <u>unnamed tributary of Wise Run, unnamed tributary of Shriver Run, unnamed</u> <u>tributary of Range Run, Sugar Run, Russell Run, Range Run, and Shriver Run, all</u> <u>of the West Virginia Fork of Dunkard Creek: unnamed tributary of Shriver Run, all</u> <u>of the West Virginia Fork of Dunkard Creek: unnamed tributary of Shriver Run,</u> <u>unnamed tributary of Days Run, Shriver Run, Building Run, and Days Run of</u> <u>Dunkard Creek</u> of <u>Monongahela River</u> and is located <u>3.5</u> (miles), <u>Southwest</u> of <u>Blacksville</u> in <u>Battelle</u> District of <u>Monongalia</u> County, Longitude <u>80 ° 16 ' 14 "</u> and Latitude <u>39 ° 40 ' 30 "</u> (Coordinates from USGS Topographic Map).

#### Filed 02/27/13 Entered 02/27/13 14:38:49 Exhibit Pg 57 of 69

MR-17-AD

)

Revised 10/06 .

Surface of the area associated herewith is owned by:

NAME	ADDRESS
See Attachment "A"	

\*and the mineral associated herewith is owned by:

NAME	ADDRESS
Suncrest Resources, LLC	2550 East Stone Dr., Suite 200, Kingsport, TN 37660

Surface of the area within 100 feet of the permit area is owned by:

NAME	ADDRESS
See Attachment "B"	

\*and the mineral within 100 feet of the permit area is owned by:

NAME	ADDRESS
Suncrest Resources, LLC	2550 East Stone Dr., Suite 200, Kingsport, TN 37660
Consolidated Coal Company	P.O. Box 100, Osage, WV 26543

Written comments and/or requests for an informal conference of the permit renewal application shall identify the applicant and application number and will be received by the Permit Supervisor at the DEP address above until \_\_\_\_\_\_, or thirty (30) days from date of <u>final publication</u>. A copy of the application will be available for review until \_\_\_\_\_\_, or thirty (30) days from date of final publication in the DEP Regional Office located at the address above AND in the <u>Monongalia</u> County Clerk's Office during normal business hours.

DEP Telephone No. (304) 457-3219

Permit No. <u>U001983</u>

\*These items are to be completed only for operations involving mineral removal.

Include location map in accordance with 38-2-3.2(b)(2)

Page 2 of 3

)

)

. .

# Filed 02/27/13 Entered 02/27/13 14:38:49 Exhibit Pg 58 of 69

Correction # | Date: \\-\6- 07

### Eastern Associated Coal Corp Federal No. 2 Mine Permit Renewal U-19-83 Renewal Advertisement

## ATTACHMENT "A" (surface owners)

Eastern Associated Coal LLC	
Ike & Mippie Cook of Nemes Desta	P.O. Box 1233, Charleston, WV 25324
Ike & Minnie Cook, c/o Norman Brookov John Fox, c/o Bonnie Humberson	
Kelli Wilson	Route 1, Fairview, WV 26570
Alfred Fordyce	339 Blue Goose Road, Fairview, WV 26570
Frank E. & Rosina Toothman	Route 2, Fairview, WV 26570
Robert F. & Joyce M. Lunsford	Route 1, Box 25A, Fairview, WV 26570
Jason Shriver	Route 1, Fairview, WV 26570
Dale Gallagher	1912 Crossroads RD, Fairview, WV 26570
James and Joanna Robbins	Route 1, Fairview, WV 26570
Pichard E & lookia & Christer	Route 2, Fairview, WV 26570
Richard E. & Jackie S. Shriver Dennis Snyder	Route 1, Box 143, Fairview, WV 26570
Konnoth (Balah) Kia	Route 1, Box 80, Blacksville, WV 26521
Kenneth (Ralph) King Kent A, Leonhardt	Route 1, Fairview, WV 26570
Eduin D. & Jose O. Mishaul	616 Happy Lane, Fairmont, WV 26554
Edwin D. & Jane C. Michael Sara J. Cole	325 Baldwin Street, Morgantown, WV 26505
	Route 1, Fairview, WV 26570
Russell L. & Virginia Toothman	Route 1, Box 25A, Fairview, WV 26570
Leroy Barr	Route 2, Fairview, WV 26570
Robert Shuman Richard Shriver	Morgantown, WV 26505
Janice Stiles	Route 1, Fairview, WV 26570
Janice Sules	6510 Mason-Dixon Highway, Blacksville. WV
Dennis Snyder	26521
William Conners	P.O. Box 103, Pentress, WV 26544
	Route 1, Fairview, WV 26570
Naomi Tuttle estate, c/o Naomi Lemley Brian, William & Kenneth Jr. Nicholson	Route 7, Box 130, Fairmont, WV 26554
Mary E. McClure	P.O. Box 1, Normalville, PA 15469
Gale Freeland	Wana, WV 26590
Bonnie Hostutler, Jackie Wilson, Larry	Wana, WV 26590
Wilson & Sharon Lemley	c/o Sharon Lemley, 2155 Mason Dixon
John Statler	I DIGIWAV, CORE, WV 26541-7211
Howard Shriver	Route1, Wadestown, WV 26589
John Wise	70 Wise Run Road, Wadestown, WV 26590
Donald White	Box 8, Wana, WV 26590
	9050 Mason Dixon Highway, Wadestown, WV 26589
Jesse Howard	Route 1, Box C-34, Fairview, WV 26570
Stella Tennant	HC 67, Box 24, Wadestown, WV 26570
Chester DeBerry	Route 1, Box 70, Fairview, WV 26570
Consolidated Natural Gas	Union National Center West, P.O. Box 2868,
	Clarksburg, WV 26302-2868
Douglas Sanders	HC 67, Box 4, Wadestown, WV 26589
David Sago	HC 67, Box 6, Wadestown, WV 26589
James Stiles	Route 1, Box C16, Fairview, WV 26570
Clyde Cottrell	c/o Hampton Cottrell, HC 67, Box 19, Wana,
	WV 26590
Gary Conner	Rt. 2, Box 40, Fairview, WV 26570
Clark Stiles	605 Lakeview Drive, Parkersburg, WV 26101
Donzel Walls	P.O. Box 245, Blacksville, WV 26521
	1.0. DOX 240, DIAUXSVIIIE, VVV 20021

Filed 02/27/13 Entered 02/27/13 14:38:49 Exhibit Pg 59 of 69

ż

Advint Cowall         HC 67, Box 4, Wadestown, WV 2659           Mary Loovell         HC 67, Wadestown, WV 2659           Miloniss Valies         HC 67, Wadestown, WV 2659           Mary Loovell         HC 67, Wadestown, WV 2659           Mary Loovell         HC 67, Wadestown, WV 2659           Mark Clan         HS Davine Koad, Fairview, WV 2659           Mark Clan         HS Davine Koad, Fairview, WV 2659           Mark Clan         HS Davine Koad, Fairview, WV 2650           Mark Clan         HS Davine Koad, Fairview, WV 2650           Miller K Robeit Benny         HS Davine Koad, Fairview, WV 2650           Miller K Robeit Benny         HS Davine Koad, Fairview, WV 2650           Miller K Robeit Benny         HS Davine Koad, Fairview, WV 2650           Miller K Robeit Benny         HS Davine Koad, Fairview, WV 2650           Miller K Robeit Benny         HS Davine Koad, Fairview, WV 2650           Mark Glan         HS Davine Koad, Fairview, WV 2650           Miller K Robeit Benny         HS Davine Koad, Fairview, WV 26570           Miller K Robeit Benny         HS Davine Koad, Fairview, WV 26570           Mark Kolain         HS Davine Koad, Fairview, WV 26570           Mark Kolain         HS Davine Koad, Fairview, WV 26570           Miller Borokovet         Shinviet Hun Road, Fairview, WV 26570		
Mary Lou Bernes Sanders         170 South Main Street, Nanos Kost, Kost, Nanos Kost, Kost, Telview, Wuy 26570           Mark Gray         K.R. J. Box G., Kada Kani, Kuy 26570           Mark Gray         K.R. J. Box K., Wadestown, Wuy 26570           Mark Gray         K.R. J. Box K. J. Wadestown, Wuy 26570           Mark Gray         K.R. J. Box K. J. Madestown, Wuy 26570           Mark Gray         K.R. J. Box K. J. Wadestown, Wuy 26570           Mark Gray         K.R. J. Box K. J. Wadestown, Wuy 26570           Mark Gray         K.R. J. Box K. J. Wadestown, Wuy 26570           Mark Gray         K.R. J. Box K. J. Wadestown, Wuy 26570           Mark Gray         K.R. J. Box K. J. Wadestown, Wuy 26570           Mark Moore         195 Shinek Kun Road, Fairview, WUY 26570           Mark Moore         195 Shinek Kun Road, Fairview, WUY 26570           Mark Gray         K.R. J. Box K. J. Wadestown, WUY 26570           Mark Gray         K.R. J. Box K. J. Wadestown, WUY 26570           Mark Gray         K.R. J. Box K. J. Wadestown, WUY	56155	
Emmi Allolomew         HC 87, Wadestown, WV 26539           Michael Sanders         HC 87, Wadestown, WV 26530           Michael Sanders         HS 1, Box 62, Allores, WV 26530           Mark Allonge         1978 Devlore Road, Fairview, WV 26530           Dorgah Trader         1978 Devlore Road, Fairview, WV 26530           Mark Gray         Madestown, WV 26530           Dorgah Trader         1978 Devlore Road, Fairview, WV 26530           Mark Gray         1988 Devlore Road, Fairview, WV 26530           Coston Tropenties         1978 Devlore Road, Fairview, WV 26530           Mark Gray         1978 Devlore Road, Fairview, WV 26530           Dorgah Trader         1393 Devlore Road, Fairview, WV 26530           Mark Gray         1179 Devec Road, Fairview, WV 26530           Mark Gray         1183 Devlore Road, Fairview, WV 26570           Dorgah Trader         1393 Devlore Road, Fairview, WV 26570           Mark Moore         1778 Dis 600 Set Road Fairview, WV 26500	770 South Main Street, New Martinsville, WV	Mary Lou Berane & Panne Jarrett
Walkingen       HC 67, Wadestown, WV 26599         Witchard Brand       HC 67, Wadestown, WV 26590         Warnors Wald       HC 67, Wadestown, WV 26590         Warnors Wald       HC 66, Wadestown, WV 26590         Warnors Wald       HC 1600 Set Madestown, WV 26500         Warnors Ward       HC 1600 Set Madestown, WV 26500         Warnors Ward       HC 1600 Set Madestown, WV 26500         Ward Korne       Set Muster Kun Road Fairvew, WV 26500         Uorman Houling       HC 1600 Set Madestown, WV 26500         Ward Korne       Set Muster Kun Road Fairvew, WV 26500         Ward Korne       Set Muster Kun Road Fairvew, WV 26500         Ward Korne       HC 1600 Set Madestown, WV 26500         Ward Moore       1750 Set Muster Kun Road	1984 Daybrook Koad, Fairview, WV 26570	
Elorence         1978 Device Kood, Fairview, WV 26570           Filthraid Baindonnew         Rt, 1, Box GS, Wadestown, WV 26570           Dinning Konge         RS Device Kood, Fairview, WV 26570           Douged Howard         RS Device Kood, Fairview, WV 26570           Douged Cany Copeal Bain         RS Device Kood, Fairview, WV 26570           Douged Rewet         RS Device Kood, Fairview, WV 26570           Mark Griav         RS Device Kood, Fairview, WV 26570           Douged Rewet         RS Device Kood, Fairview, WV 26570           Mark Mociain         RS Device Kood, Fairview, WV 26570           Douged Cany, Wadestown, WV 26570         S6570           Douged Reinker         RS Device Kood, Fairview, WV 26570           Mark Mociain         RS Device Kood, Fairview, WV 26570           Mark Mociain         RS Device Kood, Fairview, WV 26570           Mark Mociain         RS Roberd Read, Fairview, WV 26570           Mark Mociain         RS Addestown, WV 26570           Mark Mociain         RS Markes Kun Road Fairview, WV 26570           Mark Mociain         RS Device Kood, Fairview, WV 26570 <td< td=""><td>1980 Daybrook Road, Fairview, WV 26570</td><td></td></td<>	1980 Daybrook Road, Fairview, WV 26570	
Informas         Informas         Standers         HC 6K, Wadeslown, WV 26530           Pinder         Rt, 1, Box CG, Fairview, WV 26530           Mark Gray         Rt, 1, Box CG, Fairview, WV 26530           Mark Gray         Rt, 1, Box CG, Fairview, WV 26530           Douglais Lanceatie         131 Shriver Run Fairview, WV 26530           Mark Gray         Rt, 1, Box CG, Fairview, WV 26530           Douglais Lanceatie         751 Shriver Run Road, Fairview, WV 26530           Douglais Lanceatie         751 Shriver Run Road, Fairview, WV 26530           Mark Gray         Rt, 1, Box CG, Fairview, WV 26530           Mark Gray         Rt, 1, Box CG, Fairview, WV 26530           Douglais Lanceatie         131 Shriver Run Road, Fairview, WV 26570           Conton Propertide         751 Shriver Run Road, Fairview, WV 26570           Mark Gray         NV 26650           Conton Propertide         751 Shriver Run Road, Fairview, WV 26570           Mark Gray         NV 26650           Cannel Brookover, Ir         751 Shriver Run Road, Fairview, WV 26570           Mark Gray         NV 26650           Conton Propertide         751 Shriver Run Road, Fairview, WV 26570           Mark Gray         NV 26650           Mark Gray         NV 26650           Mark Gray         NV 26650     <	1978 Daybrook Road, Fairview, WV 26570	
Pictorias Sanders       HC 67, Wadesiown, WV 2650         Pictoriad Barindomew       Rt, 1, Box 65, Wadesiown, WV 2650         Mark Gray       Pictoriad Sanders         Mark Gray       Pictoriad Fairview, WV 26530         Mark Gray       Pictoria Bunnet         Piconia Banders       Pictoria Bunnet         Pooridon Florina       Pilue Goose Road, Fairview, WV 26570         Mark McClain       Pilue Mcose Road, Fairview, WV 26570         Mark McClain       Pilue Mcose Road, Fairview, WV 26570         Mark Gray       Pilue MV 266570         Mark Mcorope       Pilue Mcose Road, Fairview	122 Conner School Road, Fairview, WV 26570	
Totomas Sanders       HC 67, Wadestown, WV 26539         Richard Bartholomew       Rt. 1, Box 5-A, Wadestown, WV 26539         Richard Bartholomew       Rt. 1, Box 5-A, Wadestown, WV 26539         Donzel Amoritis       Rev C.6, Wadestown, WV 26539         Donzel Amoritis       Rt. 1, Box 5-A, Wadestown, WV 26539         Richard Bartholomew       Rt. 1, Box 5-A, Wadestown, WV 26539         Donge Koon etait       Rt. 1, Box 5-A, Wadestown, WV 26539         Richard Bartholome       Rt. 1, Box 5-A, Wadestown, WV 26539         Many Jane Wooden       Rt. 1, Box 5-A, Wadestown, WV 26539         Many Jane Wooden       Rt. 1, Box 6-A, Wadestown, WV 26530         Many Jane Wooden       Rt. 1, Box 6-A, Wadestown, WV 26530         Many Jane Wooden       Rt. 1, Box 6-A, Wadestown, WV 26530         Many Jane Wooden       Rt. 1, Box 6-A, Wadestown, WV 26530         Many Jane Wooden       Rt. 1, Box 6-A, Wadestown, WV 26530         Many Jane Wooden       Rt. 1, Box 6-A, Wadestown, WV 26530         Many Jane Wooden       Rt. 1, Box 71, Wadestown, WV 26530         Many Jane Wooden       Rt. 1, Box 71, Wadestown, WV 265570         William	526 Musgrave Street, Clarksburg, WV 26301	
Mark Gray     Rt. 1, Box GS, Painview, WV 26539       Rt. 1, Box GS, CG, Fainview, WV 26539       Rt. 1, Box GS, Roadestown, WV 26539       Rt. 1, Box GS, Roadestown, WV 26539       Rt. 1, Box GS, Road Fainview, WV 26530       Nillion Bovore, Jr.       Rt. 1, Box GS, Road Fainview, WV 26530       Nillion Bovore, Jr.       Rt. 1, Box GS, Road Fainview, WV 26530       Nillion Bovore, Jr.       Rt. 1, Box GS, Road Fainview, WV 26530       Nillion Bovore, Jr.       Rt. 1, Box GS, Road Fainview, WV 26530       Nillion Bovore, Jr.       Rt. 1, Box GS, Road Fainview, WV 26530       Nillion Bovore, Jr.       Rt. 1, Box GS, Road Fainview, WV 26530       Nillion Bovore, Jr.       Rtenet Ram       Rtenet Ram       Roburd Reaction       Rtenet Ram	126 Conner School Road, Fairview, WV 26570	
Mark Garders       HC 67, Wadestown, WY 26539         Wichard Bartholomew       Rt. 1, Box 65, Core, WY 26530         Joseph Tennant       26570         Vallood DeVine       777.Blue Ocose Road, Fainview, WV 26570         Vallood DeVine       77.51140         Kevin Roadestown, WV 26570         Vallood DeVine       77.51140         Kevin Roadestown, WV 26570         Vallood DeVine       77.51140         Kevin Roadestown, WV 26570         Vallood DeVine       73.0005         Kevin Roadestown, WV 26570         Vallood DeVine       73.0005         Kevin Roadestown, WV 26570         Vallood Cose Roade Fainview, WV 26570         Val	R.R. 4, Box 162, Ligonier, PA 15658	
Thomas Sanders       HC 67, Wadestown, WV 26539         Richard Barlholomew       Rt. 1, Box 55, Core, WV 26539         Richard Barlholomew       Rt. 1, Box 55, Core, WV 26539         Donzal Ammons       Rt. 1, Box 55, Core, WV 26570         Donzal Ammons       Rt. 1, Box 55, Core, WV 26539         Mary Jane Woodruft       Rt. 1, Box 55, Core, WV 26530         Mary Jane Woodruft       Rt. 1, Box 55, Wadestown, WV 26570         Mary Jane Woodruft       Rt. 1, Box 55, Wadestown, WV 26570         Mary Jane Woodruft       Rt. 1, Box 55, Wadestown, WV 26570         Mary Jane Woodruft       Rt. 1, Box 65, Wadestown, WV 26570         Mary Jane Woodruft       Rt. 1, Box 65, Wadestown, WV 26570         Mary Jane Woodruft       Rt. 1, Box 65, Wadestown, WV 26570         Mary Jane Woodruft       Rt. 1, Box 65, Wadestown, WV 26570         Mary Jane Woodruft       Rt. 1, Box 65, WW 26559         Mary Jane Woodruft       Rt. 1, Box 67, Wadestown, WV 26570         Mary Jane Woodruft       Rt. 1, Box 67, Wadestown, WV 26570         Mary Jane Woodruft       Rt. 1, Box 67, Wadestown, WV 26570         Mary Jane Woodruft       Rt. 1, Box 67, Wadestown, WV 26570         Mary Moore       137 Shriver Run Run Road Fairview, WV 26570         Mary Moore       133 Blue Goose Road Fairview, WV 26570         Moreite	0/997	
Thomas Sanders       P.C. Box 813, Creanly WV 26534         Donzel Ammons       Rt. 1, Box 551, Creanly WV 26570         Berth Baird       135, Blue Goose Road, Fairview, WV 26570         Cannel Bronkover, Jr.       135, Blue Goose Road, Fairview, WV 26570         Mary Vane Woore       135, Blue Goose Road, Fairview, WV 26570         Cannel Bronkover, Jr.       135, Blue Goose Road, Fairview, WV 26570         Villoan Bronkover, Jr.       135, Blue Goose Road, Fairview, WV 26570         Villoan Bronkover, Jr.       135, Blue Goose Road, Fairview, WV 26570         William Spears       77, Blue Goose Road, Fairview, WV 26570         William Bronkover, Jr.       135, Blue Goose Road, Fairview, WV 26570         Villoan Bronkover, Jr.       135, Blue Goose Road, Fairview, WV 26570         Villoan Bronkover, Jr.       135, Blue Goose Road, Fairview, WV 26570         William Spears       135, Blue Goose Road, Fairview, WV 26570         William Spears       135, Blue Goose Road, Fairview, WV 26570         William Spears       135, Blue Goose Road, Fairview, WV 26570         William Spears       135, Blue Goose Road, Fairview, WV 26570         William Spears       135, Blue Goose Road, Fairview, WV 26570         William Spears       145, Blow 71, Wa Seestown, WV 26570         William Spears       145, Blow 71, Wa Seestown, WV 26570 <t< td=""><td>540 Upper Days Run Road, Fairview, WV</td><td></td></t<>	540 Upper Days Run Road, Fairview, WV	
Thomas Sanders       HC 67, Wadestown, WV 26570         Richard Barlhobmew       Rt. 1, Box 53, Core, WV 26570         Richard Barlhobmew       Rt. 1, Box 54, Wadestown, WV 26570         Bernie Wilson       700 Name         Mary Jane Woodruff       Rt. 1, Box 55, Madestown, WV 26570         Mary Jane Woodruff       753 Blue Goose Road, Fairview, WV 26570         Wilford DeVine       754 Upper Days Run Road, Fairview, WV 26570         Mary Jane Woodruff       757 Blue Goose Road, Fairview, WV 26570         Mary Jane Woodruff       777 Blue Goose Road, Fairview, WV 26570         Mary Jane       733 Blue Goose Road, Fairview, WV 26570         Mary Jane Woodruff       777 Blue Goose Road, Fairview, WV 26570         Mary Jane Woodruff       777 Blue Goose Road, Fairview, WV 26570         Mary Jane Woodruff       777 Blue Goose Road, Fairview, WV 26570         Mary Jane Woodruff       777 Blue Goose Road, Fairview, WV 26570         Mary Ander Kourge Goose Road, Fairview, WV 26570       26071         Milliam Spears       777 Blue Goose Road, WV 26570         Mary Ander Kourge Goose Road, Fairview, WV 26570       26071         Mark Moole       777 Blue Goose Road, Fairview, WV 26570         Mark Moole       777 Blue Goose Road, Fairview, WV 26570         Mark Moole       777 Blue Goose Road, Fairview, WV 26570	P.O. Box 813, Granville, WV 26534	
Hittigen       Rt. 1, Box GJ, Fairview, WV 26539         Roy Chisler       Rt. 1, Box GJ, Core, WV 26539         Roy Chisler       Rt. 1, Box GJ, Core, WV 26539         Roy Chisler       Rt. 1, Box GJ, Core, WV 26539         Roy Chisler       Rt. 1, Box GJ, Core, WV 26539         Roy Chisler       Rt. 1, Box GJ, Core, WV 26539         Roy Chisler       Rt. 1, Box GJ, Roy WV 26570         Roy Chisler       Rt. 1, Box GJ, Rui Road, Fairview, WV 26570         Robeit Myers       Rt. 1, Box GJ, Rui Road, Fairview, WV 26570         Robeit Bar       Rt. 1, Box GJ, Rui Road, Fairview, WV 26570         Mainy Jane Woodre       17, Wadestown, WV 26570         Robeit Bar       135 Shriver Run Road, Fairview, WV 26570         Robeit Bar       135 Shriver Run Road, Fairview, WV 26570         Mainy Jane Woodre       17, Wadestown, WV 26570         Robeit Bar       135 Shriver Run Road, Fairview, WV 26570         Robeit Bar       135 Shriver Run Road, Fairview, WV 26570         Mainy Jane Woodre       17, Street Run Road, Fairview, WV 26570         Robeit Bar       135 Shriver Run Road, Fairview, WV 26570         Robeit Bran       135 Shriver Run Road, Fairview, WV 26570         Robeit Bran       135 Shriver Run Road, Fairview, WV 26570         Robeit Bran       135 Shriver Run Road, Fairview, WV 2657	88 DeVine Road, Fairview, WV 26570	
Roy Chicles       HC 67, Wadestown, WV 26569         Roy Chicles       HC 67, Wadestown, WV 26570         Roy Chicles       R1, 1, Box 65, C5, Fairview, WV 26570         Donzel Ammons       Ra, 1, Box 65, Wadestown, WV 26570         Beity Baird       Roy Chicles         Maxuel       Rain Broww, WV 26570         Donzel Ammons       Row C5, Fairview, WV 26570         Donzel Ammons       Rain Rule Row Row, WV 26570         Donzel Ammons       Rain Rule Row, WV 26570         Donzel Ammons       Ri, 1, Box 5-A, Wadestown, WV 26570         Roopert Myers       Ri, 1, Box 5-A, Wadestown, WV 26570         Maxuel       Right Rain         Milliam Steek       Ri 1, Box 5-A, Wadestown, WV 26570         Waster       Ri 1, Box 5-A, Wadestown, WV 26570         William Steek       Ri 1, Box 5-A, Wadestown, WV 26570         William Steek       NV 26570         Makt Moore       Sto 70, Box 55, Road F	0/997	
Thomas Sandars       HC 61, Wadestown, WV 26589         Richard Barfholomew       Rt. 1, Box 63J, Core, WV 26589         Roy Chisle       Rt. 1, Box 63J, Core, WV 26589         Donzel Ammons       Rt. 1, Box 63J, Core, WV 26589         Donzel Ammons       Rt. 1, Box 63J, Core, WV 26589         Donzel Ammons       Rt. 1, Box 63J, Core, WV 26589         Donzel Ammons       Rt. 1, Box 63J, Core, WV 26589         Donzel Ammons       Rt. 1, Box 56, Mudestown, WV 26589         Mair Vaine Kold       Rt. 1, Box 56, Mudestown, WV 26589         Mair Vaine Koupe       601 Main Street Four Road, Fairview, WV 26589         Mair Vaine Koupe       753 Blue Goose Road, Fairview, WV 26589         Mair Vaine Koupe       753 Blue Goose Road, Fairview, WV 26570         Ceinge Layne & Donna Camble       755 Rinver Run Road, Fairview, WV 26570         Mair Jane Brookover, Jr.       753 Blue Goose Road, Fairview, WV 26570         Mair Janner       Pt. 1, Box 56, Riggers, MY 26570         Volman Brookover, Jr.       755 Shriver Run Road, Fairview, WV 26570         Mair Jane Brookover, Jr.       755 Shriver Run Road, Fairview, WV 26570         Morman Brookover, Jr.       755 Shriver Run Road, Fairview, WV 26570         Mair Moclain       753 Blue Goose Road, Fairview, WV 26570         Mair Jennar       755 Shriver Run Road, Fairview, WV 26570 </td <td>YW, Weivis Run Road, Fairview, WV</td> <td>semedoru uopioo</td>	YW, Weivis Run Road, Fairview, WV	semedoru uopioo
Thomas Sanders       HC 61, Wadestown, WV 26589         Richard Barholomew       Rt. 1, Box 62, Core, WV 26589         Richard Barholomew       Rt. 1, Box 65, Vanestown, WV 26589         Donzel Ammons       Rt. 1, Box 65, Vanestown, WV 26589         Bedry Baird       Rt. 1, Box 65, Wadestown, WV 26589         Many Jane Woolung       Rt. 1, Box 65, Wadestown, WV 26589         Donzel Ammons       Rt. 1, Box 65, Wadestown, WV 26589         Many Jane Woolung       Rt. 1, Box 65, Wadestown, WV 26589         Many Jane Woolung       Rt. 1, Box 65, Wadestown, WV 26589         Many Jane Woolung       Rt. 1, Box 65, Wadestown, WV 26589         Many Jane Woolung       Rt. 1, Box 65, Wadestown, WV 26589         Many Jane Woolung       Rt. 1, Box 65, Wadestown, WV 26589         Many Jane Woolung       Rt. 1, Box 65, Wadestown, WV 26589         Many Jane Woolung       Rt. 1, Box 65, Wadestown, WV 26589         Many Jane Woolung       Rt. 1, Box 65, Wadestown, WV 26589         Mark McClain       Stan Run Road, Fairview, WV 26589         Many Jane Woole       75 Shriver Run Road, Fairview, WV 26570         Mark McClain       Stan Run Road, Fairview, WV 26570         Milliam & Patricia Bunnet       P.O. Box 55, Wadestown, WV 26570         Milliam Spears       NY 26570         Mark McClain       Stan Ru	102 Blue Goose Road, Fairview, WV 26570	
Thomas Sanders       HC 6f, Wu Xe539         Richard Bairhobmew       Rt, 1, Box GJ, Core, WV Xe539         Richard Bairhobmew       Rt, 1, Box GJ, Core, WV Xe539         Bethy Baird       Rt, 1, Box GS, Fairview, WV Xe530         Donzel Ammons       Rouchew         Donzel Ammons       Rouchew, WV Xe530         Bethy Baird       Rt, 1, Box GS, Fairview, WV Xe530         Mary Jane Woodurf       Rt, 1, Box GS, Fairview, WV Xe530         Mary Jane Woodurf       Rt, 1, Box GS, Fairview, WV Xe530         Mary Jane Woodurf       Rt, 1, Box GS, Fairview, WV 26539         Mary Jane Woodurf       Rt, 1, Box GS, Fairview, WV 26530         Mary Jane Woodurf       Rt, 1, Box GS, Wadestown, WV 26530         Mary Jane Woodurf       Rt, 1, Box GS, Wadestown, WV 26530         Mary Jane Woodurf       Rt, 1, Box GS, Wadestown, WV 26530         Mary Jane Woodurf       Rt, 1, Box GS, Wadestown, WV 26530         Mary Jane Woodurf       Rt, 1, Box GS, Wadestown, WV 26530         Mary Jane Woodurf       Rt, 1, Box GS, Wadestown, WV 26530         Mark MCClain       Rt, 1, Box GS, Wadestown, WV 26530         Mark MCClain       Rt, 1, Box GS, Wadestown, WV 26530         Mark Moore       Street Kun Road, Fairview, WV 26530         Mark Moore       Street Kun Road, Fairview, WV 26570	14/6 Laybrook Road, Fairview, WV 26570	
Thomas Sanders       HC 61, Wadestown, WY 26530         Richard Bairholomew       Rt. 1, Box G5, Fairview, WY 26530         Richard Bairholomew       Rt. 1, Box G5, Fairview, WY 26530         Bethy Baird       Rt. 1, Box G5, Fairview, WV 26530         Donzel Ammons       Sanders         Mair Jane Woodunf       Rt. 1, Box G5, Fairview, WV 26530         Mair Jane Woodunf       Rt. 1, Box G5, Fairview, WV 26530         Mair Jane Woodunf       Rt. 1, Box G5, Fairview, WV 26530         Mair Jane Woode       1749 Jakes fun Road, Fairview, WV 26530         Mair Jane Woode       177 Blue Goose Road, Fairview, WV 26530         William & Parincia Bunner       755 Ninker Run Road, Fairview, WV 26570         William & Faincia Bunner       755 Shriner Run Road, Fairview, WV 26570         William & Faincia MV 26530       1749 Jakes Run Road, Fairview, WV 26570         William & Forek E Danna Camble       67 Shriner Run Road, Fairview, WV 26530         Morrain Brookover       177 Blue Goose Road, Fairview, WV 26530         Morrain Brookover       75 Shriner Run Road, Fairview, WV 26570         William & Forek E Shrine, WV 26570       26014         Mark Anne       177 Blue Goose Road, Fairview, WV 26570         Morrain Brookover       75 Shriner Run Road, Fairview, WV 26570         Warrain Brookover       75 Shriner Run Road, Fairview,	220/ Daybrook Road, Fairview, WV 26570	
Thomas Sanders       HC 67, Wadestown, WY 2659         Richard Bartholomew       HC 67, Wadestown, WY 2659         Roy Chisler       Richard Bartholomew         Robact Name       Ri. 1, Box 63J, Core, WV 26589         Betty Baird       Ri. 1, Box 65, Fainzew, WV 26589         Mairy Jane Woodruft       Ri. 1, Box 65, Madestown, WV 26589         Matrone       Ri. 1, Box 65, Madestown, WV 26589         Matrone       Ri. 1, Box 65, Wadestown, WV 26589         Matrone       Ri. 1, Box 65, Madestown, WV 26570         Moman Brookover       Ri. 1, Box 65, Madestown, WV 26570         Moman Brookover	131 Shriver Run Road, Fairview, WV 26570	
Thomas SandersHC 67, Wadestown, WY 26539Richard BartholomewRt. 1, Box 63J, Core, WY 26589Roy ChislerRt. 1, Box 65-A, Wadestown, WY 26589Donzel AmmonsRt. 1, Box 66-A, Wadestown, WY 26570Donzel AmmonsRt. 1, Box 66-A, Wadestown, WY 26589Maty Jane WoodruffRt. 1, Box 66-A, Wadestown, WY 26570Maty Jane WoodruffRt. 1, Box 66-A, Wadestown, WY 26570Maty Jane WoodruffRt. 1, Box 66-A, Wadestown, WY 26570Maty Jane WoodruffRt. 1, Box 67, Wadestown, WY 26570Maty Jane WoodruffRt. 1, Box 66-A, Wadestown, WY 26570Maty Jane WoodruffRt. 1, Box 67, Wadestown, WY 26570Maty Jane WoodruffRt. 1, Box 66-A, Wadestown, WY 26570Maty Jane WoodruffRt. 1, Box 66-A, Wadestown, WY 26570Morran Toothman33 Honey Run Road, Fairview, WY 26570Morran ToothmanRt. 1, Box 67, Wadestown, WY 26570Morran ToothmanSt. 1, Box 71, Wadestown, WY 26570Morran Borokovere	P.O. Box 55, Riggers, AR 72413	
Thomas Sanders       HC 67, Wadestown, WY 26539         Richard Bartholomew       Rt. 1, Box 631, Core, WV 26539         Robert Monons       Richard Bartholomew         Donzel Ammons       Rt. 1, Box 631, Core, WV 26539         Berty Baird       Richard Bartholomew         Mary Jan       Rt. 1, Box 631, Core, WV 26539         Donzel Ammons       Rt. 1, Box 554, Wadestown, WV 26539         Donzel Ammons       Rt. 1, Box 554, Wadestown, WV 26539         Mary Jan       Rt. 1, Box 564, Wadestown, WV 26539         Mary Jane       Rt. 1, Box 564, Wadestown, WV 26539         Mary Jane       Rt. 1, Box 564, Wadestown, WV 26539         Mary Jane Woodruff       Rt. 1, Box 564, Wadestown, WV 26539         Mary Jane Woodruff       Rt. 1, Box 564, Wadestown, WV 26530         Mary Jane Woodruff       Rt. 1, Box 564, Wadestown, WV 26530         Mary Jane Woodruff       Rt. 1, Box 564, Wadestown, WV 26530         Mary Jane Woodruff       Rt. 1, Box 564, Wadestown, WV 26550         Mary Jane Woodruff       Rt. 1, Box 564, Madestown, WV 26530         Mary Jane Woodruff       Rt. 1, Box 564, Madestown, WV 26570         Mary Jane Woodruff       Rt. 1, Box 564, Wadestown, WV 26570         Mary Jane Koolpe       67 Shriver, WU 26550         Mary Jane Koolpe       67 Shriver, WU 26570	88 Devine Koad, Fairview, WV 26570	
Thomas SandersHC 67, Wadestown, WY 26589Richard BartholomewRt. 1, Box 63J, Core, WV 26589Roy ChislerRt. 1, Box C5, Fairview, WV 26589Donzel AmmonsRt. 1, Box C5, Fairview, WV 26589Donzel AmmonsRt. 1, Box C5, Madestown, WV 26589Mary Jane WoodruftRt. 1, Box C6, Wadestown, WV 26589Mary Jane WoodruftRt. 1, Box C6, Wadestown, WV 26589Mary Jane WoodruftRt. 1, Box C5, Wadestown, WV 26589Mary Jane WoodruftRt. 1, Box C5, Wadestown, WV 26589Mary Jane WoodruftRt. 1, Box C6, Wadestown, WV 26589Mormain BrookoverRt. 1, Box C6, Wadestown, WV 26589Mormain BrookoverRt. 1, Box C6, Wadestown, WV 26589Milliam SpearRt. 1, Box C6, Wadestown, WV 26589Mormain BrookoverS Shriver Run, Road, Fairview, WV 26589Mormain BrookoverS Shriver Run, Road, Fairview, WV 26589Mormain BrookoverS Shriver Run, Road, Fairview, WV 26570Mary Jane WoodriftRt. 1, Box C6, Wadestown, WV 26589Mormain BrookoverS Shriver Run, Road, Fairview, WV 26589Mormain BrookoverS Shriver Run, Road, Fairview, WV 26570Milliam SpearRt. 1, Box C6, Wadestown, WV 26570Mormain BrookoverS Shriver Run, Road, Fairview, WV 26570Mormain BrookoverS Shriver Run, Road, Fairview, WV 26570Mormain BrookoverS Shriver Run, Road, Fairview, WV 26570 <td>/ Shriver Kun Road, Fairview, WV 26570</td> <td></td>	/ Shriver Kun Road, Fairview, WV 26570	
Thomas SandersHC 67, Wadestown, WV 26589Thomas SandersHC 67, Wadestown, WV 26589Roy ChislerRt. 1, Box 63J, Core, WV 26589Roy ChislerRt. 1, Box 5-A, Wadestown, WV 26589Donzel AmmonsRt. 1, Box 5-A, Wadestown, WV 26589Roy ChislerRt. 1, Box 5-A, Wadestown, WV 26589Donzel AmmonsRt. 1, Box 5-A, Wadestown, WV 26589Mary Jane WolfersRt. 1, Box 5-A, Wadestown, WV 26589Mary Jane WolfersRt. 1, Box 5-A, Wadestown, WV 26589Mary Jane WoodentRt. 1, Box 5-A, Wadestown, WV 26589Mary Jane WoodentRt. 1, Box 5-A, Wadestown, WV 26589Mary Jane WoodentRt. 1, Box 5-A, Wadestown, WV 26589William SpairsRt. 1, Box 6-A, Wadestown, WV 26589William SpairsRt. 1, Box 6-A, Wadestown, WV 26589William SpairsRt. 1, Box 6-A, Wadestown, WV 26589William SpearsRt. 1, Box 6-A, Wadestown, WV 26570William SpearsRt. 1, Box 6-A, Wadestown, WV 26589William SpearsRt. 1, Box 6-A, Wadestown, WV 26570William SpearsRt. 1, Box 6-A, Wadestown, WV 26570<	111 Blue Goose Road, Fairview, WV 26570	
Thomas SandersHC 67, Wadestown, WV 26589Richard BaitholomewRt. 1, Box 63J, Core, WV 26589Richard BaitholomewRt. 1, Box 53J, Core, WV 26589Donzel AmmonsRt. 1, Box 55, Kore, WV 26589Donzel AmmonsRt. 1, Box 55, Koress, WV 26589Donzel AmmonsRt. 1, Box 56, Koress, WV 26589Mairy Jane WoodunftRt. 1, Box 56, Koress, WV 26589Mairy Jane WoodunftRt. 1, Box 56, Koress, WV 26589Mairy Jane WoodunftRt. 1, Box 56, Woadestown, WV 26570William SpearsRt. 1, Box 56, Woadestown, WV 26570William SpearsRt. 1, Box 56, Mongantown, WV 26570William SpearsShriver Wun Y 26569Mair McClainRt. 1, Box 56, Mongantown, WV 26570William SpearsRt. 1, Box 56, Mon	1 19 Shrver Kun Koad, Fairview, WV 26570	
Thomas SandersHC 67, Wadestown, WV 26589Richard BartholomewRt. 1, Box 63J, Core, WV 26589Richard BartholomewRt. 1, Box 63J, Core, WV 26589Robert MyersRt. 1, Box 55, Fairview, WV 26589Dorzel AnmonsRt. 1, Box 55, Wadestown, WV 26589Mary Jane WoodruffRt. 1, Box 67, Wadestown, WV 26589Mary Jane WoodruffRt. 1, Box 67, Wadestown, WV 26589Mary Jane WoodruffRt. 1, Box 67, Wadestown, WV 26589Mary Jane WoodruffRt. 1, Box 66, Wadestown, WV 26589Mark McClainStoret, Follansbee, WV 26589Mark McClainRt. 1, Box 67, Wadestown, WV 26589Mark McClainRt. 1, Box 67, Wadestown, WV 26589Mark McClainRt. 1, Box 66, Fainview, WV 26570Mark McClainRt. 1, Box 67, Wadestown, WV 26570Mark McClainRt. 1, Box 66, Fainview, WV 26570Mark McClainRt. 1, Box 66, Fainview, WV 2	339 Blue Goose Koad, Fairview, WV 26570	
Thomas SandersHC 67, Wadestown, WV 26589Richard BartholomewRt. 1, Box 63J, Core, WV 26589Richard BartholomewRt. 1, Box C5, Fairview, WV 26589Roy ChislerRt. 1, Box 55, Core, WV 26589Dorzel AnmonsRt. 1, Box 55, Wadestown, WV 26589Mary Jane WordenRt. 1, Box 55, Wadestown, WV 26589Mary Jane WoodruftRt. 1, Box 56, Wadestown, WV 26589Mary Jane WoodruftRt. 1, Box 67, Wadestown, WV 26589Mary Jane WoodruftRt. 1, Box 56, Wadestown, WV 26589Mary Jane WoodruftRt. 1, Box 67, Wadestown, WV 26589William SpearsWY 1863Mary Jane WoodruftRt. 1, Box 67, Wadestown, WV 26589William SpearsMY 16666Mark FrancisMV 26570William S Patricia Bunner85, Finivew, WV 26570William S Patricia BunnerP.O. Box 86, Fairview, WV 26570William S Patricia BunnerP.O. Box 86, Fairview, WV 26570William S Patricia BunnerP.O. Box 86, Fairview, WV 26570William S Patricia	259 Shriver Kun Koad, Fairview, WV 26570	
Thomas SandersHC 67, Wadestown, WV 26539Richard BartholomewRt. 1, Box 63J, Core, WV 26539Roy ChislerRt. 1, Box 65J, Core, WV 26539Donzel AmmonsRt. 1, Box 65, Wadestown, WV 26539Donzel AmmonsRt. 1, Box 65, Wadestown, WV 26589Donzel AmmonsRt. 1, Box 65, Wadestown, WV 26589Mary Jane WoodruftRt. 1, Box 56, Wadestown, WV 26589Mary Jane WoodruftRt. 1, Box 56, Wadestown, WV 26589Mary Jane WoodruftRt. 1, Box 57, Wadestown, WV 26589Mary Jane WoodruftRt. 1, Box 56, Wadestown, WV 26589Mary Jane WoodruftRt. 1, Box 57, Wadestown, WV 26589Mary Jane WoodruftRt. 1, Box 57, Wadestown, WV 26570Mary Jane WoodruftRt. 1, Box 57, Wadestown, WV 26570Mary Jane WoodruftRt. 1, Box 57, Wa	153 Blue Goose Road, Fairview, WV 26570	
Thomas SandersHC 67, Wadestown, WV 26589Richard BartholomewRt. 1, Box 63J, Core, WV 26589Roy ChislerRt. 1, Box 53J, Core, WV 26589Donzel AnmonsRt. 1, Box 53J, Core, WV 26589Donzel AnmonsRt. 1, Box 53J, Core, WV 26589Roy ChislerRt. 1, Box 55, Wu adestown, WV 26589Mary Jane WoodruftRt. 1, Box 56, Wadestown, WV 26589William SpearsRt. 1, Box 56, Wadestown, WV 26589William SpearsStore Kun Frankew, WV 26589Mary Jane WoodruftRt. 1, Box 56, Wadestown, WV 26589Mary Jane WoodruftRt. 1, Box 56, Wadestown, WV 26589Mary Jane WoodruftRt. 1, Box 56, Wadestown, WV 26570Mary Jane WoodruftRt. 1, Box 56, Wadestown, WV 26589Mary Jane WoodruftRt. 1, Box 56, Wadestown, WV 26570Mary Jane WoodruftRt. 1, Box 56	P.O. Box 86, Fairview, WV 26570	
Thomas SandersHC 67, Wadestown, WV 26589Richard BartholomewRt. 1, Box 63J, Core, WV 26589Roy ChislerRt. 1, Box 63J, Core, WV 26570Donzel AmmonsRt. 1, Box 65J, Core, WV 26589Donzel AmmonsRt. 1, Box 5-A, Wadestown, WV 26589Donzel AmmonsRt. 1, Box 5-A, Wadestown, WV 26589Donzel AmmonsRt. 1, Box 5-A, Wadestown, WV 26589Donzel AmmonsRt. 1, Box 6-A, Wadestown, WV 26589Donzel AmmonsRt. 1, Box 6-A, Wadestown, WV 26589Mary Jane WoodruftRt. 1, Box 6-A, Wadestown, WV 26589Mary Jane WoodruftRt. 1, Box 6-A, Wadestown, WV 26589Inge Koch etals2905 Fam Run Road, Fairview, WV 26589Mary Jane WoodruftRt. 1, Box 67, Wadestown, WV 26589Mary Jane WoodruftRt. 1, Box 67, Wadestown, WV 26589Inge Koch etals2905 Fam Run Road, Fairview, WV 26589Mary Jane WoodruftRt. 1, Box 67, Wadestown, WV 26589Mary Jane WoodruftRt. 1, Box 67, Wadestown, WV 26589Mary Jane WoodruftRt. 1, Box 66-A, Wadestown, WV 26589Inge Koch etals2905 Fam Run Run Road, Fairview, WV 26589Mary Jane WoodruftRt. 1, Box 66-A, Wadestown, WV 26589Mary Jane WoodruftRt. 1, Box 66-A, Wadestown, WV 26589Mary Jane WoodruftRt. 1, Box 67, Wadestown, WV 26589Mary Jane Woodruft<	1149 Jakes Run Road, Fairview, WV 26570	
Thomas SandersHC 67, Wadestown, WV 26589Richard BartholomewRt. 1, Box 631, Core, WV 26589Richard BartholomewRt. 1, Box 55, Fairview, WV 26589Donzel ArmnonsRoute 68, Pentress, WV 26589Donzel ArmnonsRt. 1, Box 56, Fairview, WV 26589Donzel ArmnonsRt. 1, Box 56, F, Wadestown, WV 26589Donzel ArmonsRt. 1, Box 56, F, Wadestown, WV 26589Route 68, Pentress, WV 26589Mary Jane WoodruftRt. 1, Box 56, F, Wadestown, WV 26589Mary Jane WoodruftRt. 1, Box 56, F, Wadestown, WV 26589Mary Jane WoodruftRt. 1, Box 56, F, Wadestown, WV 26589Mary Jane WoodruftRt. 1, Box 56, F, Wadestown, WV 26589Mary Jane WoodruftRt. 1, Box 56, F, Wadestown, WV 26589Mary Jane WoodruftRt. 1, Box 56, M. Wadestown, WV 26589Mary Jane WoodruftRt. 1, Box 56, M. Wadestown, WV 26589Mary Jane WoodruftRt. 1, Box 56, M. Wadestown, WV 26589Mary Jane WoodruftRt. 1, Box 56, M. Wadestown, WV 26589Mary Jane WoodruftRt. 1, Box 56, M. Wadestown, WV 26589Mary Jane WoodruftRt. 1, Box 56, M. Wadestown, WV 26589Mary Jane WoodruftRt. 1, Box 56, M. Wadestown, WV 26589Mary Jane WoodruftRt. 1, Box 57, Wadestown, WV 26589Mary Jane WoodruftRt. 1, Box 9, Wadestown, WV 26589Mary Jane W	6/ Smith Road, Morgantown, WV 26501	
Thomas SandersHC 67, Wadestown, WV 26589Richard BartholomewRt. 1, Box 631, Core, WV 26589Roy ChislerRt. 1, Box 651, Core, WV 26589Betty BairdRt. 1, Box 65, Fairview, WV 26589Donzel AmmonsRt. 1, Box 56, Wadestown, WV 26589Thomas WallsRt. 1, Box 56, Wadestown, WV 26589Mary Jane WoodruftRt. 1, Box 56, Wadestown, WV 26589Mary Jane WoodruftRt. 1, Box 56, Wadestown, WV 26589Inge Kooh etals2905 Farm Run Road, Fairview, WV 26589Inge Kooh etals2905 Farm Run Road, Fairview, WV 26589Mary Jane WoodruftRt. 1, Box 57, Wadestown, WV 26589Inge Kooh etals2905 Farm Run Road, Fairview, WV 26589Everett Barr1681 Daybook Rd., Fairview, WV 26589Mary Jane WoodruftRt. 1, Box 57, Wadestown, WV 26589Inge Kooh etals2905 Farm Run Road, Fairview, WV 26589Everett Barr1681 Daybook Rd., Fairview, WV 26589Mary Jane WoodruftRt. 1, Box 57, Wadestown, WV 26589Mary Jane WoodruftRt. 1, Box 57, Wadestown, WV 26589Ploert Roupe601 Main Street, Follanshee, WV 26570William SpeareRt. 1, Box 71, Wadestown, WV 26589William SpeareRt. 1, Box 71, Wadestown, WV 26589William SpeareRt. 1, Box 71, Wadestown, WV 26589Water RoupeRt. 1, Box 71, Wadestown, WV 26589	8 Shriver Kun, Fairview, WV 26570	
Thomas SandersHC 67, Wadestown, WV 26589Richard BartholomewRt. 1, Box C5, Fairview, WV 26589Roy ChislerRt. 1, Box C5, Fairview, WV 26589Donzel AmmonsRt. 1, Box C5, Fairview, WV 26589Donzel AmmonsRt. 1, Box C-6, Wadestown, WV 26589Donzel AmmonsRt. 1, Box C-6, Wadestown, WV 26589Donzel AmmonsRt. 1, Box C-6, Wadestown, WV 26589Roy ChislerRt. 1, Box C-6, Wadestown, WV 26589Thomas WallsRt. 1, Box C-6, Wadestown, WV 26589Robert MyersRt. 1, Box 6-A, Wadestown, WV 26589Inge Koon ToothmanRt. 1, Box 6-A, Wadestown, WV 26589Robert MyersRt. 1, Box 6-A, Wadestown, WV 26589Inge Koon etails2905 Fam Run Road, Fairview, WV 26589Inge Koon etails2905 Fam Run Road, Fairview, WV 26589Plent Roupe601 Main Street, Follansbee, WV 26589Walliliam Spears601 Main Street, Follansbee, WV 26589Williliam Spears601 Main Street, Follansbee, WV 26589William Spears601 Main Street, Follansbee, WV 26589Walfer Roupe601 Main Street, Follansbee, WV 26589Water Roupe601 Main Street, Follansbee, WV 26570Water Roupe601 Main Street, Follansbee, WV 26589Water Roupe601 Main Street, Follansbee, WV 26589Water Roupe601 Main Street, Follansbee, WV 26589	KL 1, BOX 9, Wadestown, WV 26589	
Thomas SandersHC 67, Wadestown, WV 26589Richard BartholomewRt. 1, Box C5, Fairview, WV 26589Roy ChislerRt. 1, Box C5, Fairview, WV 26589Donzel AmmonsRt. 1, Box C5, Fairview, WV 26589Donzel AmmonsRt. 1, Box C-6, Wadestown, WV 26589Thomas WallsRt. 1, Box 6-A, Wadestown, WV 26589Petty BairdRt. 1, Box 6-A, Wadestown, WV 26589Thomas WallsRt. 1, Box 6-A, Wadestown, WV 26589Posett MyersRt. 1, Box 6-A, Wadestown, WV 26589Thomas WallsRt. 1, Box 6-A, Wadestown, WV 26589Petty BairdRt. 1, Box 6-A, Wadestown, WV 26589Thomas WallsRt. 1, Box 6-A, Wadestown, WV 26589Petert MyersRt. 1, Box 6-A, Wadestown, WV 26589Thomas WallsRt. 1, Box 6-A, Wadestown, WV 26589Petert MyersRt. 1, Box 6-A, Wadestown, WV 26589Thomas WallsRt. 1, Box 6-A, Wadestown, WV 26589Petert MyersRt. 1, Box 6-A, Wadestown, WV 26589Thomas WallsRt. 1, Box 6-A, Wadestown, WV 26589Petert BarRt. 1, Box 6-A, Wadestown, WV 26570Petert BarRt. 1, Box 6-A, Wadestown,	Kt. 1, Box 11, Wadestown, WV 26589	
Thomas SandersHC 67, Wadestown, WV 26589Richard BartholomewRt. 1, Box C5, Fairview, WV 26589Roy ChislerRt. 1, Box C5, Fairview, WV 26589Donzel AmmonsRt. 1, Box C5, Fairview, WV 26589Donzel AmmonsRt. 1, Box C-6, Wadestown, WV 26589Thomas WallsRt. 1, Box 60-A, Wadestown, WV 26589Posett MyersRt. 1, Box 60-A, Wadestown, WV 26589Posett MyersRt. 1, Box 60-A, Wadestown, WV 26589Thomas WallsRt. 1, Box 6-A, Wadestown, WV 26589Posett MyersRt. 1, Box 6-A, Wadestown, WV 26589Posett BarnRt. 1, Box 6-A,	POT Main Street, Follansbee, WV 26037	
Thomas SandersHC 67, Wadestown, WV 26589Richard BartholomewRt. 1, Box C5, Fairview, WV 26589Roy ChislerRt. 1, Box C5, Fairview, WV 26589Donzel AmmonsRt. 1, Box C5, Fairview, WV 26589Donzel AmmonsRt. 1, Box C-6, Wadestown, WV 26589Thomas WallsRt. 1, Box 60-A, Wadestown, WV 26589Plaskell TennantRt. 1, Box 60-A, Wadestown, WV 26589Thomas WallsRt. 1, Box 60-A, Wadestown, WV 26589Plaskell TennantRt. 1, Box 60-A, Wadestown, WV 26589Plaskell TennantRt. 1, Box 60-A, Wadestown, WV 26589Plaskell TennantRt. 1, Box 67-A, Wadestown, WV 26589Plaskell TennantRt. 1, Box 67, Wadestown, WV 26589Plaskell TennantRt. 1, Box 67	1891 DayDrook Kd., Fairview, WV 26570	
Thomas SandersHC 67, Wadestown, WV 26589Richard BartholomewRt. 1, Box C5, Fairview, WV 26529Roy ChislerRt. 1, Box C5, Fairview, WV 26589Donzel AmmonsRt. 1, Box C5, Fairview, WV 26589Donzel AmmonsRt. 1, Box C-6, Wadestown, WV 26589Thomas WallsRt. 1, Box C-6, Wadestown, WV 26589Thomas WallsRt. 1, Box 60-A, Wadestown, WV 26589Thomas WallsRt. 1, Box 67-A, Wadestown, WV 26589Thomas WallsRt. 1, Box 67-A, Wadestown, WV 26589Wary Jane WoodruftRt. 1, Box 67-A, Wadestown, WV 26589Wary Jane WoodruftRt. 1, Box 67, Wadestown, WV 26589Mary Jane WoodruftRt. 1 Box 67, Wadestown, WV 26589	2905 Fam Run Koad, Alexanderia, WV 22301	
Thomas SandersHC 67, Wadestown, WV 26589Richard BartholomewRt. 1, Box C5, Fairview, WV 26589Roy ChislerRt. 1, Box C5, Fairview, WV 26589Donzel AmmonsRt. 1, Box C5, Fairview, WV 26589Donzel AmmonsRt. 1, Box C-6, Wadestown, WV 26589Denzel AmmonsRt. 1, Box C-6, Wadestown, WV 26589Donzel AmmonsRt. 1, Box C-6, Wadestown, WV 26589Denzel AmmonsRt. 1, Box C-6, Wadestown, WV 26589Denzel AmmonsRt. 1, Box 5-A, Wadestown, WV 26589Thomas WallsRt. 1, Box 6-A, Wadestown, WV 26589Thomas WallRt. 1, Box 6-	KI 1 BOX 67, Wadestown, WV 26589	
Thomas SandersHC 67, Wadestown, WV 26589Richard BartholomewRt. 1, Box 63J, Core, WV 26529Roy ChislerRt. 1, Box 55, Fairview, WV 26529Donzel AmmonsRt. 1, Box 55, Fairview, WV 26589Donzel AmmonsRt. 1, Box 55, Wadestown, WV 26589Donzel AmmonsRt. 1, Box 55, A, Wadestown, WV 26589Donzel AmmonsRt. 1, Box 56, A, Wadestown, WV 26589Thomas WallsRt. 1, Box 56, A, Wadestown, WV 26589	33 Honey Run Road, Fairview, WV 26570	
Thomas SandersHC 67, Wadestown, WV 26589Richard BartholomewRt. 1, Box 63J, Core, WV 26589Roy ChislerRt. 1, Box 55, Fairview, WV 26589Donzel AmmonsRt. 1, Box 55, Fairview, WV 26589Donzel AmmonsRt. 1, Box 55, Pentress, WV 26589Donzel AmmonsRt. 1, Box 55, Vadestown, WV 26589Donzel AmmonsRt. 1, Box 55, Vadestown, WV 26589Donzel AmmonsRt. 1, Box 55, Vadestown, WV 26589Donzel AmmonsRt. 1, Box 55, WV 26589Thomas WallsRt. 1, Box 55, WV 26589	KI. 1, BOX 6-A, Wadestown, WV 26589	
Thomas Sanders     HC 67, Wadestown, WV 26589       Richard Bartholomew     Rt. 1, Box 63J, Core, WV 26589       Betty Baird     Rt. 1, Box 55, Fairview, WV 26589       Donzel Ammons     Rt. 1, Box 55, Fairview, WV 26589       Betty Baird     Rt. 1, Box 55, Fairview, WV 26589       Thomas Walls     Rt. 1, Box 56, Wadestown, WV 26589	KLT, BOX 58-A, Wadestown, WV 26589	
Thomas Sanders     HC 67, Wadestown, WV 26589       Richard Bartholomew     Rt. 1, Box 63J, Core, WV 26589       Betty Baird     Rt. 1, Box 55, Fairview, WV 26589       Donzel Ammons     Rt. 1, Box 55, Fairview, WV 26589       Donzel Ammons     Rt. 1, Box 55, Fairview, WV 26589       Donzel Ammons     Rt. 1, Box 55, Fairview, WV 26589       Opaired     Rt. 1, Box 55, Wadestown, WV 26589	KI I BOX 60-A, Wadestown, WV 26589	
Thomas Sanders     HC 67, Wadestown, WV 26589       Richard Bartholomew     Rt. 1, Box 63J, Core, WV 26529       Botty Baird     Rt. 1, Box 55, Fairview, WV 26529	KI'L' BOX C-P' MSDGSIOMU' MA SC280	
Thomas Sanders         HC 67, Wadestown, WV 26589           Richard Bartholomew         Rt. 1, Box 63J, Core, WV 26529           Roy Chisler         Rt. 1, Box 65J, Core, WV 26529           Donzel Armons         Rt. 1, Box 65, Fairview, WV 26529	KI. I. BOX 5-A, Wadestown, WV 26589	
Thomas Sanders         Rt. 1, Box 651, Core, WV 26570           Roy Chisler         Rt. 1, Box 631, Core, WV 26589		
Thomas Sanders     Rt. 1, Box 63J, Core, WV 26589       Richard Bartholomew     Rt. 1, Box 63J, Core, WV 26589	DIA US	
Thomas Sanders Sanders Sanders Sanders Sanders V 26589	DI 1 DOX 021' COLG' MA 50250	Rov Chisler
	6899Z AM 'UMOISODBAA' / A OU	
liewon The State of the State o	68992 AM 'UNOSEPRAM 'T XOR 'A OH	
		Athur Cowell

(surface owners) ATTACHMENT "A"



Eastern Associated Coal Corp Federal No. 2 Mine Permit Renewal U-19-83 Renewal Advertisement

(

1

)

. ......

, ! . ..

# Filed 02/27/13 Entered 02/27/13 14:38:49 Exhibit Pg 60 of 69

Correction # | Date: 11-16-07

Eastern Associated Coal Corp Federal No. 2 Mine Permit Renewal U-19-83 Renewal Advertisement

### ATTACHMENT "A" (surface owners)

Tracy Chisler	c/o Roddy Chisler, 347 Conner School Road,
	Fairview, WV 26570
Nickolas Zara	727 Upper Days Run Road, Fairview, WV 26570
Gerry Mayfield	35 Mackey Lane, Morgantown, WV 26508
Joseph Shumioff	256 Conner School Road, Fairview, WV 26570
Fred Mason	132 Blue Goose Road, Fairview, WV 26570
John Paul Fox etal	6536 Mason Dixon Highway, Blacksville, WV
	26531
Allen Moore	Box 219 Barrackville, WV 26559.
Jacob Moore	Route 2, Box 276-AA, Fairview, WV 26570
Barbara Shriver	70 Wise Run Road, Wadestown, WV 26590
Jackie Wilson	93 Russell Run Road, Wadestown, WV 26589
L. Douglas Tennant	279 Thomas Run Road, Blacksville, WV 26521
Franklin Chisler	1651 Days Run Road, Fairview, WV 26570
Ronald Ammons	Route 1, Box 66-A, Wadestown, WV 26589
Nova Sheets	Route 1, Box 58, Wadestown, WV 26589
Patty Ann Kassay	1991 Daybrook Road, Fairview, WV 26570
<u></u>	
······································	
	······································
······································	
	· · · · · · · · · · · · · · · · · · ·
······································	
······································	
**	
· · · · · · · · · · · · · · · · · · ·	
· · · · · · · · · · · · · · · · · · ·	
· · · · · · · · · · · · · · · · · · ·	
······································	
· · · · · · · · · · · · · · · · · · ·	

Eastern Associated Coal Corp Federal No. 2 Mine Permit Renewal U-19-83 Renemi Advertisement

### "A" TTACHMENT "A" (surface owners)

			75 01 00					
			800 13, 45,,	30° 39' 13"	<u>Z</u> ∀	80° 20' 00"	33. 45. 18.	Z
			80° 19' 19"	280 381 141	YA	80° 20' 07"	380 44.48.	<u> </u>
		i	80. 50. 15.	38. 38. 34	XA	#LE .LL .08	380 41. 52.	X
			80. 19. 31.	36. 36, 38,	WA	80° 16' 00"	330 44. 28h	M
		·	800 14, 45.	330 40. 13.	VA		380 44.35	<u> </u>
· · · · · · · · · · · · · · · · · · ·			80° 20' 16"	380 70, 36	UA		38. 45, 00.	<u> </u>
			80. 19, 58,	380 381 481	TA	80° 20' 30"	19.17.68	1
- <u></u>	·		10° 19' 44"	33° 33' 56	S∀	400 .61 a08	39. 41. 42	<u> </u>
17 01 00			80° 18' 30''	330 331 4811	. AA	800 18, 23.	«29.14 .6E	<u></u> 
80. 13, 51.	38. 40, 30.	DAA	80° 18' 52"		DA			<u> </u>
80. 14. 15.	38, 42,,	d∀∀	80a 13, 30a	380 40, 084	ЧA	80° 18' 12"	330 45, 08.	·
"24 EF °08	38, 38, 24,	OAA	80° 19' 13"	38. 40. 55.	0¥	80° 19' 37"	380 45 . 55%	d
80. 13, 12.	38° 38° 44"	NAA	80° 20' 24"	300 40.11.	NA	80, 19, 25,	380 45, 50"	<u> </u>
80. 15, 33.	38. 40. 50.	MAA	80° 20° 12"	330 40, 28	MA	80. 19, 19.	380 331 301	N
800 14, 051	36. 36. 06.		80º 40, 52º	"LE .07 .6E	 	.80. 20. 08.		<u> </u>
161 171 008	36. 36. 25.	AAK	80° 18' 22"	20° 40' 09"	<b>V</b> K	80. 14. 51.	33. 45. 10.	<u> </u>
171.91.08	38. 40, 09.1	LAA	"72 14, 57"	380 40, 30,,	LA	80° 111 00»	380 41, 05.	К
800 13, 22.	38. 38. 38.	IAA	«SL .6L .08	33. 48. 28.	IA	«26 +2+ 008	330 \$0, 42.	<u> </u>
80° 15' 02"	36. 36, 35,	HAA	800 501 1411	38. 40, 20.	HA	80° 18' 00"	380 44, 43.	
80° 13' 58"	38. 38. 43.	DAA	80. 50. 13.	330 10, 22.	94		33- 41. 00.	<u> </u>
80° 13' 02"	38° 39' 58"	<b>AAA</b>	80. 18, 12.	300 101 101		80. 18. 10	300 381 1011	ອ
800 13, 42,	38. 40. 02.	AAE	80° 19' 49"	330 411 021	AF	80. 12, 30.	38, 23, 23,	<u> </u>
800 14, 50u	38, 38, 33,	<u>d</u> AA	1.97 .81 .08	300 411 021	<u>AE</u>	80° 16' 23"	380 381 4311	<b></b>
800 14: 20n	38. 38. 38.	2AAC	80. 50. 15.		QA	800 19, 11,	330 331 24 11	D
107 161 008	33. 33. 03.	844	80° 19' 19"	330 41, 19.	 ⊃∀	80° 16' 00"	380 40, 18,	2
80° 13' 02"	380 381 281			38. 41. 55.	84	80.42.20.	38.00. 02.	8
LONGITUDI	<b>EATITUDE</b>	LOCATION		38. 40, 30,	AA	80°16' 35"	380 40, 30.	V
				<b>30UTITA</b>	LOCATION	TONGITUDE	ZOUTITAJ	LOCATION

Case 12-51502 Doc 2994-1

## Filed 02/27/13 Entered 02/27/13 14:38:49 Exhibit Pg 61 of 69

## Exhibit B

Said Strata Mine Services, LLC, Invoices, denoting Purchase Order No. 611673-0755, dated March 13, 2012, and related Invoice Nos. SI13769, SI13770, SI13771, SI13830, SI13831 and SI14077 denoting the materials and labor provided, the date of the provision of such materials and labor, the contract price, payments thereon and amounts owed, affixed hereto. Case 12-51502 Doc 2994-1 Filed 02/27/13 Entered 02/27/13 14:38:49 Exhibit Pg 63 of 69

4 =0						•						
						•						
		082 (90	(2(		240-3820	(305)					0N388	FRON:
L	HARRIN				TELEPHO		<u> </u>			NAN		
		AU	1.28 03721	1 TOATNO	J SNIZAH	O THE PURC	I SNOIL	5300	ISECT	a sa:	374	
00.00	, 9,65		1 AVR	MULTER **	use puis	NTHE TERM BUD WILL 8 8 ND WILL 8	* TROSTO			n azal Viqtji	HINN 39 H ON 4 H ON 4	SIHT 1
<u> </u>	INUOHA		REPAID	OPY OF P NUMBER W	РТ АИД С	PING RECEI	ATHS 30	9NI		וורר מ	IT 1HS	0816
	1	JO I	39A9						TOVUT	1718.	04161	UNBS
				•								
						•						
ļ	•											
						• •						
						۰.						
				٠								
												-
				R R K	<b>SER</b>	зганояра :	END OF	XXX				
						02\56\5015 [5'	ר' כי לחז	TY JW		•		
						1 NOITAJAN	LSNI (ISN 17 for L	PLAX				
			. <b>.</b>	K DL	IJSM QJA3	AITEDERIAE		×				
			83.	A NOIT	ALTICA	[437-/1 86	)s# Jaso S# Jaso	0.454				
00°T			¥2	NOITOUR	TENOD TE	ADERIALS TO	เรมก จาก	DEKS				
		·				Z98	S8≢ 301	SERV			A3	I NI
PRICE	TINU				NOILdi	DESCE			HTTTY HTTTY		TINU	NO' I INI I
					<u> </u>							
	RUCK	L NEIJA	AUS : GONT	TRANS HE				670	1.166	- 017-	t iXAR	
•••	•••••	AIV	41HS		İ			360	r-100	-926-	1 .763	
OL DIG	AAHO T	NE GIVA	ees: 68E	FRT CHAR FOB:		54641	¥ <b>A</b>			SON	<b>лн</b> этя	
		SYACE S	ET IN 30	ห			<b>211</b>	SECI	SEKA	282 ) NTH 1	TAAT2 (08 09	
		ATE ATE	NADICE D	I		• .						
		anu1330	<u>11</u> 1 YJJAUTU		L	41.0.0				SSEA	1 <b>0</b> 4 90	anan
			n mit ab TO			(502) (304)	53	89-9	9129	2-522	214) \$	) : ENC
	0-219		0144 Eine 6 10145			BVIEW	8		ÓH.	s	2899	1001 · X08 · 0
					<b>BSOOMER</b>	ERAL ASSOC	034		, JADD Koitas	08P01	1 <b>1700</b> 1 1801	10181
INABER	เชิริตส	A 32847	alla b	71								

#### Filed 02/27/13 Entered 02/27/13 14:38:49 Exhibit Pg 64 of 69



RATA WORLDWIDE Strata Mine Services, LLC. a subsidiary of Strata Worldwide, LLC 8995 Roswell Road Sandy Springs, GA 30350

740.695.6880

#### Bill

Remit WicesIACH:

Checks:

To: Eastern Associated Coal, LLC (Federal) Patriot Coal Federal #2 Mine PO BOx 66823 St Louis, MO 63166-6823

### INVOICE

Invoice Number: SI13769

Invoice Date: 06/29/12

Page: 1

Ship

To: Eastern Associated Coal, LLC Federal #2 Warehouse 1044 Miracle Run Road Fairview, WV 26570-0144

Del. Ticket # Ship Via Ship Date 03/16/12 Due Date 07/29/12 Terms Net 30 Days	Customer IDPATRIOT COAL-FEDERALP.O. Number611673-0755P.O. Date03/16/12Our Order No.S03527SalesPersonDan ConawayJob #J3392
---	---

tem/Description	Quantity	Unit Price	Total Price
PANELS- 4X20 4'x20' Panels	1,600	11.60	18,560.00
• •			

ACH: Strata Mine Services: LLC CARDON ADDONES ADDONES Tax 000 ACH: US Bank Append Exempt from Sales Tax 18,560.00 P.O. Box and 10 Chicago, IL-60580-9010 Total Sales Tax 000 Wire Info: SWIET #, BRBTUS33XXX, Roding # 091000022 Actar 304790502578 Total Jn.USD: 18,560.00

Mail to: 8995 Roswell Rd, Sandy Springs, GA 30350

#### Filed 02/27/13 Entered 02/27/13 14:38:49 Exhibit Pg 65 of 69



Bill

Strata Mine Services, LLC. a subsidiary of Strata Worldwide, LLC 8995 Roswell Road Sandy Springs, GA 30350

740.695.6880

To: Eastern Associated Coal, LLC (Federal)

Patriot Coal Federal #2 Mine

St Louis, MO 63166-6823

PO BOx 66823

INVOICE

Invoice Number: SI13770

Invoice Date: 06/29/12

Page: 1

Ship

To: Eastern Associated Coal, LLC Federal #2 Warehouse 1044 Miracle Run Road Fairview, WV 26570-0144

Item/Description	οπ	Quanti	ity Unit Price	Total Prico
Del. Ticket # Ship Via Ship Date Due Date Terms	03/16/12 07/29/12 Net 30 Days	Customer ID P.O. Number P.O. Date Our Order No. SalesPerson Job #	PATRIOT COAL-FED 611673-0755 03/16/12 SO3527 Dan Conaway J3392	DERAL

nene Beschiption	Quantity	Unit Price	Total Price	1
LBR-UG SUPER Underground Supervisor	24.5	41.6702	1,020.92	
LBR-UG-HOUR Underground Haurs	84.5	35.88	3,031.86	
LBR-UG-HOUR Underground Hours OT	31.5	53.82	1,695.33	
LBR-MOTEL Motel/Per Diem	11	105.00	1,155.00	

Remit Strata Mine Services, LLC++ Wites/ACH: U.S. Bank P.O. Box 809010 Chicago, IL 60680-9910 Wire Info. SWIFT # BRBTUS33XXX: Routing # 091000822 Acc# 104790508576 1 Total mUSD. Mail to: 8995 Roswell Rd, Sandy Springs, GA 38350 Checks:

Amount Subject to Sales Tax Amount Exempt from Sales Tax Subtotal

......

03 1 903.11 6,903.14

Total Sales Tax:

#### Filed 02/27/13 Entered 02/27/13 14:38:49 Exhibit Pg 66 of 69



Strata Mine Services, LLC. a subsidiary of Strata Worldwide, LLC 8995 Roswell Road Sandy Springs, GA 30350

740.695.6880

剧祖

Checks

To: Eastern Associated Coal, LLC (Federal) Patriot Coal Federal #2 Mine PO BOx 66823 St Louis, MO 63166-6823

### INVOICE

Invoice Number: SI13771

Invoice Date: 06/29/12

Page: 1

Ship

To: Eastern Associated Coal, LLC Federal #2 Warehouse 1044 Miracle Run Road Fairview, WV 26570-0144

Due Date	03/16/12 07/29/12 Net 30 Days	P.O. Number P.O. Date Our Order No.	PATRIOT COAL-FEDERAL 611673-0755 03/16/12 SO3527 Dan Conaway J3392
----------	-------------------------------------	---	---

tem/Description	Quantity	Unit Price	Total Price
FREIGHT FREIGHT	2	900.00	1,800.00

Mail to: 8995 Roswell Rd, Sandy Springs GA 30350

Remit Strate Mine Services (LC Amount Subject to Salea Tax 0.9 Wines/ACH US Bank Amount Exempt from Sales Tax: 1.509.0 PC: Box 809010 Chicago: US0888 9010 Chicago: US0888 9010 Wine (mo: SWIFT # BRETUSS3XXX: Routing # 091000022 Acc# 104790508576 Total in USD: 1.50900

### Filed 02/27/13 Entered 02/27/13 14:38:49 Exhibit Pg 67 of 69



Bill

Remit

Checks:

Winos/ACH: U.S. Bank

Strata Mine Services, H.C.

P.C. Box 809310 Chicago (L60580-9010 Wire luto SM/FT# BRBTUS93XXX Routing # 091000022 Acc# 104790508576

Mall to: 8995 Regwell Rd, Sandy Springs, CA 30350

Strata Mine Services, LLC. a subsidiary of Strata Worldwide, LLC 8995 Roswell Road Sandy Springs, GA 30350

## INVOICE

Invoice Number: SI13830

Invoice Date: 06/29/12

Page: 1

Ship

To: Eastern Associated Coal, LLC Federal #2 Warehouse 1044 Miracle Run Road Fairview, WV 26570-0144

Amount Subject to Sales Tax

Amount Exempt from Sales, Tex Suboth Total Sales, Tax: # 104790508676 Total in USD:

32:03 0.00 2.632.03

Dei. Ticket # Ship Via Ship Date Due Date Terms	03/16/12 07/29/12 Net 30 Days	P.O. Number P.O. Date Our Order No.	PATRIOT COAL-FEDERAL 611673-0755 03/16/12 SO3527 Dan Conaway J3392	
---	-------------------------------------	---	---	--

tem/Description	Quantity	Unit Price	Total Price
BR-UG SUPER Underground Supervisor	40	41.67	1,665.80
BR-UG SUPER Underground Supervisor OT	5.5	62.51091	343.81
BR-UG-HOUR Underground Hours	179,5	35.88	6,440,46
BR-UG-HOUR Underground Hours OT	30	53.82	1,614.60
BR-MOTEL Motel/Per Diem	12	105.00	1,260.00
PUMP - GUNITE GUNITE PUMP	4	200.00	800.00
UR-SUP BILLABLE PRODUCTIONS SUPPLIES	1	506.36	506.36

740.695.6880

To: Eastern Associated Coal, LLC (Federal)

Patriot Coal Federal #2 Mine

St Louis, MO 63166-6823

PO BOx 66823

#### Filed 02/27/13 Entered 02/27/13 14:38:49 Exhibit Pg 68 of 69



Strata Mine Services, LLC. a subsidiary of Strata Worldwide, LLC 8995 Roswell Road Sandy Springs, GA 30350

## 740.695.6880

Bill

Wires/ACH.

Checks:

To: Eastern Associated Coal, LLC (Federal) Patriot Coal Federal #2 Mine PO BOx 66823 St Louis, MO 63166-6823

## INVOICE

Invoice Number: SI13831

ţ. ł

ł

....

0.00

900.00

909.00 0.00 900.00

Invoice Date: 06/29/12


Page: 1

Ship

To: Eastern Associated Coal, LLC Federal #2 Warehouse 1044 Miracle Run Road Fairview, WV 26570-0144

Del. Ticket # Ship Via Ship Date Due Date Terms	03/16/12 07/29/12 Net 30 Days	P.O. Number P.O. Date Our Order No.	PATRIOT COAL-FEDERAL 611673-0755 03/16/12 SO3527 Dan Conaway J3392
---	-------------------------------------	---	---

item/Description	Quantity	Unit Price	Total Price
FREIGHT FREIGHT	. 1	900,00	900.00



Subotal P.C. BOK 809010 Chicago, II: 50689 9010 Wile Info Sublet # BRETUS33XXX: Routing # 091006022 Acc# 104780506576 Total in USD:

Mail to: 8995 Roswell/Rd, Sandy Springs; GA 30350

#### Filed 02/27/13 Entered 02/27/13 14:38:49 Exhibit Pg 69 of 69



Strata Mine Services, LLC. a subsidiary of Strata Worldwide, LLC 8995 Roswell Road Sandy Springs, GA 30350

740.695.6880

Bill

Remit

Checks:

Remit Strata Mine Services, LLC. Wires/ACH: -U-S Bank

P.O. Box 809010-

Chicago, IL 60680-9010

Mall to: 8995 Roswell Rd, Sandy Springs; GA 30350

To: Eastern Associated Coal, LLC (Federal) Patriot Coal Federal #2 Mine PO BOx 66823 St Louis, MO 63166-6823

INVOICE

Invoice Number: SI14077

Invoice Date: 07/31/12

Page: 1

Ship

To: Eastern Associated Coal, LLC Federal #2 Warehouse 1044 Miracle Run Road Fairview, WV 26570-0144

Del. Ticket # Ship Via Ship Date Due Date Terms	03/16/12 08/30/12 Net 30 Days	P.O. Number P.O. Date Our Order No.	PATRIOT COAL-FEDERAL 611673-0755 03/16/12 803527 Dan Conaway J3392	
---	-------------------------------------	---	---	--

tem/Description	1		Quantity	Unit Price	Total Price
FREIGHT FREIGHT			<b>4</b> .	700.00	700,00
		•			

Amount Subject to Sales Tax: 0.00 Amount Exempt from Sales Tax: 700,00 Subtotal:

700.06 Total Sales Tax: 0.00 Wire Info: SWIFT # BRBTUS33XXX Routing # 091000022 Acc# 104790608576 Total In USD: 700.00